

Americans with Disability Act (ADA) Transition Plan for Public Rights-of-Way Update

City of New Orleans

Department of Public Works February 17, 2022

Meeting Agenda

- I. Purpose of Meeting & Project Timeline
- II. Purpose of the ADA Transition Plan for Public Rights-of-Way
- III. 2022 DPW Transition Plan Update
- IV. New Orleans Pedestrian Infrastructure Interactive Map
- V. Next Steps
- VI. Q&A Session

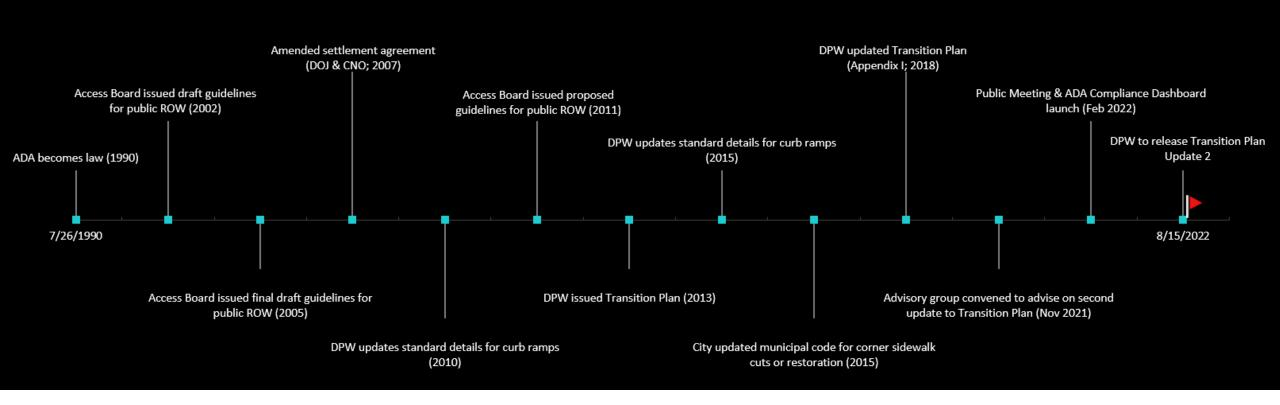


Purpose of this meeting

- Share information about DPW efforts to update the ADA Transition Plan for Public Rights-of-Way
- Demonstrate features of the Pedestrian Infrastructure Interactive Map developed by DPW
- Request feedback on the Interactive Map and information access
- Provide timeline for Transition Plan Update next steps



Background



Timeline of Major Milestones



Purpose of the ADA Transition Plan



DPW ADA Transition Plan

Required elements of an acceptable Transition Plan

- Identifies accessibility barriers in pedestrian facilities in Citycontrolled public rights-of-way
- Describes how DPW will make facilities accessible this includes policy, procedure, and schedule updates
- Identifies the official responsible for implementation of the plan
- Establishes a grievance process for accommodation requests

ADA Transition Plan for Public Rights-of-Way

2013

- Plan identified DPW policies to become consistent with federal accessibility guidance
- Introduced a priority system for ADA upgrades based on land uses and was informed by advisory committee
- DPW ADA Advisory
 Committee met regularly from Aug 2010 to Oct 2011



Major Progress since 2013 Transition Plan

DPW Policy & Procedures



Accessible pedestrian signal on Bullard Avenue


- Ord. No. 26646, § 1 City code requires installation of ADA-compliant ramps for all sidewalk and restoration work at corners as per DPW standards, 2015
- DPW (ADA1-4) standards posted for compliant ADA ramps, detectable warning strips & intersection layout for street construction, 2015
- Accessible Pedestrian Signals (APS)
 Standard Operating Procedure requires APS features on new or altered traffic signals with pedestrian indicators, in progress



Major Progress since 2013 Transition Plan

Infrastructure upgrades

- Citywide curb ramp & sidewalk improvements
- Accessible parking zones added
- Transit accessibility upgrades
 - Streetcar stops along uptown route
 - Citywide bus stop improvements



Designated accessible parking in the French Quarter



DPW Transition Plan Update



ADA Transition Plan Update

DPW ADA focus group, November 2021


Initial input into the Transition Plan Update process included:

- Clarifying how to make accessibility requests on the DPW website (eg. parking accommodations)
- Reporting DPW progress on compliance
- Improving DPW grievance procedure for ADA accommodation requests

DPW Self Evaluation

Current efforts underway

- Reviewing current policies / procedures in comparison to 2013 Plan recommendations
- Improving 311 accommodation request process
- Aligning DPW & CNO grievance procedures
- Sharing accessibility improvements on a regular basis



Improving information access

Public information on accessible rights-of-way

Currently

- Nola.gov ADA webpage has compliance info and resources
- DPW webpage has 'ADA Transition Plan' which includes:
 - ADA Transition Plan information and full text
 - Link to application for accessible parking requests

Proposed Improvements

- Include direct link to DPW accessibility info on nola.gov main page
- 'ADA Transition Plan' subsection of DPW webpage to be updated with:
 - Link to New Orleans Pedestrian Infrastructure Interactive Map
 - Descriptions & details on how to make various accessibility requests
 - Link to Resolution Appeal Form and grievance procedure description
- Include accessibility updates via City newsletters, news releases, and social media channels



New Orleans Pedestrian Infrastructure Interactive Map

https://www.nola.gov/dpw/



Next Steps

Prioritizing Compliance

- Expanding management efforts to track ADA compliance features
- Incorporating post- 2013 land use changes into priority map
- Continuing self-evaluation of DPW policies and procedures
- Updating DPW website and communications with current accessibility information including regular map updates
- Issuing Draft Transition Plan Update for public comment Summer 2022

Q & A Session

Opportunities for improvement

- What are we missing?
- What are ways to make the Interactive Map more accessible to more users?
- What are preferred methods for reporting information not shown correctly on the map? (I.e. email, text, etc.)



Thank you!

For More Information Contact:

Virginia Brisley
Project Manager
Virginia.Brisley@nola.gov
David Lee Simmons
Mobility and Safety Outreach Manager
David.Simmons@nola.gov

City of New OrleansDepartment of Public Works