

CITY OF NEW ORLEANS CITY PLANNING COMISSION

1340 Poydras Street, 9th Floor New Orleans, Louisiana 70112 (504) 658-7033

ROUTING FORM

FOR DISPOSITION/ACQUISITION OF IMMOVABLE PUBLIC PROPERTY

The applicant shall submit this form to the Division of Real Estate and Records and have it filled out by the Division of Real Estate and Records, Room 5W06, Fifth Floor, City Hall, between 9:00 a.m. and 3:30 p.m., Monday through Friday.

The acquisition or disposition of City-owned property requires a resolution of approval by the City Planning Commission in accordance with City Charter Sections 6-302(3) and 6-306. Please transmit a copy of completed application to the City Planning Commission.

Please see "Policy for 'Purchase of Land for City-Owned Immovable Public Property' June 8, 1999."

Applicants: Do not write in the space below.

OWNER (S)	uisiana State Building	Authority		
PROPERTY LOC	CATION: Lots (s)	A (340), B, C (333)	Sqı	uare (s) <u>340, 333</u>
Bounding Streets	Gravier Street, Perdi	ido Street, LaSalle Stree	et, Loyola Avenue)
Property Address		300 S. Liberty Street, 30Mun		e First
COB	Folio497	Acq	uisition Date	2/14/1955 (See attached deed.)

Are there any easements, restrictions, etc. on the property? What is the history of the original of acquisition? <u>None</u>.

If the property under consideration is to be acquired by the City, what is the purpose of the acquisition? _____ To restore City's ownership of entire Duncan Plaza Parcel.

If the property under consideration is to be disposed of by the City, what are the intentions for its redevelopment?

Verified by: _____ Date: _____

To be filled out by the staff of the City Planning Commission or Safety & Permits.

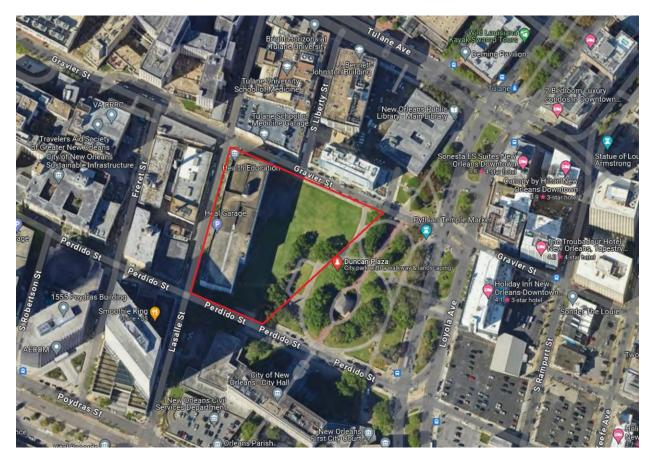
Current Zoning	ZBM
Conversion Use	
Currently Use	
Proposed Use	

Attachment - Routing Form for Acquisition of Immovable Public Property – 300 LaSalle St., 300 S. Liberty St., 301 Loyola Ave.

General Property Description: Consideration of the acquisition by the City of New Orleans of any Right of Ownership the State of Louisiana may have or claim to have in the following property in the First Municipal District of the City of New Orleans, Parish of Orleans, State of Louisiana: a certain portion of ground designated as C in Square 333 bounded by Loyola Avenue and S. Liberty, Gravier, and Perdido Streets; a certain portion of street area in S. Liberty Street designated as B bounded by Square 340, Gravier Street, Square 333, and Perdido Street; and a certain portion of the ground, together with all buildings and improvements thereon, designated as A in Square 340 bounded by Loyola Avenue and S. Liberty, Gravier, and Perdido Street.

Note: All property descriptions are subject to revision upon finalization of surveys.

General outline of the property to be acquired shown in red below.



ADJOINING PROPERTY OWNERS: List owners and addresses of all properties on both sides of the street on which the petitioned property is located, between two intersecting streets. If the petitioned property is on a corner lot, also list owners and addresses of the corner properties on the adjoining streets.

Note: Names and addresses of the adjoining properties can be researched at the Assessor's Office in the 4th floor of City Hall.

LOT____SQUARE_332, 305, 341 (1300 Poydras Street) Owner's Name_City of New Orleans Mailing Address_1300 Perdido Street, New Orleans LA 70112

 LOT_____SQUARE_365
 (1515 Poydras Street)

 Owner's Name_East Skelly LLC c/p Faison Enterprises Inc.

 Mailing Address_1515 Poydras Street, Suite 1970, New Orleans, LA 70112

 LOT_____SQUARE_366
 (1523 Perdido Street)

 Owner's Name_____Board of Adm of Charity Hosp

Mailing Address 1532 Tulane Ave, New Orleans, LA 70112

LOT_____SQUARE___366 (435 LaSalle St) Owner's Name Board of Adm of Charity Hosp

Mailing Address 1532 Tulane Ave, New Orleans, LA 70112

LOT SOUARE ^{367 (1532 Tulane Ave)}

Owner's Name______Board of Adm of Charity Hosp________ Mailing Address______1532 Tulane Ave, New Orleans, LA 70112_______

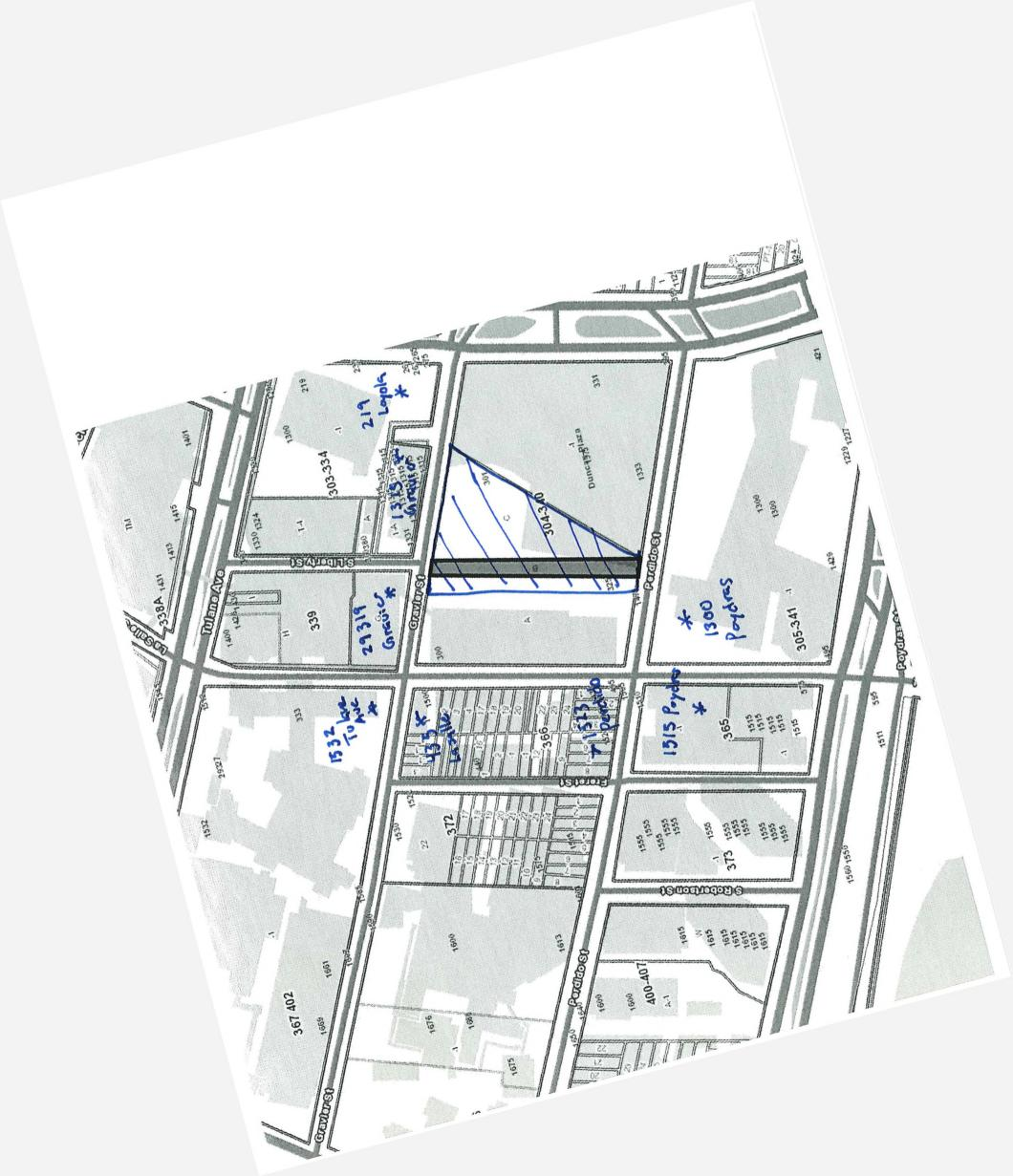
LOT_____SQUARE_339 (29319 Gravier Street) Owner's Name___Administrators of the Tulane Educ. Fund Mailing Address__Attn: Director of Real Estate, 800 East Commerce Road, Ste 201, Harahan, LA 70123

 LOT_____SQUARE_334
 (1315 Gravier St)

 Owner's Name____1315 Gravier Owner LLC

 Mailing Address____2740 St. Louis Street, Suite B, New Orleans, LA 70119

LOT_____SQUARE_334 (219 Loyola Ave)
Owner's Name___City of New Orleans
Mailing Address___1300 Perdido Street, New Orleans, LA 70112



Summary

Tax Bill Number	104103001	
Municipal District	1	
Location Address	1229 POYDRAS ST	
Property Class	E - EXEMPT - COMMERCIAL	
Special Tax District	1-DDD	
	Show Special Tax District Map	
Subdivision Name		
Zoning District	Show Viewer (41032325)	
Land Area (sq ft)	1	
Building Area (sq ft)	0	
Revised Bidg Area (sq ft)	0	
Square	332	
Book	14	
Lot/Folio	/007	
Line	001	
Legal Description	1. SQ 332 LOT X OR 1 LOT 2 POYD 2. RAS AND LIBERTY 51 2X100 3 O 3. VER 111 1 LOTS 3THRU 6 POYD 4. RAS 113 24X480 15 LOT 7 POYD 5. RAS 19 11X120 4 6. LOT 8 POYDRAS 19 11X120 4 7. LOT 9 PT LOT 10 POYDRAS AND 8. LOYOLA 51 16X139 2 PT LOT 10 9. LOT 22 PERDIDO AND LOYOLA 10. 313 10X838 18 LOT 23 PT 27 11. PERDIDO AND LIBERTY 124X554 12. 28 LOT 24 OR PT 27 LIBERTY 13. 14 10X25 4 LOT O 13 OR 28 14. LIBERTY 26X101 8 15. LOT 29 LIBERTY 26X127 1 LOT 16. 30 LIBERTY 26X127 1 LOT 31	
Assessment Area	17. LIBERTY 26X127 1 LOTS 32 18. THRU 34 LIBERTY 104X508 4 19. LOT 35 LIBERTY 26X127 1 20. EXEMPT CBD COM 13	
	Show Assessment Area Map	
Parcel Map	Show Parcel Map	



Owners

<u>CITY OF NEW ORLEANS</u> 1300 PERDIDO ST NEW ORLEANS LA 70112

Quick Links

Estimate Taxes

axes Tax Information

Valuation

	2024 Uncertified	2023 Certified	2022 Certified
Land Value	\$2,088,600	\$2,088,600	\$2,088,600
+ Building Value	\$0	\$0	\$0
= Total Value	\$2,088,600	\$2,088,600	\$2,088,600
Assessed Land Value	\$208,860	\$208,860	\$208,860
+ Assessed Building Value	\$0	\$0	\$0
= Total Assessed Value	\$208,860	\$208,860	\$208,860
- Homestead Exemption Value	\$0	\$0	\$0
= Taxable Assessment	\$0	\$0	\$0
Special Assessment Treatment			
Age Freeze			
Disability Freeze			
Assessment Change			
Tax Contract	na nanazaran manazaran kanan manazaran manazaran ili manya 18 Manana kani Manana ang Kananana kana kana kana ka	1997 - 1997 - 1997 - 1997 - 1997 - 1997 - 1997 - 1997 - 1997 - 1997 - 1997 - 1997 - 1997 - 1997 - 1997 - 1997 -	

Summary

Tax Bill Number	104103403		
Municipal District	1		
Location Address	1515 POYDRAS ST		
Property Class	C - COMMERCIAL		
Special Tax District	1-DDD		
	Show Special Tax District Map		
Subdivision Name			
Zoning District	Show Viewer (41030870)		
Land Area (sq ft)	77766		
Building Area (sq ft)	1062870		
Revised Bldg Area (sq ft)	0		
Square	365		
Book	14		
Lot/Folio	/015		
Line	001		
Line 001 Legal Description 1. SQ 365 ENTIRE SQ 393X1 2. SQUARE 1 LA SALLE 193 1 3. ERET 275 10 PERDIDO 19 4. M/A CHANGE 3/3/05 5. SEE E REC 6. 27 STORY CLASS A OFFIC 7. W/ 529,474 NET RENTABL 8. FT,BUILT IN 1983; 8% DEC 9. FROM KATRINA			
Assessment Area	CBD COM 13 Show Assessment Area Map		
Parcel Map	Show Parcel Map		



Owners

EAST SKELLY LLC C/O FAISON ENTERPRISES INC 1515 POYDRAS ST., #1970 NEW ORLEANS LA 70112 0000

Notices

2023 Assessment Notice (PDF) 2

Tax Information

2024 Assessment Notice (PDF)

Quick Links


Estimate Taxes

	2024 Uncertified	2023 Certified	2022 Certified
Land Value	\$8,165,400	\$7,776,600	\$7,776,60
Building Value	\$16,168,000	\$18,697,100	\$14,957,70
Total Value	\$24,333,400	\$26,473,700	\$22,734,30
Assessed Land Value	\$816,540	\$777,660	\$777,66
Assessed Building Value	\$2,425,200	\$2,804,570	\$2,243,66
Total Assessed Value	\$3,241,740	\$3,582,230	\$3,021,32
Homestead Exemption Value	\$0	\$0	\$
Taxable Assessment	\$3,241,740	\$3,582,230	\$3,021,32
Special Assessment Treatment			
Age Freeze			
Disability Freeze			
Assessment Change			
Tax Contract			

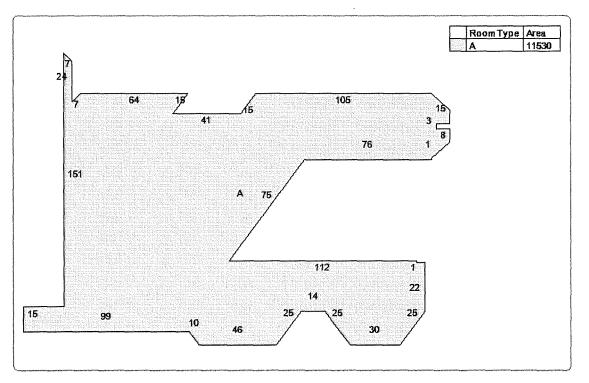
Sales

Sale/Transfer Date	Price Grantor	Grantee	Notarial Archive Number	Instrument Number
11/16/2000	\$29,950,000	EAST SKELLY LLC	00-49467	000208097
11/1/1997	\$0		03132000	000150642
5/21/1997	\$1,572,500		06201997	000140397

Photos



Sketches



No data available for the following modules: Change Orders.

The Orleans Parish Assessor's Office makes every effort to produce the most accurate information possible. No warranties, expressed or implied, are provided for the data herein, its use or interpretation.

use or interpretation. | <u>User Privacy Policy</u> | <u>GDPR Privacy Notice</u> Last Data Upload: 10/4/2023, 6:39:29 AM Contact Us



Summary

Tax Bill Number	104103404	
Municipal District	1	
Location Address	1523 PERDIDO ST	
Property Class	E · EXEMPT - COMMERCIAL	
Special Tax District	1-DDD	
and the second state of the second state of	Show Special Tax District Map	
Subdivision Name		
Zoning District	Show Viewer (41030818)	
Land Area (sq ft)	56232	
Building Area (sq ft)	60069	
Revised Bldg Area (sq ft)	0	
Square	366	
Book	14	
Lot/Folio	VARS/017	
Line	001	
Legal Description	1. SQ 366 LOTS 1 THRU 4 PERDIDO 2. AND FRERET 98 9X100 LOT 5 PT 3. 6 PERDIDO 31 4X100 PT LOT 6 4. PERDIDO 18X100 LOT 7 PERDID 5. O 24 5X100 LOT 8 6. PERDIDO AND LA SALLE 7. 24 8X100 LOT 23 24 OR 9 10 8. LA SALLE 52 11X98 9 LOT 22 9. OR 11 LA SALLE 26 5X98 9 LOT 10. 12 LA SALLE 13 2X98 9 11. HF LOT 21 OR 13 LA SALLE 12. 13.2 X 98.9 LOT 14 LA SALLE 13. 26.10 X 98.9 LOT 15 LA SALLE 14. 26.9X91.5 LOT 16 LA SALLE 15. 26.5X98.9 LOT 17 LA SALLE 16. 26.5X98.9 LOT 18 LA SALLE 17. 27.7X98.9 LOT 19 LA SALLE 18. 28.4X98.9 LOT 20 LA SALLE 19. 24.3X98.9 EMPT	
Assessment Area	CBD COM 13 Show Assessment Area Map	
Parcel Map	Show Parcel Map	



1523-PERDIDOST 104103404 11/21/2022

Owners

BOARD OF ADM OF CHARITY HOSP 1532 TULANE AV NEW ORLEANS LA 70112

Quick Links

Estimate Taxes Tax Information

Valuation

	2024 Uncertified	2023 Certified	2022 Certified
Land Value	\$2,642,900	\$1,044,300	\$1,044,300
Building Value	\$2,424,800	\$2,424,800	\$2,424,800
= Total Value	\$5,067,700	\$3,469,100	\$3,469,100
Assessed Land Value	\$264,290	\$104,430	\$104,430
+ Assessed Building Value	\$363,720	\$363,720	\$363,720
Total Assessed Value	\$628,010	\$468,150	\$468,150
Homestead Exemption Value	\$0	\$0	\$0
= Taxable Assessment	\$0	\$0	\$0
Special Assessment Treatment			
Age Freeze	νη μετά τη την προσφατική την προσφατική την προσφατική του που το π Το προγραφική την την προσφατική την		
Disability Freeze			
Assessment Change			
Tax Contract			

Summary

Tax Bill Number	104103405	
Municipal District	1	
Location Address	435 LA SALLE ST	
Property Class	E · EXEMPT · COMMERCIAL	
Special Tax District	1-DDD Show Special Tax District Map	
Subdivision Name		
Zoning District	Show Viewer (51002394)	
Land Area (sq ft)	33810	
Building Area (sq ft)	146798	
Revised Bldg Area (sq ft)	••• protocol data data data data data data data dat	
Square	366	
Book	14	
Lot/Folio	/019	
Line	001	
Legal Description	1. SQ 366 LOT 21 GRAVIER AND LASALLE 96' X 70' 6" LOTS 22 23 2. GRAVIER 25' 8" X 70' 6" PT LOT B OR 3. LOT 24 25 GRAVIER 20 6X70 4. 6 LOT 25 GRAVIER 5. 30 6X70 6 LOT 26 GRAVIER AND 6. FRERET 17 3X98 10 LOT 10 OR 7. LOT 27 FRERET 16 6X98 10 LOT 8. 11 OR LOT 28 FRERET 16 6X98 10 10. LOT 13 OR 30 FRERET 18 8X98 11. 10 LOT 13 OR 30 FRERET 18 8X98 11. 10 LOT 13 OF RERET 18 8X98 11. 10 LOT 33 FRERET 12. 39X98 10 LOT 32 FRERET 13. 39 8X98 11 LOT 33 FRERET 14. 19 10X98 10 LOT 34 FRERET 14. 19 10X98 10 LOT 34 FRERET 30 15. X98 LOTS 35 36 FRERET	
Assessment Area	16. 81 9X98 9 EXEMPT CBD COM 13 Show Assessment Area Map	
Parcel Map	Show Parcel Map	



Owners

BOARD OF ADM OF CHARITY HOSP 1532 TULANE AV NEW ORLEANS LA 70112

Quick Links

Estimate Taxes

es Tax Information

Valuation

	2024 Uncertified	2023 Certified	2022 Certified
Land Value	\$1,589,100	\$783,200	\$783,200
+ Building Value	\$1,212,400	\$1,212,400	\$1,212,400
= Total Value	\$2,801,500	\$1,995,600	\$1,995,600
Assessed Land Value	\$158,910	\$78,320	\$78,320
+ Assessed Building Value	\$181,860	\$181,860	\$181,860
◄ Total Assessed Value	\$340,770	\$260,180	\$260,180
Homestead Exemption Value	\$0	\$0	\$0
≈ Taxable Assessment	\$0	\$0	\$0
Special Assessment Treatment		at whe channel of advances for Advances for 1999 (1999)	
Age Freeze			
Disability Freeze			
Assessment Change			
Tax Contract			

Summary

Tax Bill Number	105103428
Municipal District	1
Location Address	1532 TULANE AV
Property Class	E · EXEMPT - COMMERCIAL
Special Tax District	1-DDD
Management and the Management and the second s	Show Special Tax District Map
Subdivision Name	
Zoning District	Show Viewer (41031423)
Land Area (sq ft)	397542
Building Area (sq ft)	0
Revised Bldg Area (sq ft)	0
Square	367
Book	18
Lot/Folio	/012
Line	001
Legal Description	1. SQS 367 402 405 THREE
	2. SQUARES EXEMPT
Assessment Area	CBD COM 13
	Show Assessment Area Map
Parcel Map	Show Parcel Map



Owners

<u>BOARD OF ADM OF CHARITY HOSP</u> 1532 TULANE AV NEW ORLEANS LA 70112

Quick Links

```
Estimate Taxes
```

Tax Information

Valuation


		2024 Uncertified	2023 Certified	2022 Certified
	Land Value	\$25,045,100	\$23,852,500	\$23,852,500
+	Building Value	\$15,000,000	\$15,000,000	\$15,000,000
=	Total Value	\$40,045,100	\$38,852,500	\$38,852,500
,,	Assessed Land Value	\$2,504,510	\$2,385,250	\$2,385,250
+	Assessed Building Value	\$2,250,000	\$2,250,000	\$2,250,000
=	Total Assessed Value	\$4,754,510	\$4,635,250	\$4,635,250
-	Homestead Exemption Value	\$0	\$0	\$0
=	Taxable Assessment	\$0	\$0	\$0
	Special Assessment Treatment			
	Age Freeze			100-1
	Disability Freeze			
	Assessment Change			and a second
	Tax Contract			

Sales

Sale/Transfer Date	Price	Grantee		Instrument Number
11/21/1951	\$0	BOARD OF ADM OF CHARITY HOSP	0000000	00000000

Summary

Tax Bill Number	105103004
Municipal District	1
Location Address	29319 GRAVIER ST
Property Class	E · EXEMPT · COMMERCIAL
Special Tax District	1-DDD
	Show Special Tax District Map
Subdivision Name	
Zoning District	Show Viewer (41201581)
Land Area (sq ft)	21567
Building Area (sq ft)	178486
Revised Bldg Area (sq ft)	0
Square	339
Book	17
Lot/Folio	VAR/093
Line	005
Legal Description	1. SQ 339 LOTS 6 THRU 10 2. GRAVIER AND LA SALLE 3. 154.2X100 PT LOT 5 GRAVIER 4. 30.9X100 LOT 4 GRAVIER AND 5. LIBERTY 30 9X100 6. EXEMPT
Assessment Area	CBD COM 13 Show Assessment Area Map
Parcel Map	Show Parcel Map



Owners

ADMINISTRATORS OF THE TULANE EDUC. FUND ATTENTION: DIRECTOR OF REAL ESTATE 800 EAST COMMERCE ROAD, SUITE 201 HARAHAN LA 70123 3452

Quick Links

Estimate Taxes

Tax Information

Valuation


	2024 Uncertified	2023 Certified	2022 Certified
	\$1,013,600	\$970,500	\$970,500
+ Building Value	\$4,117,500	\$4,117,500	\$4,117,500
= Total Value	\$5,131,100	\$5,088,000	\$5,088,000
Assessed Land Value	\$101,360	\$97,050	\$97,050
+ Assessed Building Value	\$617,630	\$617,630	\$617,630
 Total Assessed Value 	\$718,990	\$714,680	\$714,680
- Homestead Exemption Value	\$0	\$0	\$0
= Taxable Assessment	\$0	\$0	\$0
Special Assessment Treatment			
Age Freeze	·		
Disability Freeze			
Assessment Change			
Tax Contract			

Sales

Sale/Transfer Date	Price Grantor	Grantee	Notarial Archive Number	Instrument Number
6/27/1928	\$O	ADMINISTRATORS OF THE TULANE EDUCATIONAL	08231979	00000000

Summary

Tax Bill Number	105102509
Municipal District	1
Location Address	1315 GRAVIER ST
Property Class	C - COMMERCIAL
Special Tax District	1-DDD Show Special Tax District Map
Subdivision Name	
Zoning District	Show Viewer (41031631)
Land Area (sq ft)	22352
Building Area (sq ft)	140729
Revised Bldg Area (sq ft)	0
Square	334
Book	17
Lot/Folio	1-A ALLE/080
Line	001
Legal Description	1. SQ 334 GRAVIER ST AND S LIBERTY ST 2. LOT 1-A 254.9.2/254.6.2X77.6/77.6.3 3. ALLEY 11X254; RTA #20190418
Assessment Area	CBD COM 13
1999,000,000,000,000,000,000,000,000,000	Show Assessment Area Map
Parcel Map	Show Parcel Map



Owners

1315 GRAVIER OWNER LLC 2740 ST. LOUIS ST SUITE B NEW ORLEANS LA 70119 0000

Notices

2023 Assessment Notice (PDF)

Tax Information

Quick Links

Estimate Taxes

Valuation

	2024 Uncertified	2023 Certified	2022 Certified
Land Value	\$1,050,500	\$1,005,800	\$1,005,800
+ Building Value	\$6,634,100	\$6,634,100	\$2,852,700
= Total Value	\$7,684,600	\$7,639,900	\$3,858,500
A second control of the second control of th	\$105,050	\$100,580	\$100,580
+ Assessed Building Value	\$242,030	\$995,120	\$427,910
= Total Assessed Value	\$347,080	\$1,095,700	\$528,490
- Homestead Exemption Value	\$0	\$0	\$0
= Taxable Assessment	\$347,080	\$1,095,700	\$528,490
Special Assessment Treatment			
Age Freeze			
Disability Freeze			
Assessment Change			
Tax Contract	Restoration Tax Abatement	Restoration Tax Abatement	

Change Orders

Year	Date Approved	Reason	Assessed Land Value	Assessed Building Value	Total Assessed Value	Homestead Exemption Value	Taxable Assessment
2023	2/10/2023	Other - Reason: RTA #20190418; Effective years 2023 - 2027; Return IMP ASMT to the pre-renovation value of 242,030 per RTA rules and regulations	\$100,580	\$242,030	\$342,610	\$0	\$342,610

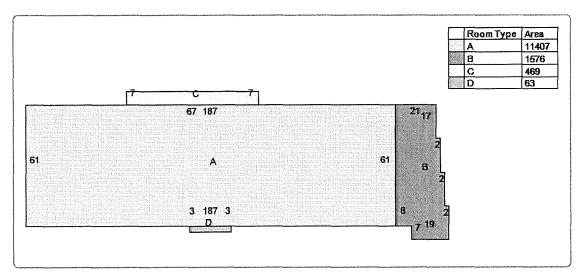
Sales

Sale/Transfer Date	Price	Grantor	Grantee	Notarial Archive Number	Instrument Number
8/17/2020	\$0	1315 GRAVIER OWNER LLC	1315 GRAVIER OWNER LLC	202029951	678311
6/3/2019	\$8,000,000	THE WARWICK CORPORATION	1315 GRAVIER OWNER LLC	201921525	657795
11/14/1997	\$1,300,000		THE WARWICK CORPORATION	97-63849	000149855
11/14/1997	\$0		ann an Articlean ann a' Abhalain an an ann an Articlean a' ann ann an Articlean ann an Articlean an Abhalain a	12081997	000149854
9/23/1985	\$2,900,000	an a	anne in San Christian ann an 1970. Agus Adailte a gann 282 - ann ann an 1974 2976 297	08231995	00000000
4/2/1985	\$1,165,000	ryng, agynn oe, an am hill yn y y rynn oedin dy'r 11,07,77 rynnadaeddyl y da'r rynn farfyd yn yr 1777 addeny		05131997	000137544
11/4/1940	\$0	annan a' ann an 1990 ann a' an 1990 ann a'		08221979	00000000

Photos



Sketches



No data available for the following modules: .

The Orleans Parish Assessor's Office makes every effort to produce the most accurate information possible. No warranties, expressed or implied, are provided for the data herein, its use or interpretation. User Privacy Policy | GDPR Privacy Notice Contact Us




| <u>User Privacy Policy</u> | <u>GDPR Privacy Notice</u> Last Data Upload: 10/4/2023, 6:39:29 AM

Summary

Tax Bill Number	105102519
Municipal District	1
Location Address	219 LOYOLA AV
Property Class	E - EXEMPT - COMMERCIAL
Special Tax District	1-DDD
	Show Special Tax District Map
Subdivision Name	
Zoning District	Show Viewer (41030982)
Land Area (sq ft)	93492
Building Area (sq ft)	152890
Revised Bldg Area (sq ft)	0
Square	334
Book	17
Lot/Folio	VAR/079
Line	007
Legal Description	1, SQ 334 LOT S TULANE 18 2 OVE
	2. R 0X54 4 OVER 55 4 LOT A-Z T
	3. ULANE 55 4 OVER 30 1X69 11 O
	4. VER VARIOUS LOT T OR REAR PT
	5. 5 & 26 SARATOGA
	6. 59.9 OVER 65.1X104 OVER 84
	7. LOT D SARATOGA 36.4 OVER 36.
	8, 5X76,10 OVER 45.8 LOT C TULA
	9. NE 52.11 OVER 36.2X127.10 OV
	10. ER VARIOUS LOT B TULANE 40.4
Assessment Area	CBD COM 13
	Show Assessment Area Map
Parcel Map	Show Parcel Map

Tax Information



1300-TULANEAV 105102519 11/21/2022

Owners

CITY OF NEW ORLEANS 1300 PERDIDO ST NEW ORLEANS LA 70112

Quick Links

Estimate Taxes

Valuation

	2024 Uncertified	2023 Certified	2022 Certified
Land Value	\$5,890,000	\$5,609,500	\$5,609,500
+ Building Value	\$223,100	\$223,100	\$223,100
= Total Value	\$6,113,100	\$5,832,600	\$5,832,600
Assessed Land Value	\$589,000	\$560,950	\$560,950
+ Assessed Building Value	\$33,470	\$33,470	\$33,470
= Total Assessed Value	\$622,470	\$594,420	\$594,420
- Homestead Exemption Value	\$0	\$0	\$0
= Taxable Assessment	\$0	\$0	\$0
Special Assessment Treatment			
Age Freeze			
Disability Freeze			
Assessment Change			
Tax Contract			

Sales

Sale/Transfer Date	Price Grantor	Grantee	Notarial Archive Number	Instrument Number
1/5/1987	\$642,000	CITY OF NEW ORLEANS	0000000	00000000
2/18/1957	\$0		08221979	000000000

AM88R011	STATE OF LOUIS STATEWIDE LAND AND BUI CONVEYANCE INFORMAT	LDINGS SYSTEM	DATE 08/04/98 TIME 10:53:35 PAGE 1				
SITE CODE: 1-36-00	DOCUMENT	NUMBER: 0001					
FACILITY NAME: STA	TE OFFICE BLDG & SUPREM	E COURT-N.O.					
VENDOR: CITY OF NE	W ORLEANS	c.					
VENDEE: LOUISIANA	STATE BUILDING AUTHORITY	Y					
PARISH: ORLEANS		PLAT: Y					
LEASE/OWN: S	MINERALS:	INSTR TYPE: PU -	PURCHASE				
INSTR DATE: 02/14/	/1955	STATE COST: 5	00,000				
ACQUISITION COST:	500,000	ENTRY NUMBER:					
COB/FOLIO: 601/497	(SEC-TWN-RNG: 026-1	3 S-11 E				
RECORDATION DATE:	02/14/1955	MERIDIAN: S					
ACRES FUNDING SOURCE							
TOTAL: 3.	62 GENERAL FUND:	00 SPECIAL-REVE	NUE: 00				
OWNED: 3.	62 CAPITAL OUTLAY:	00 FEDE	RAL: 00				
LEASED: .	00 DONATION:	00 PROPRIET	ARY: 00				
TRANSFER: .	00 SOURCE1:	00 SOUR	CE2: 00				
ROW: .	00 SOURCE2:	00 SOURC	CE3: 00				
DESCRIPTION: PARCE	LS A, B, & C, SQ 340 & 3	333, IN THE 1ST MUNIC	CIPAL DIST. FRON				

TING ON LOYOLA, PREDIDO, LASALLE, GRAVIER & OLD LIBERTY STREETS.

NOTES: STATE OFFICE BUILDING AND STATE SUPREME COURT BUILDING NOW ON THIS PAR CEL -- (& HEAL PARKING GARAGE)

4	1967	D		١,	ŧ	No. 55
	ACT OF SALE	D	:	UNITED :	STATES OF	ERTCA
	CITY OF NEW ORLE	N S	:		LOUISIANA	\mathbf{V}
	TO		:		F UNLEANS	
	LOUISIANA STATE BUILDING Acting for the benefit of State of Louisiana	AUTHORITY f the	:		NEW ORLEANS	(P)
		:	:		5C 1-36-006 DOC 1	
	BE IT KNOWN, tha February, in the year On (1955),	t on this / e Thousand	Nine	day of Hundred		ive

BEFORE ME, JACOB H. MORRISON, a Notary Public, duly commissioned and qualified in and for the Parish of Orleans, State of Louisiana, therein residing, being the official City Notary, and in the presence of the witnesses hereinafter named and undersigned,

PERSONALLY CAME AND APPEARED:

CITY OF NEW ORLEANS, a municipal corporation, herein appearing by and through the Honorable de Lesseps S. Morrison, its Mayor, under the authority of Ordinance No. 157 Mayor Council Series, adopted by the Council of the City of New Orleans on October 7, 1954 and approved by the Mayor on October 15th, 1954, as amended by ordinance No. 281 Mayor Council Series, adopted by the Council of the City of New Orleans on February 4th, 1955 and approved by the Mayor on the same date; certified copies of each of said Ordinances being annexed hereto and made part hereof;

who declared that it does by these presents grant, bargain, sell, convey, transfer, assign, set-over, abandon and deliver with all legal warranties and with full substitution and subrogation in and to all the rights and actions of warranty which it has or may have unto

LOUISIANA STATE BUILDING AUTHORITY, acting herein for the benefit of the state of Louisiana, under authority of Act 13 of 1954, duly represented herein by the Honorable Robert F. Kennon, Governor and President of the Louisiana State Building Authority pursuant to a resolution of said Authority passed on February 3, 1955, certified copy of which is annexed hereto and made part hereof;

here present and accepting and acknowledging due delivery for itself, its successors and assigns, the following described property, to-wit:

PARCEL "A"

A certain portion of ground designated as A in Square 340, 1st Eunicipal District, City of New Orleans, bounded by LaSalle, Gravier, S. Liberty, Ferdido Streets, commencing at the intersection of S. Liberty and Gravier Streets and thence measuring 436.10; along S. Liberty Street, thence at an interior angle of 81°08;40" a distance and front of 199.89; along the new property line of Perdido Street, thence at an interior angle of 98°50;40" a distance Street, thence at an interior angle of 98°50;40" a distance Street, thence at an interior angle of 98°50;40" a distance and front of 436.26; along the new property line of LaSalle Street, thence at an interior angle of 81°03;55" a distance and front of 199.85; along Gravier Street, to the point of beginning.

PARCEL "3"

A certain portion of street area in S. Liberty Street designated as B, 1st Lunicipal District, City of New Orleans, bounded by Square 540, Gravier Street, Square 333 and Perdido Street, commencing at the intersection of Gravier and S. Liberty Streets and measuring along the

13

front of Square 340 a distance of 436.101, thence at an interior angle of 98°51115" a distance of 38.821 along the new property line of Perdido Street projected, thence at an interior angle of 81°08'45" a distance of 436.03' along the front of Square 333, thence at an interior angle of 98°56'40" a distance of 38.83' along the property line of Gravier Street, projected to the point of beginning.

PARCEL "C"

A certain portion of ground designated as C in Square 333, 1st Lunicipal District, City of New Orleans, bounded by S. Liberty, Gravier, Loyola and Perdido Streets, com-mencing at the intersection of S. Liberty and Gravier Streets, and measuring a distance of 436.03! along the front of Square 333, thence at an interior angle of 32°26!46" a distance of 469.54!, thence at an interior angle of 66°29!42" a distance of 255.03! along the property line of Gravier Street to the point of beginning.

All in accordance with survey by C. A. Wethern, Jr., Asst. Survey and Research Engineer, and approved by L. E. Buja, Chief Engineer, Engineering Division, September 10, 1954 bearing Drawing #1/1-E-1a-7872.

Said property was acquired by City of New Orleans by various acts of sale before the hereinafter named notaries on the dates stated, recorded as indicated next to each:

Property in SQUARE 340, First Lunicipal District, Gravier, South Liberty, Perdido and LaSalle Streets

Notary

Date

Property in SQUARE 333, First Municipal District, Gravier, Old Loyola (Now Saratoga) Pordido and S. Liberty Streets

Notary

Date

Kennoth C. Stewart J. Stewart J. Stewart J. Stewart J. Stewart J. Kenneth C.	Kepper Kepper Kepper Kepper Kepper Barranger	November 24, 1948 August 20, 1948 August 20, 1948 August 20, 1948 August 20, 1948 August 20, 1948 August 20, 1948 May 23, 1949	C • O • B • u u u u	562 561 561 561 558	Folio n n n n n n n n	279 300 300 300 347
Stewart J.	Kenner	May 23, 1949 August 20, 1948	8	567 558	02 02	174 347

2.

3.

Notary

Date

Stewart Kenneth	C.	Barranger	robruary 16, 1950	С.О.В.	561 572	Folio	310 115
rennetu	C.	Barranger	May 10, 1949	11	567	11	
Kenneth	c.	Barranger	March 29, 1950	u	572	n	143 219
renneth	G.	Barranger	August 10, 1948	8	562	a	251

To have and to hold the above described property unto said vendee, its successors and assigns forever.

This sale is made for and in consideration of the sum of Five Hundred Thousand and no/100 (\$500,000.00) Dollars paid in cash, receipt of which is hereby acknowledged and acquittance and discharge granted therefor.

In the event there is a defect in the title to any portion of the property herein conveyed, such defect will be cured by the City of New Orleans at its expense in accordance with its warranty.

As will appear from the annexed mortgage and conveyance certificates of the Farish of Orleans, the above described property has never been alienated by Vendor and is subject to no mortgages, liens or encumbrances whatever.

The above described property being public property is exempt from taxation, as will appear from the annexed City and State tax researches.

As will appear from the annexed paving and other local improvement certificates annexed hereto, said property is subject to no assessment for same.

The parties hereto take cognizance of the fact that said certificates are open and undated and they relieve and release me, Notary, from any responsibility because of that fact.

THUS DONE AND PASSED in my office in the City of New Orleans, on the day and in the month and year herein first above written, in the presence of the undersigned witnesses of lawful age and residents of this City and me, Notary, after due reading of the whole.

WITHESSES:

APPROVED AS TO FURI

as 4.

CITY OF NEW ORLEANS By

LOUISIANA STATE BUILDING AUTHORITY Ву

Governor

Notary Public

RESOLUTION NO. II - Adopted by Louisiana State Building Authority February 3, 1955

WHEREAS, by Resolution No. XVI dated October 7, 1954, the Louisiana State Building Authority authorized the Secretary of the Authority to address a letter to the.City of New Orleans stating that the Louisiana State Building Authority is prepared to go forward with the acquisition of a tract of land previously described for the site of the State Office Building and the new Supreme Court Building in the City of New Orleans, under certain conditions as proposed in said Resolution, and

WHEREAS, the City of New Orleans, by Ordinance No. 157, Mayor Council Series, as amended, authorized the sale of certain property to the Louisiana State Building Authority, which Ordinance is made a part of this Resolution by reference, and

=

WHEREAS, by Resolution No. X dated January 6, 1955, the Louisiana State Building Authority authorized, empowered and directed Robert F. Kennon, Governor and President of the Louisiana State Building Authority, to purchase the lands in question for the sum of Five Hundred Thousand and No/100 Dollars (\$500,000.00), from the City of New Orleans, and

WHEREAS, by letter dated October 25, 1954, from Alden W. Muller, Assistant City Attorney of the City of New Orleans, and letter dated January 7, 1955, from Henry B. Curtis, City Attorney of the City of New Orleans, they have certified that the City of New Orleans has a good and valid title to the property hereinafter described, and that the City of New Orleans has agreed to cure any defect which may develop in the title of said property at its own expense, and

WHEREAS, the Louisiana State Building Authority does hereby approve as to form and substance the Act of Sale prepared by Jacob H. Morrison, Attorney at Law and City Notary for the City of New Orleans, and forwarded to Allison R. Kolb, State Auditor and Secretary of the Louisiana State Building Authority by letter dated January 4, 1955, and made a part of this Resolution by reference;

NOW, THEREFORE, BE IT RESOLVED by the Louisiana State Building Authority that Hon. Robert F. Kennon, Governor and President of the Louisiana State Building Authority, be and he is hereby authorized, empowered and directed to execute the said Act of Sale referred to above for and in the name of the Louisiana State Building Authority for the use and benefit of the State of Louisiana under authority of Act 13 of 1954, the following described property from the City of New Orleans for the sum of Five Hundred Thousand and No/100 Dollars (\$500,000.00):

PARCEL "A"

A certain portion of ground designated as A in Sq. 340, 1st Municipal District, City of New Orleans, bounded by LaSalle, Gravier, S. Liberty, Perdido Sts., commencing at the intersection of S. Liberty and Gravier Sts. and thence measuring 436.10' along S. Liberty St., thence at an interior angle of 81 degrees 08'40" a distance and front of 199.89' along the new property line of Perdido St., thence at an interior angle of 18 degrees 50' 40" a distance and front of 436.26' along the new property line of LaSalle it., thence at an interior angle of 81 degrees 03'55" a distance and front of 199.85' long Gravier St. to the point of beginning.

PARCEL "B"

A certain portion of street area in S. Liberty St. designated as B, 1st Municipal District, City of New Orleans, bounded by Sq. 340, Gravier St., Sq. 333 and Perdido M., commencing at the intersection of Gravier and S. Liberty Sts. and measuring along the front of Sq. 340 a distance of 436.10', thence at an interior angle of 98 degrees 51'15" a distance of 38.82' along the new property line of Perdido St., projected, thence at an interior angle of 81 degrees 08'45" a distance of 436.03' along the front of Sq. 333, thence at an interior angle of 98 degrees 56'40" a distance of 38.83' along the property line of Gravier St. projected to the point of beginning.

Page 2.

PARCEL "C"

A certain portion of ground designated as C in Sq. 333, 1st Municipal District, City of New Orleans, bounded by S. Liberty, Gravier, Loyola and Perdido St., commencing at the intersection of S. Liberty and Gravier Sts., and measuring a distance of 436.03' along the front of Sq. 333, thence at an interior angle of 32 degrees 26' 46" a distance of 469.54', thence at an interior angle of 66 degrees 29' 42" a distance of 255.03' along the property line of Gravier St. to the point of beginning.

All in accordance with survey by C. A. Wethern, Jr., Asst. Survey & Research Engineer, and approved by L. M. Buja, Chief Engineer, Engineering Division, 3/10/54 bearing Drawing #1/1-E-1a-7872.

BE IT FURTHER RESOLVED by the Louisiana State Building Authority that the Treasurer of said Building Authority be and he is hereby authorized and directed to issue check for said lands described herein in the amount of \$500,000.00, made payable to City of New Orleans Bond Proceeds, Civic Center Account, Special, after such legal requirements as outlined by the Attorney General of Louisiana in his letter dated January 25, 1955, addressed to Allison R. Kolb, Secretary of the Louisiana State Building Authority, have been met.

STATE OF LOUISIANA OFFICE OF THE STATE AUDITOR

I, ALLISON R. KOLB, State Auditor of Louisiana and Secretary of the Louisiana State Building Authority, do hereby certify that the foregoing is a true and correct copy of Resolution No. II adopted by the Louisiana State Building Authority at its meeting held February 3, 1955.

Baton Rouge, Louisiana, February 9, 1955.

ALLISON R. KOLB, State Auditor Secretary of Louisiana State Building Authority

ORDINANCE

CITY OF NEW ORLEANS

t. 16. CITY HALL CALENDAR NO.

[37 Mayor Council Series

AFIR OVED SEP 29, 1954

195

5

HO

terb

So

RECOLUTION ED

Francis

recommend at ion

evori

CL B

E H H

rolerty

Rutledge, Acting thment of Imperty

partment

S. L'arrison

-ess eps

qe

FROFER TY LANAGERENT

E O

DETA RU.ENT

ACTING DI RECTOR

Rutledge

s.

54

MR. CLASEN, MR. SCHIRO, MR. BURKE, MR. CASSIBRY By: SAFETY & PROFE RTY COIM ITTEE

AN ORDINANCE to authorize the transfer of Square 340 and a portion of Square 333, in the First Municipal District of New Orleans, and that portion of LaSalle Street dividing said Squares, to the State of Louisiana

WHEREAS, the State of Louisiana, acting through the Louisiana State Building Authority, desires to acquire certain lands in the First District of New Orleans for the construction of a State Office Building and Supreme Court Building, and has offered to pay the City of New Orleans, the sum of :500,000.00 therefor, all as more fully appears from a resolution adopted at a meeting of said authority on August 11, 1954; and

WHEREAS, the City of New Orleans can transfer said property to its advantage without impairing the purposes and needs of the proposed Civic Center; and

WHEREAS, the consideration to be received for said land is fair and just, and the Mayor and the City Planning Commission approve said transfer, therefore:

SECTION I. THE COUNCIL OF THE CITY OF NEW ORLEANS HEREBY ORDAINS, That the Mayor be and he is hereby 123456 authorized and directed to sell and transfer, with full warranty and substitution and subrogation of warranty, unto the State of Louisiana, acting through said authority as may be directed by law to acquire 7. the same, the property more fully described as follows:

PARCEL "A"

9.

10.

11.

12.

13.

14.

15.

16.

17.

18.

19.

20.

21.

22.

A certain portion of ground designated as A in Sq. 340, 1st Municipal District, City of New Orleans, bounded by LaSalle, Gravier, S. Liberty, Perdido Sts., commencing at the intersection of S. Liberty and Gravier Sts. and thence measuring 436.10' along S. Liberty St., tehnce at an interior angle of 81008'40" 8 a distance and front of 199.89! along the new 15, property line of Perdido St., thence at an interior angle of 98050'40" a distance and front September of 436.26' along the new property line of La-Salle St., thence at an interior angle of 81003'55" a distance and front of 199.85' along Gravier St. to the point of beginning.

PARCEL "B"

23.24.25.26. A certain portion of street area in S. Liberty St. designated as B, 1st Municipal District, 措 City of New Orleans, bounded by Sq. 340, Gravier ુ St., Sq. 333 and Perdido St., commencing at the intersection of Gravier and S. Liberty Sts. and City Atty a \$ 27. as to measuring along the front of Sq. 340 a distance Approved Alden W. Alden W. 9/15/6

9

29. of 436.101, thence at an interior angle 30. 31. 32. of 98°51:15" a distance of 38.82' along the new property line of Perdido St. projected, thence at an interior angle of 81°08:45" a distance of 436.03! along the 33. 34. 35. 36. front of Sq. 333, thence at an interior angle of 98°56'40" a distance of 38.83' along the property line of Gravier St. 37. projected to the point of beginning. PARCEL "C" 38.39.41.2.3.456.7.8 A certain portion of ground designated as C in Sq. 333, 1st Municipal District, City of New Orleans, bounded by S. Liberty, Gravier, Loyola and Perdido St., commoncing at the intersection of S. Liberty and Gravier Sts., and measuring a distance of 436.03' along the front of Sq. 333, thence at an interior angle of 32°26'46" a distance of 469.54', thence at an interior angle of 66°29'42" a distance of 255.03' along the property line of Gravier St. to the point property line of Gravier St. to the point 49. of beginning. 50. 51. 52. All in accordance with survey by C. A. Wethern, Jr., Asst. Survey & Research Engineer, and approved by L. M. Buja, Chief Engineer, En-53. #1/1-E-la-7872. 54. 1. SECTION 2. Said property shall be sold, conveyed 2. and delivered in consideration of the payment of 3. the sum of Five Hundred Thousand Dollars (:500,000.00), 45. which the Mayor is authorized to accept in behalf of the City of New Orlcans. 1.2. SECTION 3. The Mayor is hereby authorized and directed to execute and deliver an authentic act 3. of sale before the City Notary, or other deed or 40.67-00 document under private signature, duly acknowledged before the City Notary, selling and transferring said property as aforesaid, for the construction thereon of public buildings in furtherance of the establishment of a Civic Center in the City of New 9. Orleans, containing the usual clauses and provisions. Said property is to be transferred and delivered 0. free and clear of any encumbrances or liens, including paving or tax liens or judgments. SECTION 4. The amount received as above shall be placed to the credit of the City of New Orleans Bond -.

Proceeds, Civic Center Account, Special.

- 2 -

	· · · · · · · · · · · · · · · · · · ·
	ADOPTED BY THE COUNCIL OF THE CITY OF NEW ORLEANS Oct. 7, 1954
	Glenn P. Clasen
	President of Council
	Delivered to the Mayor
	on Oct. 8, 1954 (nproved)
	Approved.
	Disapproved: Oct. 15, 1954
	Returned by the Mayor
	on ^{Oct.15,1954} at 9:30 A.M.
	de Lesseps S. Morrison
	Mayor
	G. S. Weaver
	Clerk of Council
1.	COUNCIL OF THE OFFICE
	CHINA COLUMN
	COUNCIL OF THE CONTROL OF THE COUNCIL OF THE CONTROL OF THE CONTRO
	001 96 1954
	I hereby control the above to a
	I hereby contain the above to be a true and correct copy of Ordinance $16, 157$
	Ordinance Fig. 2.57 "over-Consell Ceries as Officially promulgated and on file in which there as Officially
	ATTOM COM IN IS
	promulgated and on the state
	promulgated and on file in creature book in this office.
	A Contraction of the
•	ASST. CLERE OF COUNCIL
. 1	ASET. CLERK OF COUNCIL
	7

ORDINANCE

CITY OF NEW ORLEANS

CITY HALL January 28, 1955

281 NO. Mayor Council Series CALENDAR NO.

m i

Series as Officially

Mayor - Council

G

N

Ordinance No.

above to be a true and correct copy

in this office.

Book

in Ordinance

file

uo

and

promulgated

COUNCIL

0E

CLERK

BY: MR. SCHIRO

AN ORDINANCE amending and re-ordaining the title of Ordinance No. 157 M.C.S. entitled "AN ORDINANCE to 20~51 S authorize the transfer of Square 340 and a portion of Square 333, in the First Municipal District of EAN New Orleans, and that portion of LaSalle Street N dividing said Squares, to the State of Louisiana", O and adding thereto a new Section to be designated as X Section 5. [1]

SECTION 1. THE COUNCIL OF THE CITY OF NEW OREEANS, HEREBY ORDAINS, That Ordinance No. 157 M.C.S. be and the same is hereby amended as follows: OM

AMENDMENT NO. 1

NH C Delete all of the title and insert in lieu thereof the following:

hereby certify the AN ORDINANCE to authorize the transfer of Square 340 and a portion of Square 333, in the First Municipal District of New Orleans, and that portion of South Eberty Street dividing said Squares, to the State of Louisrana of and declaring South Liberty Street between Gravier and Perdido Streets, to be no longer needed for public we as a public street and closing the same.

AMENDMENT NO. 2

Immediately following Section 4, add a new Section to be designated as Section 5, reading as follows:

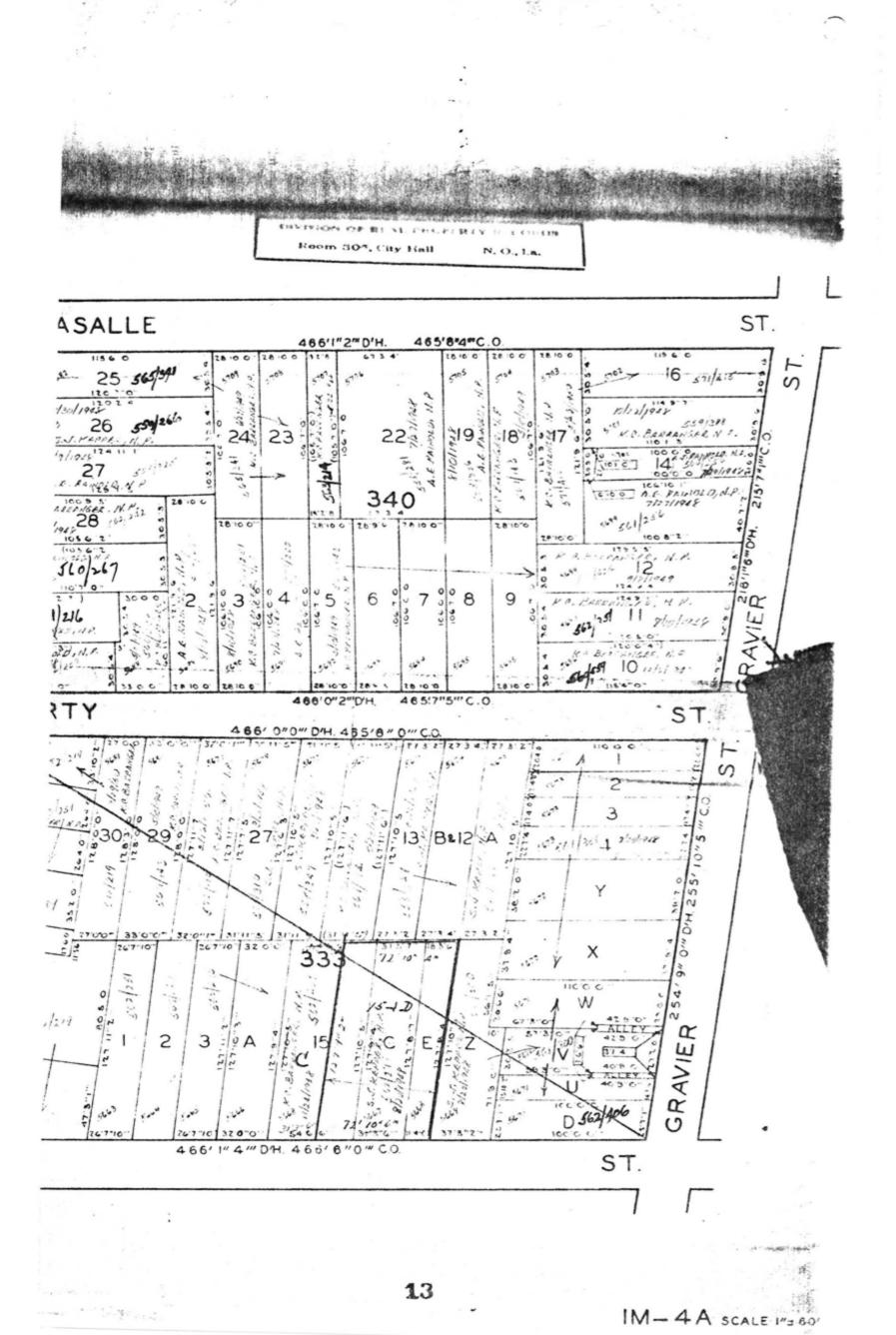
SECTION 5. That the South Liberty Street area, as described in Parcel B, of Section 1 hereof be and the same is hereby declared to be no longer needed for public use as a public street and the same is hereby closed and discontinued as a public street or thoroughfare.

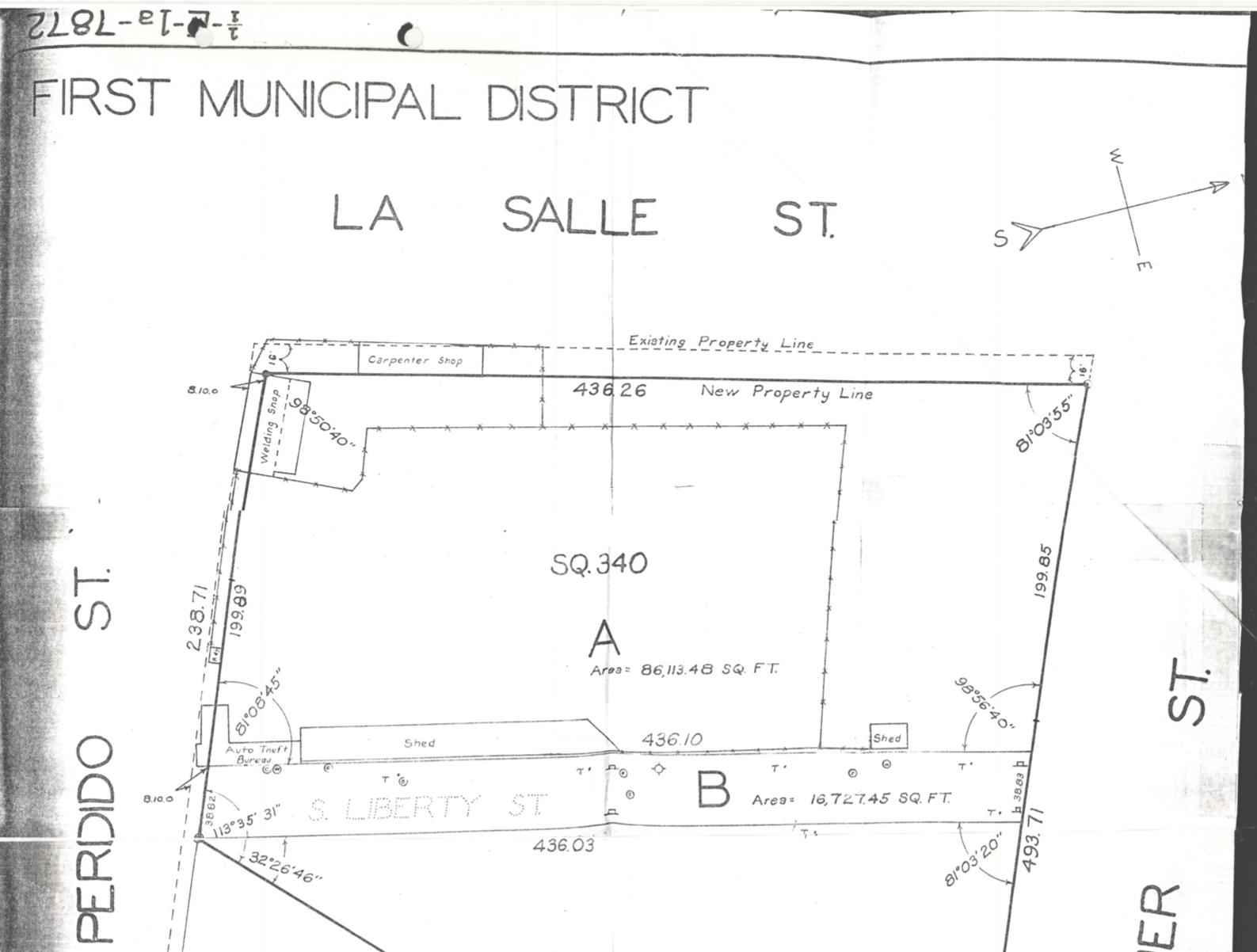
SECTION 2. That Ordinance No. 157 M.C.S., as above amended, be and the same is hereby re-ordained.

ADOPTED BY THE COUNCIL OF THE CITY OF NEW ORLEANS FEB. 4, 1955

	V. H. SCHIRO
	President of Council
Delivered to the Mayor	
onFEB4, 1955	Approved: 5355555555555555555555555555555555555
Returned by the Mayor	
	deLESSEPS S. MORRISON
on_FEB_4, 1955_at_10:40 A.M.	Mayor
G. S. WEAVER	
Clerk of Council	

12





GRAVII SQ. 333 Property Line 769.54 Line Area = 54,90366 SQ FT. 60 Property 255. Existing Nen 66°2954 ST. LOYOLA NOTE = Catch Basin 6 = Drain Manhole @ = Sewer Manhole 🛛 = Water Meter T = N.O.P.S.I. Pole © = Drain Clean Out - - = Plug Department of Streets 0 = Pipe Engineering Division · = Rod New Orleans, La. SURVEY OF PORTION OF CIVIC CEN-+ = Cross Sg. Ft. Total Area = 157,744.59 TER TO BE TRANSFERED TO STATE OF LA. Drawn by: R.T. Surveyed by: Approved Date: 8/10/54 SC 1-36-006 DOC 1 MAP Chief Engineer Scale: 1" = 40 1-E-1a-7872