

SCHEDULE B. PART II

Fidelity National Title Insurance Company
Commitment No.: LA251910080J / 192430ATL
Effective Date: October 18, 2019

- Item 1. Any defect, lien, encumbrance, adverse claim, or other matter that appears for the first time in the Public Records or is created, attaches, or is disclosed between the Commitment Date and the date on which all of the Schedule B, Part I—Requirements are met. (Not Survey Related)
- Item 2. All taxes for the fiscal year 20120 and subsequent years, not yet due and payable, and any additional taxes, interest, and/or penalties which may be assessed for the year 2018 or prior years by virtue of adjustment, re-appraisal, re-assessment, appeal or other amendment to the tax records for Orleans Parish. Please note that the City of New Orleans Taxes are incorporated and paid by Orleans Parish. 2019 Orleans Parish property taxes were paid in the amount of \$303,746.34 for Tax Parcel ID 513821905. (Not Survey Related)
- Item 3. Any rights of the parties in possession of a portion of, or all of, said Land, which rights are not disclosed by the Public Records. (Not Survey Related)
- Item 4. Any lien or right to a lien for services, labor or material not shown by the Public Records. (Not Survey Related)
- Item 5. Taxes or special assessments which are not shown as existing liens by the public records. (Not Survey Related)
- Item 6. Any encroachment, encumbrance, violation, variation or adverse circumstance affecting the Title that would be disclosed by an accurate and complete land survey of the land and not shown by the Public Records. (As Shown) (None Apparent)
- Item 7. Easements, or claims of easements, not shown by the public records.

 (As Shown) (None Apparent)
- Item 8. No insurance is afforded as to the exact amount of acreage contained in the property described herein. (Not Survey Related)
- Item 9. Rights of tenants, as tenants only in possession of subject property. (Not Survey Related)
- Item 10. Title to the coal, oil, gas and other minerals underlying the surface of the land insured hereunder and all rights and easements in favor of the holder of the coal, oil, gas and mineral estate or by any party claiming by, through or under said holder.

 (Not Survey Related)
- Item 11. Act of Reciprocal Predial Servitude dated August 23, 2001, recorded under Notarial Archives No. 2001—42790, CIN 224327 on September 25, 2001, Parish of Orleans, State of Louisiana. (Not Enough Information to Plot)
- Item 12. Grant of servitude in favor of the Sewerage and Water Board of New Orleans dated September 21, 2001, recorded under Notarial Archives No. 2001—42789, CIN 224326 on September 25, 2001. (Affects Fee Parcel II only) (Does Not Affect)
- Item 13. The mutual predial servitude for Parcels D-2-B and H-2-R-1 by act dated May 12, 1998, recorded under Notarial Archives No. 98-22018, CIN 158898 on May 15, 1998, aforesaid records. (Not Enough Information to Plot)
- Item 14. Approved plans for zoning change from RS-1 Single Family to C-I General Commercial District and a conditional use for the development of all properties known as Village Aurora Shopping Center recorded under Notarial Archives No. 97-57907, CIN 147876 on October 13, 1997, aforesaid records. (As Shown)
- Item 15. The easement and right of way in favor of South Central Bell Telephone Company dated March 16, 1979, recorded under Notarial Archives No. 326467, COB 763B, folio 49, on April 18, 1979, aforesaid records. (Affects Fee Parcel II only) (As Shown)(Does Not Affect)
- Item 16. The servitude agreement in favor of New Orleans Public Service, Inc., dated December 2, 1974, recorded under Notarial Archives No. 147793, COB 728D, Folio 278 on December 9, 1974, aforesaid records. (Affects Fee Parcel II only) (Not Enough Information to Plot)
- Item 17. The servitude agreement in favor of Louisiana Power & Light Company dated November 20, 1973, recorded under Notarial Archives No. 114628, COB 719, folio 336 on December 13, 1973, aforesaid records. (Affects Fee Parcel II only) (Not Enough Information to Plot)
- Item 18. A servitude of passage in favor of the City of New Orleans as contained in act recorded under Notarial Archives No. 96–23428, COB 951, page 40, CIN 122222 on May 15, 1996, aforesaid records. (As Shown)(Does Not Affect)
- Item 19. Matters reflected on Declaration of Title Change by Subdivision dated November 4, 2008, recorded under Notarial Archives No. 2008—59137, CIN 422170 on November 12, 2008, aforesoid records. (Not Survey Related)
- Item 20.Fence encroachment from Pare Fontaine Square B and Pare Fontaine Extension #1, Square D onto Fee Parcel II and fence encroachment from Fee Parcel II onto Pare Fontaine Extension #1, Square D and Pare Fontaine Extension #2, Square F, all as shown on the Ordinance Number 28,891 M.C.S. relating to Zoning Docket 120/11, recorded under Notarial Archives No. 12—16975 at CIN 510655 on May 1, 2012, aforesoid records. (Not Enough Information to Plot)
- Item 21. Approved plans for conditional use to permit a retail development greater than 10,000 square feet in area and exceeding one acre in site area dated June 15, 2012, recorded under Notarial Archives No. 2012—25302 on June 28. 2012. aforesaid records. (Not Survey Related)
- Item 22. Terms and conditions of unrecorded lease as evidenced by Memorandum of Lease by and between PMAT Algiers Plaza, L.L.C. and Ross Dress for Less, Inc. dated January 24, 2012 recorded under Notarial Archives No. 2012—05756 at CIN 505765 on February 8, 2012; as affected by that Subordination, Non—Disturbance and Attornment Agreement by Composs Bank, an Alabama banking corporation, Ross Dress for Less, Inc., a Virginia corporation and PMAT Algiers Plaza, L.L.C., a Delaware limited liability company, dated September 30, 2015, recorded under Notarial Archives No. 2015—49440, CIN 588943, on November 17, 2015, aforesaid records. (Not Enough Information to Plot)
- Item 23. Servitudes in favor of New Orleans Sewerage and Water Board as shown on the Declaration of Title Change by Resubdivision dated April 17, 2002, recorded under Notorial Archives No. 2002—19321, CIN 234548 on April 18, 2002, aforesaid records. (Affects Servitude Parcel only) (Not Enough Information to Plot)

- Item 24. Terms and conditions of Servitude Agreement for ingress and egress established by Sidney W. Lassen and I. William Sizeler in favor of Parcel H-2-A (now part of H-2-B) dated August 20, 1973, passed before Salvadore T. Mule, Notary Public, recorded in COB 723-A, folio 1 on August 22, 1973, aforesaid records. (Affects Servitude Parcel only) (As Shown)(Does Not Affect)
- Item 25. Multiple Indebtedness Mortgage, Assignment of Leases and Security Agreement by PMAT Algiers Plaza, L.L.C to IberiaBank dated July 26, 2012, recorded under Notarial Archives No. 2012—28958, MIN 1096618 on July 27, 2012, aforesald records. (Not Survey Related)
- Item 26. Terms and conditions of unrecorded lease as evidenced by Short Form Lease by and between PMAT Village Aurora, L.L.C. and Burke's Outlet Stores, LLC, dated January 31, 2012, recorded under Notarial Archives No. 2012—29308, CIN 516279 on July 31, 2012; as affected by that Subordination, Non—Disturbance and Attornment Agreement by Compass Bank, an Alabama banking corporation, Burke's Outlet Stores, LLC a Texas limited liability company, and PMAT Algiers Plaza, L.L.C., a Delaware limited liability company, dated October 29, 2015, recorded under Notarial Archives No. 2015—49444, CIN 588947, on November 17, 2015, aforesaid records. (Not Survey Related)
- Item 27. Approved plans for conditional use to permit a retail development greater than 10,000 square feet in area and exceeding one acre in site area dated January 30, 2013, recorded under Notarial Archives No. 2013—18689, CIN 533670, on May 17, 2013, aforesaid records.

 (Not Survey Related)
- Item 28. Terms and conditions of Ordinance (as amended) (as corrected) City of New Orleans recorded May 1, 2012 under Notarial Archives No. 2012—16975, CIN 810855, aforesaid records. (Not Survey Related)
- Item 29. Terms and conditions of Servitude Agreement by PMAT Algiers Plaza, LLC dated October 2, 2012, recorded October 5, 2012, recorded under Notarial Archives No.2012—37232 CIN 819984, aforesaid records.

 (As Shown)(Does Not Affect)
- Item 30. Gas Right—of—Way Instrument in favor of Entergy New Orleans, Inc., dated December 3, 2012, recorded under Notorial Archives No. 2013—15145, CIN 532005 on April 22, 2013, aforesaid records.

 (As Shown)(Affects)
- Item 31. Right—of—Way Instrument in favor of Entergy New Orleans, Inc., dated August 21, 2013, recorded under Notarial Archives No. 2013—33997, CIN 540196 on September 10, 2013, aforesaid records. (Not Survey Related)
- Item 32. Terms and conditions of Notice of Lease by and between PMAT Algiers Plaza, LLC, a Delaware limited liability company and NOLA Wings Algiers, LLC, a Louisiana limited liability company, dated July 30, 2013, recorded under Notarial Archives No. 2013—34305, CIN 540329 on September 12, 2013, aforesaid records. (Not Survey Related)
- Item 33. Terms and conditions of unrecorded lease as evidenced Memorandum of Lease by and between PMAT Algiers Plaza, L.L.C. a Delaware limited liability company and The TJX Companies, Inc., a Delaware corporation dated December 13, 2013 recorded under Notarial Archives No. 2014—04798 CIN 549233 on February 3, 2014; as affected by that Subordination, Non-Disturbance and Attornment Agreement by Compass Bank, PMAT Algiers Plaza, L.L.C. and TJX Companies, Inc., dated September 10, 2015, recorded under Notarial Archives No. 2015—49438, CIN 588941, on July 27, 2012, Parish of Orleans, State of Louisiana (Not Survey Related)
- Item 34. Multiple Indebtedness Mortgage, Security Agreement and Assignment of Leases and Rents by PMAT Algiers Plaza, L.L.C to Compass Bank dated October 29, 2015, recorded under instrument No. 2015—47216, MIN 1202461 on July 27, 2012; as amended by Modification Agreement dated October 29, 2018, recorded February 7, 2019, Instrument No. 2019—05046, MIN 1294891, aforesaid records. (Not Survey Related)
- Item 35. UCC Financing Statement naming PMAT Algiers Plaza, LLC as Debtor and Compass Bank as Secured Party recorded November 3, 2015 under Instrument No. 2015—47218, MIN 1202463, aforesaid records. (Not Survey Related)
- Item 36. UCC Financing Statement naming PMAT Algiers Plaza, LLC as Debtor and Compass Bank as Secured Party recorded November 3, 2015 under Instrument No. 2015-47219, MIN 1202464, aforesaid records.
- Item 37. Terms and conditions of unrecorded lease as evidenced by Lease Agreement dated May 5, 2014; as affected by that Subordination, Non-Disturbance and Attornment Agreement by Compass Bank, an Alabama banking corporation, You Fit, LLC,m a Florida limited liability company and PMAT Alglers Plaza, L.L.C., a Delaware limited liability company dated September 8, 2015, recorded under Notarial Archives No. 2015—49439, CIN 588942, on July 27, 2012, aforesaid records.
- Item 38. Terms and conditions of unrecorded lease evidenced by that Lease Agreement dated January 9, 2014; as affected by that Subordination, Non-Disturbance and Attornment Agreement by Compass Bank, an Alabama banking corporation, PMAT Algiers Plaza, L.L.C., a Delaware limited liability company, and BG Retail, LLC, a Delaware limited liability company, d/b/a Famous Footweat dated October 29, 2015, recorded under Notarial Archives No. 2015—49441, CIN 588944, on November 17, 2015, aforesaid records. (Not Survey Related)
- Item 39. Terms and conditions of unrecorded lease as evidenced by Lease dated June 26, 1996; as affected by that Subordination, Non—Disturbance and Attornment Agreement by Compass Bank, an Alabama baring corporation, WiNN—DIXIE Montgomery Leasing, LLC, a Florida limited liability company and PMAT Algiers Plaza, L.L.C., a Delaware limited liability company, dated October 29, 2015, recorded under Notarial Archives No. 2015—49442, CIN 588945, on November 17, 2015, aforesaid records. (Not Survey Related)
- Item 40. Terms and conditions of unrecorded Lease Agreement dated July 5, 2012; as affected by that Subordination, Non-Disturbance and Attornment Agreement by Petco Animal Supplies Stores, Inc., a Delaware corporation, Compass Bank, an Alabama banking corporation, and PMAT Algiers Plaza, L.L.C., a Delaware imitted liability company, dated October 29, 2015, recorded under Notarial Archives No. 2015—49443, CIN 588946, on November 17, 2015, Parish of Orleans, State of Louisiana. (Not Survey Related)

- Item 41. Terms and conditions of unrecorded lease as evidenced by that Lease dated April 14, 1998; as affected by that Subordination, Non-Disturbance and Attornment Agreement by Compass Bank, an Alabama banking corporation, PMAT Algiers Plaza, L.L.C., a Delaware limited liability company, and Walgreen Louisiana Co., Inc., a Louisiana corporation dated October 29, 2015, recorded under Notarial Archives No. 2015—49445, CIN 588948, on November 17, 2015, aforesaid records. (Not Survey Related)
- Item 42. Any loss claim or damage due to official parish records being rendered unavailable or illegible as a consequence of the storm of Hurricane Katrina. (Not Survey Related)

Louisiana ne all, before you dig.



Chick-fil-A 5200 Buffington Road Atlanta, Georgia 30349-2998



L M C O R P O R A T B D

A Professional Surply of Malest Mornation Company, 1, 1789, 1841,

CHICK-FIL-A
4100 GEN. DEGAULLE D
NEW ORLEANS, LA

FSU# 04660

NO. DATE

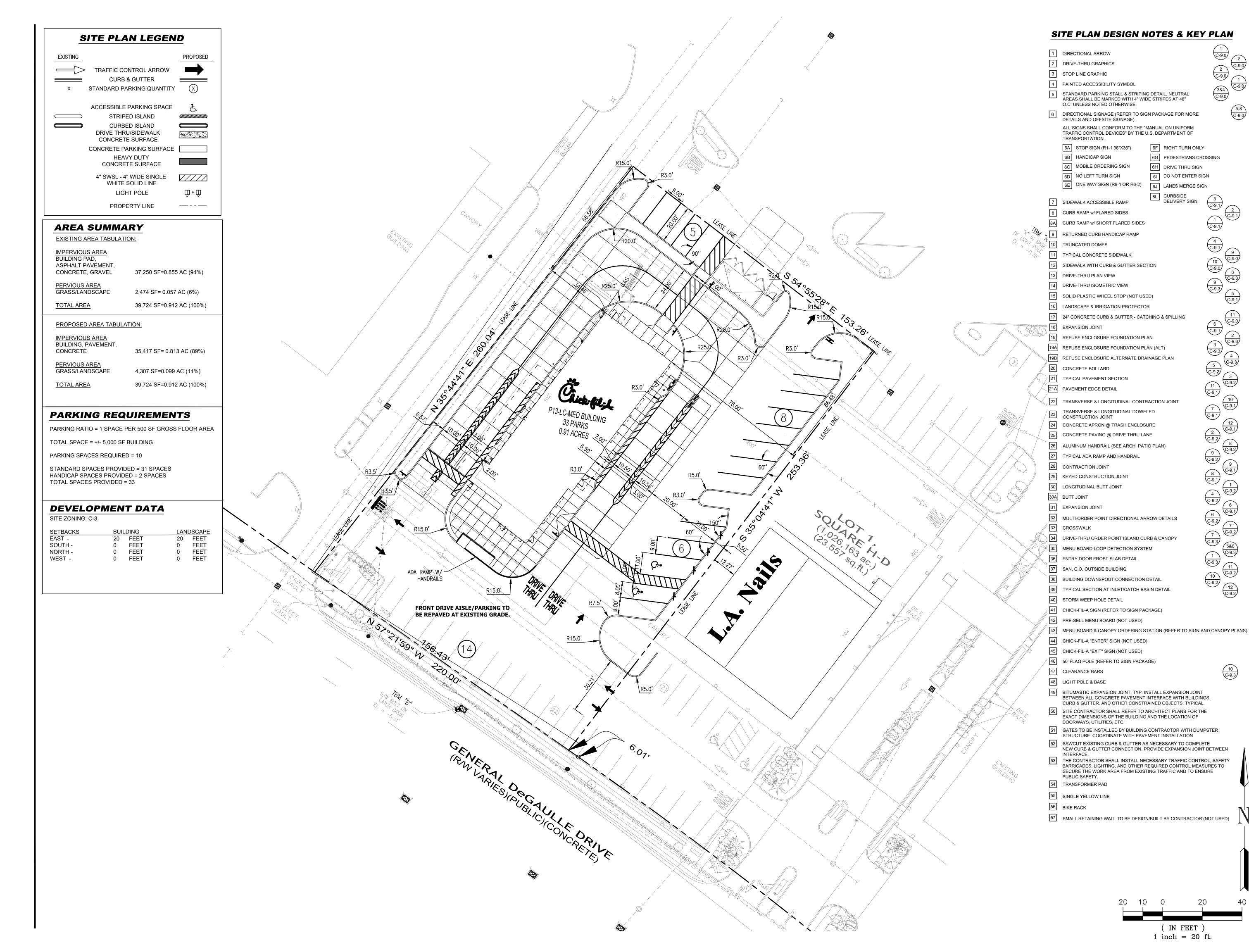
GREYDEN PROJECT (F PRINTED FOR DATE

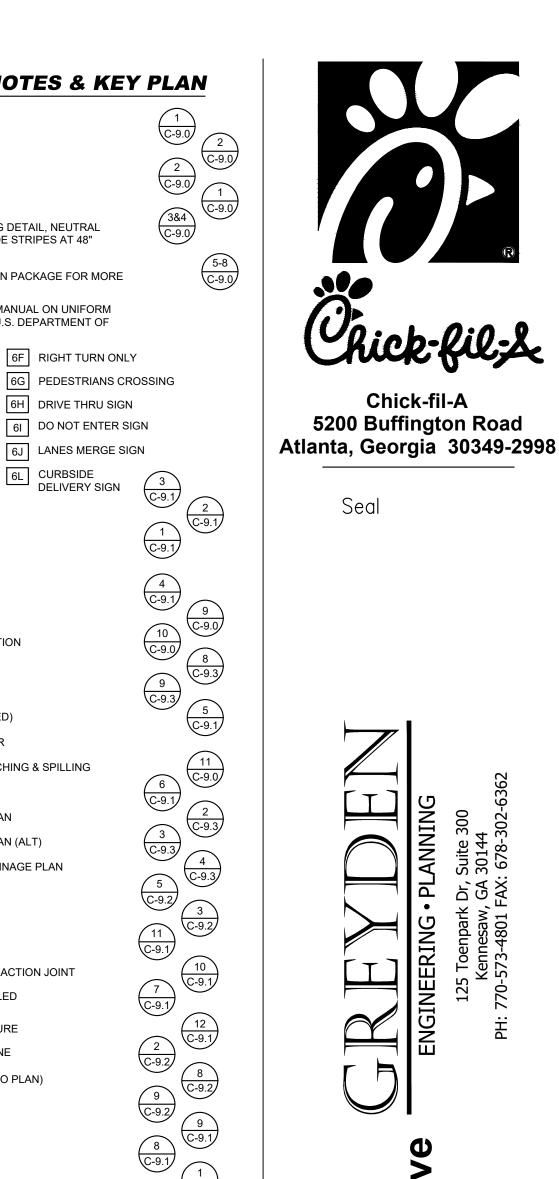
01/07/20 DCS

Information contained on this drawing and in all digit files produced for above named project may not be reproduced in any manner without express written or verbal consent from authorized project representatives.

SHEET

SHEET NUMBER





6F RIGHT TURN ONLY

6H DRIVE THRU SIGN

6L CURBSIDE DELIVERY SIGN

6I DO NOT ENTER SIGN

C-9.2

C-9.2

C-9.3

C-9.3

(IN FEET) 1 inch = 20 ft.

6 C-9.1

7 7 7 C-9.2

C-9.3 5&6 C-9.3

10 C-9.2

FSU# 04460

REVISION SCHEDULE
NO. DATE DESCRIPTION

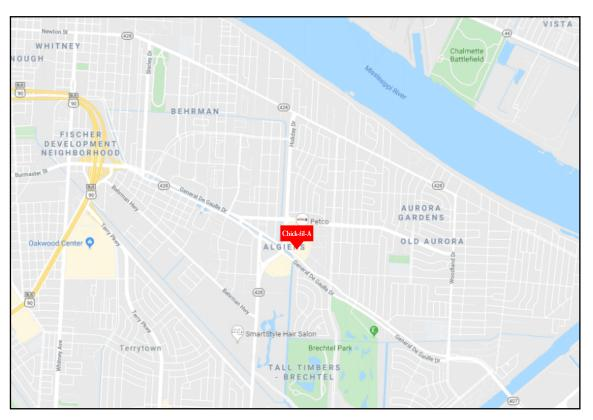
GREYDEN PROJECT# PRINTED FOR

DRAWN BY Information contained on this drawing and in all digital files produced for above named project may not be reproduced in any manner without express written or verbal consent from authorized project representatives.

SITE PLAN

SHEET NUMBER

9/14/2020



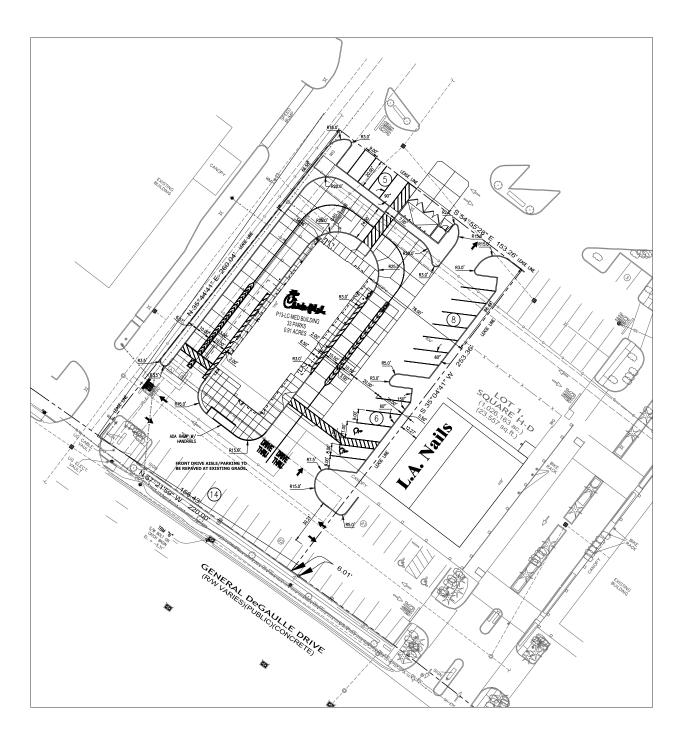
VICINITY MAP N.T.S.





AERIAL VIEW

N.T.S.



SITE PLAN

SCALE: 1/64" = 1'-0"

NORTH

KRISTEN HAMILTON - 678-725-8852 KHamilton@chandlersigns.com BRIAN HEAD - 210-349-3804

BHead@chandlersigns.com

0624613AR10

Sheet 1 of 35

#4660

4100 GENERAL DE GAULLE DR NEW ORLEANS, LA.

Acct. Rep. KRISTEN HAMILTON
Coordinator BRIAN HEAD

JULIA ESTRADA

12/20/19

10(11-18-2020)HP: UPDATED SITE PLAN

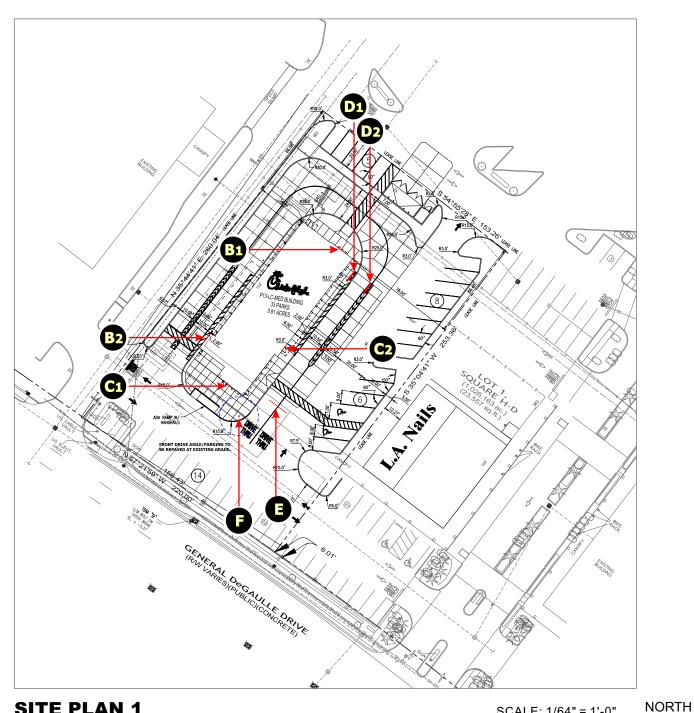


CHANDLER









SITE PLAN 1

SCALE: 1/64" = 1'-0"



FOR LOCATIONS OF TRAFFIC D.O.T. SIGNS; REFER TO SITE PLAN 2 ON PAGE 3 AND PAGE 20. FOR LOCATIONS OF BUILDING AWNINGS; REFER TO SITE PLAN 3 ON PAGE 4 AND PAGE 26.

FACE A FACE B LETTER Chick-fil:X A **TENANT PANELS** B1 B2 N/A C1 C2 Chick-fil: & N/A D1 D2 N/A E N/A 18' F N/A

SIGN I-D

0624613AR10 Sheet 2 of 35

#4660

4100 GENERAL DE GAULLE DR, NEW ORLEANS, LA.

Acct. Rep. KRISTEN HAMILTON

JULIA ESTRADA

12/20/19

Approval/Date

(03-09-20)JE: ADDED OPT. 2 AND 3 FOR TENANT

R6(09-08-20)JE: UPDATED SITE PLAN. REMOVED ANES MERGE SIGN.

8(09-30-20)JE: UPDATED SITE PLAN ON AERIAL IEW. CHANGED INSTALL LOCATION FOR WALL IGNS AND CHANNEL LETTERS. ADDED GUEST INYL INSTALL LOCATION TO REAR ELEVATION.

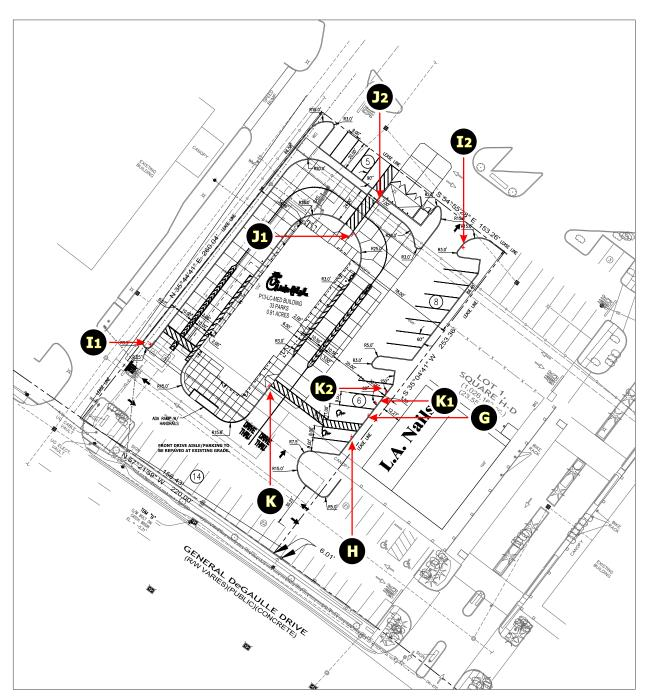
10(11-18-2020)HP: UPDATED SITE PLAN

chandlersigns.com









SITE PLAN 2 SCALE: 1/64" = 1'-0"

NOTE:

FOR LOCATION OF BUILDING SIGNS AND DRIVE-THRU ITEMS; REFER TO SITE PLAN 1 ON PAGE 2. FOR LOCATIONS OF BUILDING AWNINGS; REFER TO SITE PLAN 3 ON PAGE 4 AND PAGE 26.

SIGN I-D LETTER	FACE A	FACE B
G	RESERVED PARKING WITH BOLLARD	N/A
H	RESERVED PARKING &	N/A
11 12	STOP	DO NOT ENTER
J1 J2	Pedestrian Crossing	N/A
K	Watch For Crossing Traffic	N/A
(1)	Curbside Orders 1	N/A
12	Curbside Orders	N/A

Design # 0624613AR10

Sheet 3 of 35

#4660

Δddress

4100 GENERAL DE GAULLE DR, NEW ORLEANS, LA.

Acct. Rep. KRISTEN HAMILTON

esigner JULIA ESTRADA

Date 12/20/19

Approval/Date

e es mating

rt ngineering

Revision/Date

D ELEVATIONS, UPDATED AWNING ART PER OVIDED SCHEDULE, "BLDG CHANGE TO P13. MOVED 1 SET OF PCL'S & ADDED 1 SET OF OR HOUR VINYL

REVERSE COLORS. MOVED FLAG LOCATION.

3(03-09-20)JE: ADDED OPT. 2 AND 3 FOR TENANT ANELS.

ED "EMPLOYEES ONLY" DOOR VINYL.

R6(09-08-20)JE: UPDATED SITE PLAN. REMOVED LANES MERGE SIGN.

R7(09-23-20)JE: ADDED WALL SIGN TO DT ELEV.
REMOVED 'WATCH FOR VEHICLES' SIGN. ADDED

(09-24-20)JE: CORRECTED LEGEND AND SITE PLAN

R8(09-30-20)JE: UPDATED SITE PLAN ON AERIAL VIEW. CHANGED INSTALL LOCATION FOR WALL SIGNS AND CHANNEL LETTERS. ADDED GUEST VINYL INSTALL LOCATION TO REAR ELEVATION.

NYL, UPDATED DOT RADIUS, CORRECTED JILDING SIGN LOCATIONS PER REQUEST.

R10(11-18-2020)HP: UPDATED SITE PLAN

chandlersigns.com



and all rights to its use for the reproduction are reserved by Chandler Signs, LLC.

National 14201 Sovereign Road #1
Headquarters (2(14)902-2000 Fax(214)902-20
12319 Sap Bedro, Nat.

San Antonio Ste 200 San Antonio, TX 78232 (210)349-3804 Fax (210)349

West Coast 5te 250 Vista, CA 92081 (760) 734-1708 Fax (760) 73 2301 River Road

(502) 897-9800 Cell (502) 554-2 2584 Sand Hill Point Circl Davenport FI 33837

Florida Davenport, Fl. 33837 (863) 420-1100 Fax (863) 424-11

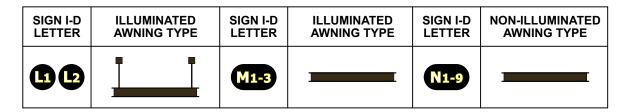
111 Woodstone Place

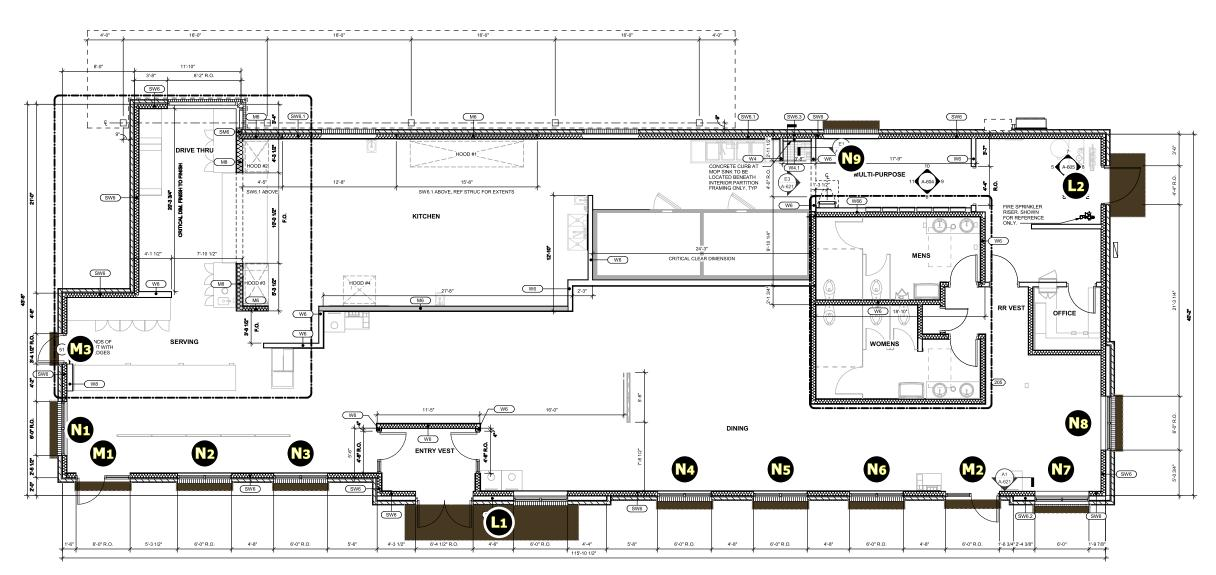
Georgia Davenpuille GA 30534

| Dawsonville, QR 3U532 (678) 725-8852 Fax (210) 349 | PO BOX 125 206 Doral | Portland, TX 78374









FLOOR PLAN - P13 LS MED.

SCALE: 3/32" = 1'-0"

NOTE:

FOR LOCATION OF BUILDING SIGNS AND DRIVE-THRU ITEMS; REFER TO SITE PLAN 1 ON PAGE 2. FOR LOCATIONS OF TRAFFIC D.O.T. SIGNS REFER TO SITE PLAN 2 ON PAGE 3 AND PAGE 20.

FOR REFERENCE ONLY

ATTACHED CANOPY SCHEDULE						
Mark	Description	Count		Overall Depth		Integral Lighting
C1-A	Exterior Canopy	1	3'-9"	1'-0"	0"	Yes
C1-C	Exterior Canopy	9	6'-4"	1'-0"	0"	No
C1-K	Exterior Canopy	2	6'-4"	1'-0"	0"	Yes
C4-G	Exterior Canopy	1	7'-1"	4'-0"	2'-4"	Yes
C4-N	Exterior Canopy	1	19'-4"	4'-0"	2'-4"	Yes
Grand total	•	14				

Design # 0624613AR10

Sheet 4 of 35

#4660

A alalu

4100 GENERAL DE GAULLE DR NEW ORLEANS, LA.

Acct. Rep. KRISTEN HAMILTON
Coordinator BRIAN HEAD

esigner JULIA ESTRADA

Date 12/20/19

Approval/Date Date Sales Estimating Art

Revision/Date

R1(02-27-20)JE: UPDATED SITE PLAN, FLOOR PL AND ELEVATIONS. UPDATED AWNING ART PER PROVIDED SCHEDULE. 'BLDG CHANGE TO P13. REMOVED 1 SET OF PCL'S & ADDED 1 SET OF DOOR HOUR VINYL.

REVERSE COLORS. MOVED FLAG LOCATION.

PANELS.

4(03-10-20)JE: REMOVED TENANT OPTIONS 2 & 3 DDED "EMPLOYEES ONLY" DOOR VINYL

R6(09-08-20)JE: UPDATED SITE PLAN. REMOVE

7(09-23-20)JE: ADDED WALL SIGN TO DT ELEV.

(09-24-20)JE: CORRECTED LEGEND AND SITE PLAN

3(09-30-20)JE: UPDATED SITE PLAN ON AERIAL EW. CHANGED INSTALL LOCATION FOR WALL GNS AND CHANNEL LETTERS. ADDED GUEST NYL INSTALL LOCATION TO REAR ELEVATION.

NYL, UPDATED DOT RADIUS, CORRECTEI JILDING SIGN LOCATIONS PER REQUEST.

R10(11-18-2020)HP: UPDATED SITE PLAN

chandlersigns.com



This drawing is the property of Chandler Signs, LLC and all rights to its use for the reproduction are reserved by Chandler Signs, LLC. National 14201 Sowereign Road #1. Headquarters 5(124)902.2005 Fasqi214)902.2001 17319 San Pedro Ave Stee 200 San Antonio, TX 78.232 (201949-3304 Fas (201949-87) West Coast 50 Vista, CA 92081 (760) 734-1708 Fas (760) 734-37 2301 River Road Northeast US Northeast US

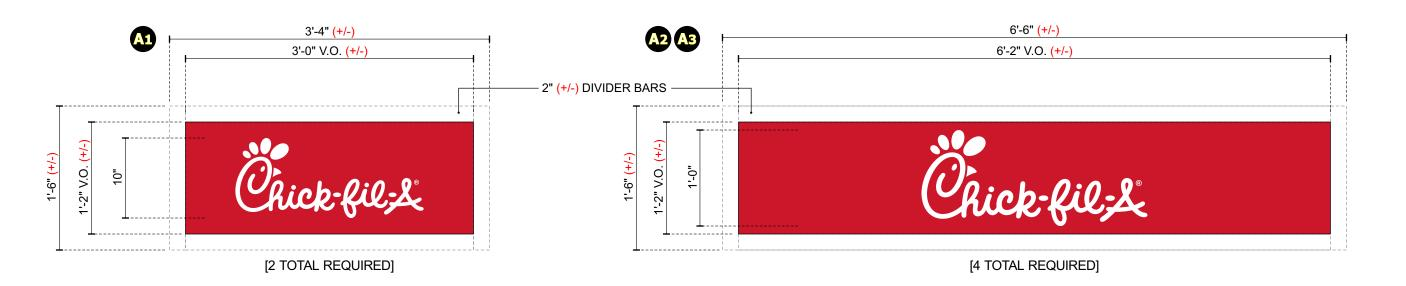
2584 Sand Hill Point Ci Davenport, FL 33837 (863) 420-1100 Fax (863) 42

Georgia Dawsonville, GA 30534 (678) 725-8852 Fax (210) 349-8724

South Texas PO BOX 125 206 Doral Drive Portland, TX 78374 (361) 563-5599 Fax (361) 643-6533







TENANT PANELS

SCALE: 1" = 1'-0"

SIX (6) TOTAL [2 PER MONUMENT] REQUIRED - MANUFACTURE AND INSTALL

MANUFACTURE AND INSTALL SIX (6) WHITE PLEX TENANT PANELS WITH 3M #3630-53 CARDINAL RED TRANSLUCENT VINYL APPLIED 1ST SURFACE.







D/F MONUMENT - DeGAULLE DR



D/F MONUMENT - HOLIDAY DR

Design # 0624613AR10

Sheet 5 of 35

Locatio

#4660

Address

4100 GENERAL DE GAULLE DR NEW ORLEANS, LA.

Acct. Rep. KRISTEN HAMILTON

ordinator BRIAN HEA

Designer JULIA ESTRADA

Date 12/20/19

Approval/Date

Date
Sales

Engineerin

Landlord Davisian / Dat

R1(02-27-20)JE: UPDATED SITE PLAN, FLOOR PLAN ND ELEVATIONS. UPDATED AWNING ART PER PROVIDED SCHEDULE. "BLDG CHANGE TO P13. REMOVED 1 SET OF PCL'S & ADDED 1 SET OF

R2(03-05-20)JE: UPDATED TENANT PANELS T REVERSE COLORS. MOVED FLAG LOCATION

PANELS.

ADDED "EMPLOYEES ONLY" DOOR VINYL.

R6(09-08-20)JE: UPDATED SITE PLAN. REMOVED

REMOVED 'WATCH FOR VEHICLES' SIGN. ADDED 2ND PED-X SIGN. RE-I ETTERED ACCORDINGLY

ON PG 2. SHOW 2ND ICON SIGN.

R8(19-30-20)JE: UPDATED STIE PLAN ON AERIAL VIEW. CHANGED INSTALL LOCATION FOR WALL SIGNS AND CHANNEL LETTERS. ADDED GUEST VINYL INSTALL LOCATION TO REAR ELEVATION.

R9(10/05/2020)HP: DELETED REAR ELEVATION VINYL, UPDATED DOT RADIUS, CORRECTED BLIII DING SIGN I OCATIONS PER PEOLIEST

R10(11-18-2020)HP: UPDATED SITE PLAN

chandlersigns.com



Inis drawing is the property of the characteristic and all rights to its use for the reproduction are reserve by Chandler Signs, LLC.

National 14201 Sovereign Road #1 Headquarters [2x4]992-2006 Fax(24)992-2006 Tax(24)992-2006 Tax(24)992-

Ste 200
San Antonio, TX 78232
(210)349-3804 Fax (210)349-8

ast Ste 250 Vista, CA 92081 (760) 734-1708 Fax (760) 734-37

Louisville, KY 40206 (502) 897-9800 Cell (502) 554-257 2584 Sand Hill Point Circle

2584 Sand Hill Point Circl Davenport, FL 33837 (863) 420-1100 Fax (863) 424-1

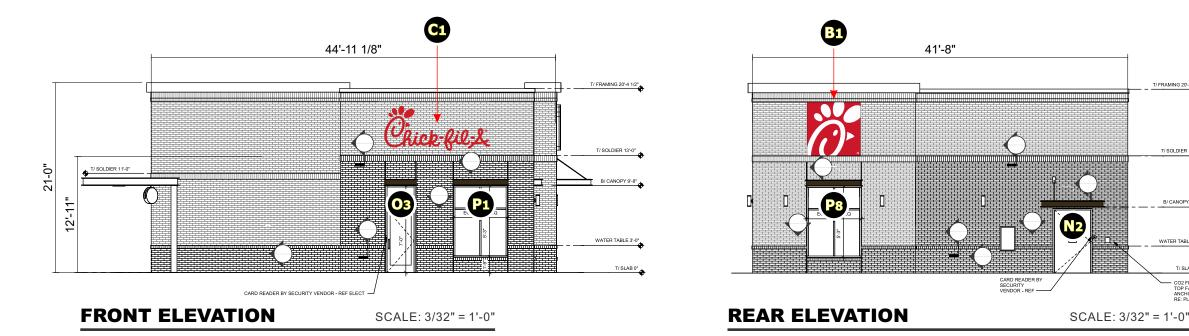
Georgia Dawsonville, GA 30534 (678) 725-8852 Fax (210) 349-872 PO BOX 125 206 Doral Driv Portland, TX 78374 (261) 543-5598 [5x] (261) 643-653

THIS SIGN IS INTENDED TO BE INSTALLED
IN ACCORDANCE WITH ARTICLE 600 OF TI
NATIONAL ELECTRICAL CODE ANDIOR OT
APPLICABLE LOCAL CODES. THIS INCLUI

FINAL ELECTRICAL CONNECTION BY CUSTOMER



Α





DRIVE THRU ELEVATION

SCALE: 3/32" = 1'-0"

0624613AR10

Sheet 6 of 35

#4660

4100 GENERAL DE GAULLE DR NEW ORLEANS, LA.

Acct. Rep. KRISTEN HAMILTON

JULIA ESTRADA

12/20/19

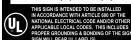
10(11-18-2020)HP: UPDATED SITE PLAN



CHANDLER SIGNS

17319 San Pedro Ave Ste 200 San Antonio, TX 78232 (210)349-3804 Fax (210)349-8:

PO BOX 125 206 Doral Drive Portland, TX 78374 (361) 563-5599 Fax (361) 643-6533










CFA - S/F WALL BLEED SIGN

SCALE: 3/4" = 1'-0"

TWO (2) REQUIRED - MANUFACTURE AND INSTALL

35 SQ. FT.

S/F RETAINERLESS EXTRUDED ALUM. WALL CABINET. WHITE BLEED 3M PANOGRAPHIC III FLEX FACE WITH 3M #3630-53 CARDINAL RED TRANSLUCENT VINYL APPLIED 1ST SURFACE. CABINET TO BE PAINTED GENESIS M SINGLE STAGE (G2-SERIES) RED #48247. INTERNALLY ILLUMINATED 7100K WHITE LED'S.



END VIEW

MANUFACTURIN DAL

0624613AR10

#4660

4100 GENERAL DE GAULLE DR, NEW ORLEANS, LA. Acct. Rep. KRISTEN HAMILTON

Approval/Date

BRIAN HEAD

JULIA ESTRADA 12/20/19

Sheet 7 of 35

(3(03-09-20)JE: ADDED OPT. 2 AND 3 FOR TENANT

R6(09-08-20)JE: UPDATED SITE PLAN. REMOVED ANES MERGE SIGN.

R8(09-30-20)JE: UPDATED SITE PLAN ON AERIAL /IEW. CHANGED INSTALL LOCATION FOR WALL SIGNS AND CHANNEL LETTERS. ADDED GUEST /INYL INSTALL LOCATION TO REAR ELEVATION.

R10(11-18-2020)HP: UPDATED SITE PLAN

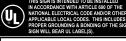
chandlersigns.com



17319 San Pedro Ave Ste 200 San Antonio, TX 78232 (210)349-3804 Fax (210)349-8724 3220 Executive Ridge D

111 Woodstone Place Dawsonville, GA 30534 (678) 725-8852 Fax (210) 349-872

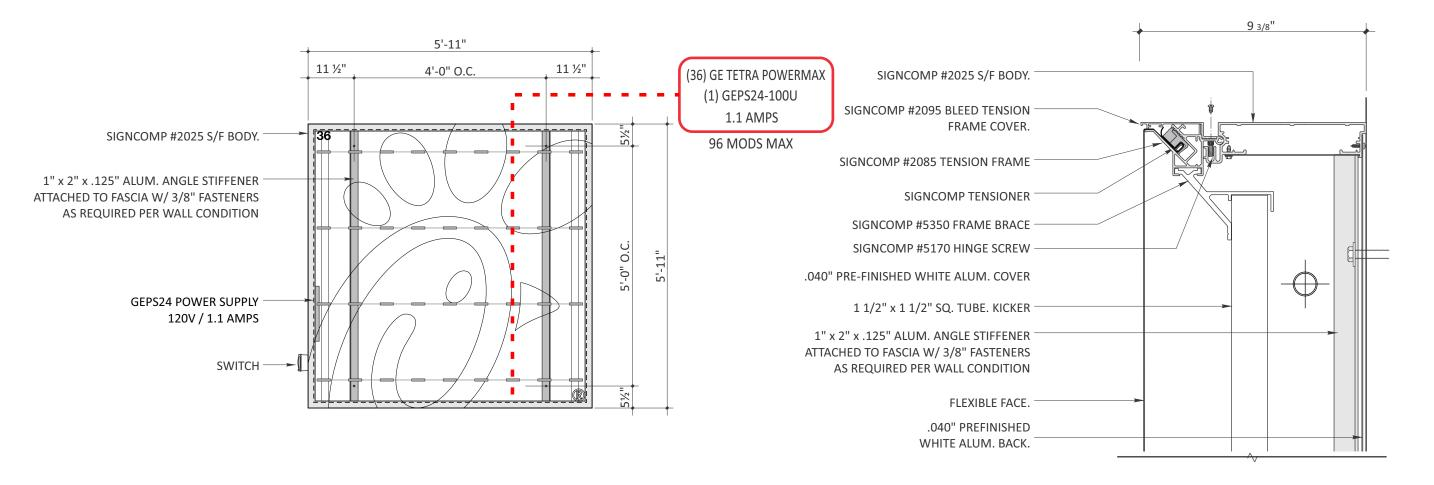
PO BOX 125 206 Doral Drive Portland, TX 78374 (361) 563-5599 Fax (361) 643-6533



FINAL ELECTRICAL CONNECTION BY CUSTOMER



B1, B2



LED DIAGRAM/ FRAMING DETAIL SCALE 1/2"=1'-0"

SECTION DETAIL SCALE 3"=1'

(10) REQUIRED MANUFACTURE AND INSTALL GE TETRA POWER MAX L.E.D. (1.5/ft)
TOTAL MODULES = 36 (24ft) PER CABINET
TOTAL AMPS = 1.1 AMPS EACH
(1) 120v, 20 AMP CIRCUIT REQUIRED
INSTALL PRIMARY PER N.E.C.
U.L. LABEL REQUIRED
INSTALL SIGNAGE PER N.E.C.

Design #

0624613AR10

Sheet 8 of 35

Location

#4660

Address

4100 GENERAL DE GAULLE DR, NEW ORLEANS, LA.

Acct. Rep. KRISTEN HAMILTON Coordinator BRIAN HEAD

Designer JULIA ESTRADA

Date 12/20/19

Approval/Date

Date

Sales
Estimating
Art
Engineering
Landlord

Revision/Date

R1(02-27-20)UE UPDATED SITE PLAN, FLOOR PLAN, AND ELEVATIONS, UPDATED AWNING ART PER PROVIDED SCHEDULE "SUBG CHANGE TO P13 REMOVED 1 SET OF DOOR HOW RIVIL.

R2(03-05-20)UE UPDATED TENANT PANELS TO REVERSE COLORS, MOVED FLAG LOCATION, R3(03-09-20)UE-ADDED OPT. 2 AND 3 FOR TENANT PINELS.

R4(03-10-20)UE UPDATED TENANT PANELS TO REVERSE COLORS, MOVED FLAG LOCATION, R3(03-09-20)UE-ADDED OPT. 2 AND 3 FOR TENANT PINELS.

R4(03-10-20)UE UPDATED SITE PLAN REMOVED LANCES MERGE SIGN. ADDED TENANT POPT. SIGN. ADDED 24D DEPDA. SIGN. RELETTERED ACCORDINGLY (09-24-20)UE: CORRECTED LEGEND AND SITE PLAN ON PG 2. SHOW 2ND CON SIGN.

R8(09-09-20)UE-UPDATED SITE PLAN ON AERIAL VIEW CHANGED INSTALL LOCATION FOR WALL SIGNS AND CHANGE LETTERS. ADDED GUIEST VINYL INSTALL LOCATION FOR WALL SIGNS AND CHANGE LETTERS. ADDED GUIEST VINYL INSTALL LOCATION FOR WALL SIGNS AND CHANGE LETTERS. ADDED GUIEST VINYL INSTALL LOCATION FOR RALL SIGNS AND CHANGE LETTERS. ADDED GUIEST VINYL INSTALL LOCATION FOR RALL SIGNS AND CHANGE LETTERS. ADDED GUIEST VINYL INSTALL LOCATION TO REAR ELEVATION.

chandlersigns.com



10(11-18-2020)HP: UPDATED SITE PLAN

This drawing is the property of Chandler Signs, LLC and allrights to its use for the reproduction are reserved by Chandler Signs, LLC.

National 14201 Sovereign Road #10: Fort Worth, TX, 76155 Headquarters (214)902-2006 saz(214)902-2006 saz(214

PO BOX 125 206 Doral Drive
Portland, TX 78374
(361) 563-5599 Fax (361) 643-6533

THIS SIGN IS INTENDED TO BE INSTALLED
IN ACCORDANCE WITH ASTICL 6 600 DETAILS

THIS SIGN IS INTENDED TO BE INSTALLED IN ACCORDANCE WITH ARTICLE 600 OF THE MATIONAL ELECTRICAL CODE ANDIOR OTHER APPLICABLE LOCAL CODES. THIS INCLUDES PROPER GROUNDING & BONDING OF THE SIGN SIGN WILL BEAR UIL ABELIS).

FINAL ELECTRICAL CONNECTION BY CUSTOMER



B1, B2

CFA - PCL 5-0 TWO (2) REQUIRED - MANUFACTURE AND INSTALL

SCALE: 3/4" = 1'-0"

LIVE AREA: 38 SQ. FT. OVERALL AREA: 59 SQ. FT.

SEE SECTION DETAIL

MANUFACTURING DAL

0624613AR10

Sheet 9 of 35

#4660

4100 GENERAL DE GAULLE DR,

NEW ORLEANS, LA. Acct. Rep. KRISTEN HAMILTON
Coordinator BRIAN HEAD

JULIA ESTRADA

12/20/19

(03-09-20)JE: ADDED OPT. 2 AND 3 FOR TENAN

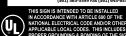
16(09-08-20)JE: UPDATED SITE PLAN. REMOVED ANES MERGE SIGN.

8(09-30-20)JE: UPDATED SITE PLAN ON AERIAL IEW. CHANGED INSTALL LOCATION FOR WALL IGNS AND CHANNEL LETTERS. ADDED GUEST INYL INSTALL LOCATION TO REAR ELEVATION.

R10(11-18-2020)HP: UPDATED SITE PLAN

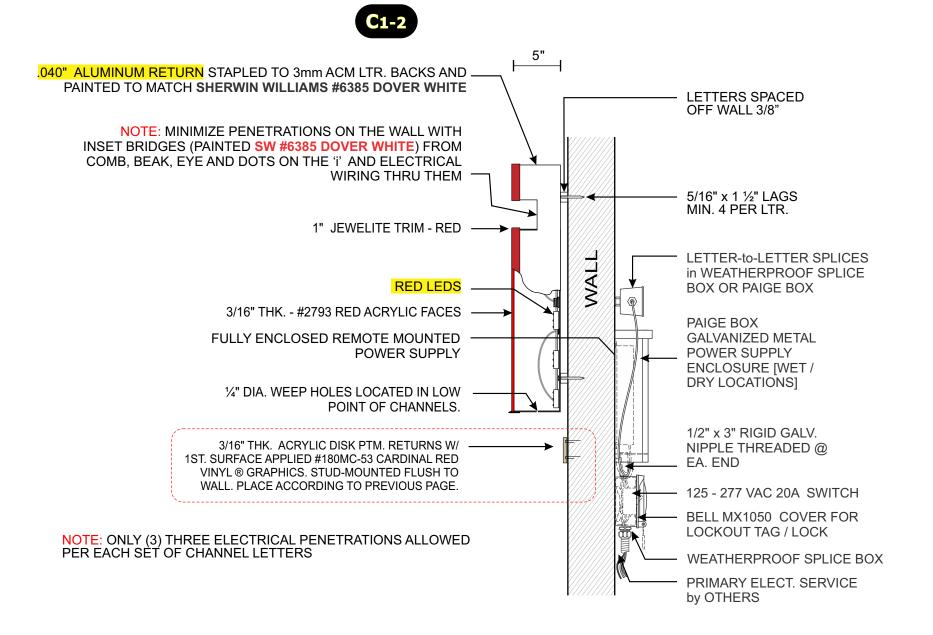
chandlersigns.com











NOT TO SCALE

RETURN AND BRIDGE PAINT COLOR - SW #6385 DOVER WHITE

CFA - PCL

Sheet 10 of 35 Location #4660 4100 GENERAL DE GAULLE DR NEW ORLEANS, LA. Acct. Rep. KRISTEN HAMILTON JULIA ESTRADA 12/20/19 Approval/Date 03-09-20)JE: ADDED OPT. 2 AND 3 FOR TENAN (09-08-20)JE: UPDATED SITE PLAN. REMOVED NES MERGE SIGN. 10(11-18-2020)HP: UPDATED SITE PLAN chandlersigns.com SIGNS

0624613AR10

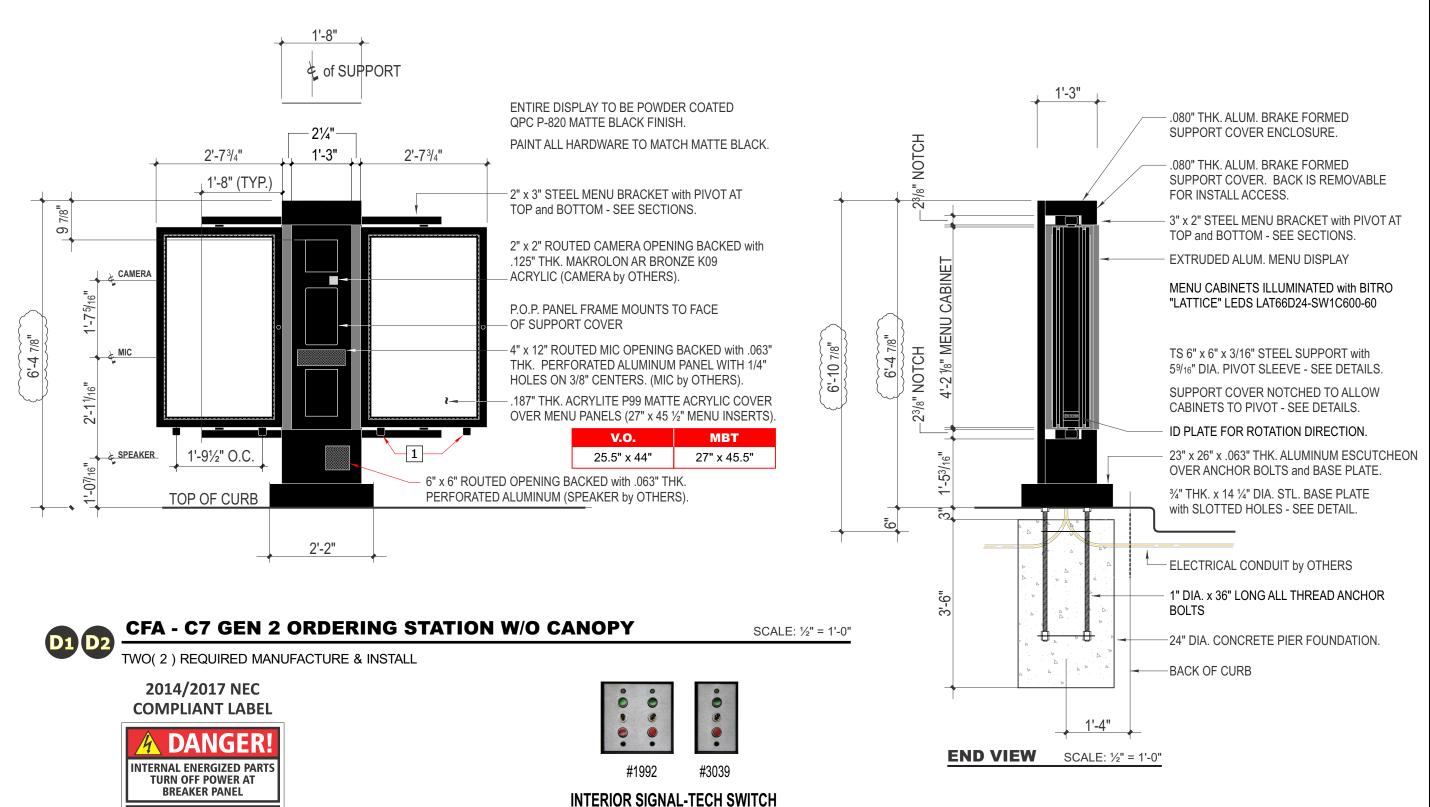
CHANDLER

	andler Signs, LLC.
National Headquarters	14201 Sovereign Road #: Fort Worth, TX 76155 (214)902-2000 Fax(214)902-20
San Antonio	17319 San Pedro Ave Ste 200 San Antonio, TX 78232 (210)349-3804 Fax (210)349-8
West Coast	3220 Executive Ridge Dr Ste 250 Vista, CA 92081 (760) 734-1708 Fax (760) 734-3
Northeast US	2301 River Road Ste 201

PO BOX 125 206 Doral Drive Portland, TX 78374 (361) 563-5599 Fax (361) 643-6533







DAL - MANUFACTURING

C7 GENERATION 2

POWER SOURCE FOUND **FLOOR**

BREAKER PANEL

BREAKER #

WARNING LABEL/

BREAKER LOCATION

0624613AR10 Sheet 11 of 35

#4660

4100 GENERAL DE GAULLE DR NEW ORLEANS, LA.

Acct. Rep. KRISTEN HAMILTON

JULIA ESTRADA

12/20/19

Approval/Date

Engineering

03-09-20)JE: ADDED OPT. 2 AND 3 FOR TENAN

9-08-20)JE: UPDATED SITE PLAN. REMOVED S MERGE SIGN

8(09-30-20)JE: UPDATED SITE PLAN ON AERIAI EW. CHANGED INSTALL LOCATION FOR WALL GNS AND CHANNEL LETTERS. ADDED GUEST NYL INSTALL LOCATION TO REAR ELEVATION

10(11-18-2020)HP: UPDATED SITE PLAN

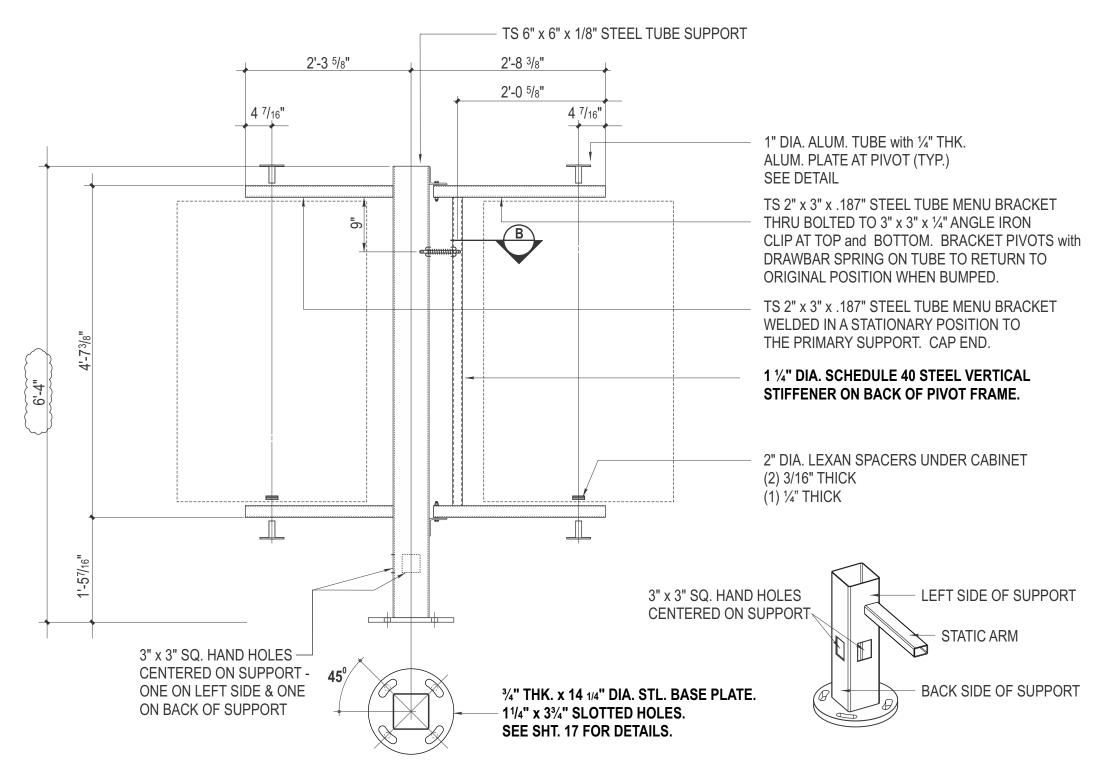
chandlersigns.com



PO BOX 125 206 Doral Driv Portland, TX 78374 (361) 563-5599 Fax (361) 643-653





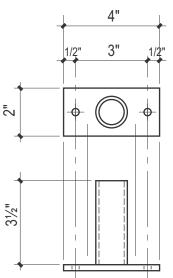


SUPPORT STEEL DETAIL

(1) AS SHOWN PER STATION (2) REQUIRED TOTAL

³/₄" = 1'-0"

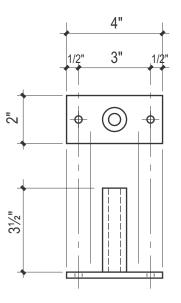
HAND HOLES DETAIL NO SCALE



TOP PIVOT TUBE DETAIL SCALE 3"=1"

(2) REQUIRED

1" DIA. SCHEDULE 40 ALUM. TUBE WELDED TO 1/4" THK. ALUM. PLATE. ATTACH TO BRACKET ARM with (2) THREAD-CUTTING SCREWS.



TOP / BOTTOM PIVOT TUBE DETAIL

SCALE: 3" = 1'-0"

(4) REQUIRED PER STATION (8) TOTAL

1" DIA. x .250" ALUM. TUBE WELDED TO 1/4" THK. ALUM. PLATE. ATTACH TO BRACKET ARM with (2) THREAD-CUTTING SCREWS.

1/2"

Revision/Date

1(02-27-20)JE: UPDATED SITE PLAN, FLOOR PLAI ND ELEVATIONS. UPDATED AWNING ART PER ROVIDED SCHEDULE. "BLDG CHANGE TO P13. EMOVED 1 SET OF PCL'S & ADDED 1 SET OF OOR HOUR VINYL.

0624613AR10 Sheet 12 of 35

#4660

4100 GENERAL DE GAULLE DR NEW ORLEANS, LA.

Acct. Rep. KRISTEN HAMILTON

Approval/Date

JULIA ESTRADA

12/20/19

VERSE COLORS. MOVED FLAG LOCATION.

03-10-20)JE: REMOVED TENANT OPTIONS 2 & 3.

(02.16.20) IF: CHANGED DOOR VINTL

(09-08-20)JE: UPDATED SITE PLAN. REMOVED NES MERGE SIGN.

REMOVED 'WATCH FOR VEHICLES' SIGN. ADDED 2ND PED-X SIGN. RE-LETTERED ACCORDINGLY

IN PG 2. SHOW 2ND ICON SIGN. 88(09-30-20)JE: UPDATED SITE PLAN ON AERIAL NEW CHANGED INSTALL LOCATION FOR WALL

9(10/05/2020)HP: DELETED REAR ELEVATIO INYL, UPDATED DOT RADIUS, CORRECTED

R10(11-18-2020)HP: UPDATED SITE PLAN

chandlersigns.com



National 14201 Sovereign Road #1 Headquarters Fort Worth, 17 76155 [214]902-2000 Fax(214)902-200 San Antonio San Antonio, 17319 San Pedro Ave Ste 200 San Antonio, 17 7823 [20]943-9804 Fax (210)949-97 3220 Executive Ridge Dr Sto 250.

/est Coast Ste 250 Vista, CA 92081 (760) 734-1708 Fax (760) 734-3 2301 River Road Ste 201

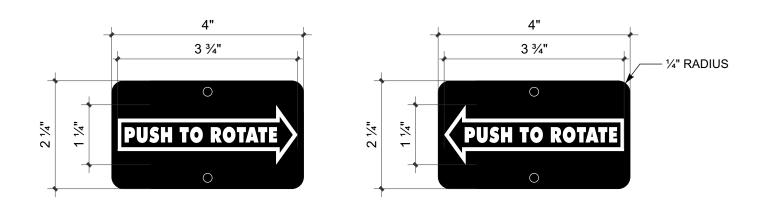
Louisville, KY 4020 (502) 897-9800 Cell (50 2584 Sand Hill Poin Davenport, FL 338. (863) 420-1100 Fax (86

| 111 Woodstone Place | Dawsonville, GA 30534 (678) 725-8852 Fax (210) 349-

PO BOX 125 206 Doral Driv Portland, TX 78374 (361) 563-5599 Fax (361) 643-653 THIS SIGN IS INTENDED TO BE INSTALLED IN ACCORDANCE WITH ARTICLE 600 OF THE

FINAL ELECTRICAL CONNECTION BY CUSTOMER





DIRECTION ETCHED PLATES

SCALE: 6" = 1'-0"

FOUR (4) PER ORDERING STATION REQUIRED [TWO PER CABINET]

ETCHED ALUMINUM PLATES WITH BLACK BACKGROUND. ETCHED COPY WITH ARROW. SECURED AT EACH END OF CABINET WITH POP RIVETS.



CHANDLER SIGNS ETCHED PLATE

SCALE: 6" = 1'-0"

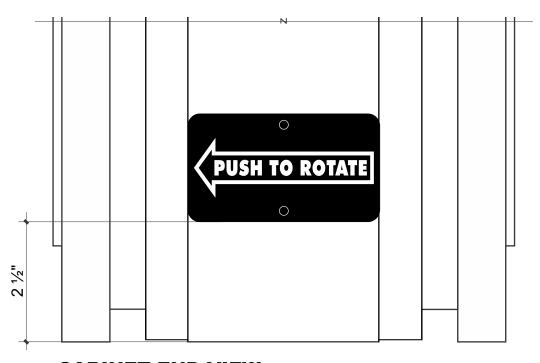
ONE (1) PER ORDERING STATION REQUIRED

ETCHED ALUMINUM PLATES WITH BLACK BACKGROUND. ETCHED COPY. SECURED AT EACH END OF CABINET WITH POP RIVETS AT SWITCH LOCATION.

PLACEMENT OF 4" PLAQUE (NOT VISIBLE TO DT TRAFFIC)







CABINET END VIEW

SCALE: 6" = 1'-0"

Design #

0624613AR10

Sheet 13 of 35

#4660

Address

4100 GENERAL DE GAULLE DR NEW ORLEANS, LA.

Acct. Rep. KRISTEN HAMILTON

Coordinator BINANTIE

12/20/19
Approval/Date

JULIA ESTRADA

Date
Sales
Estimating
Art

Revision/Date

02-27-20)JE: UPDATED SITE PLAN, FLOOR PLAN, DELEVATIONS, UPDATED AWNING ART PER DVIDED SCHEDULE. 'BLDG CHANGE TO P13. JOVED 1 SET OF PCL'S & ADDED 1 SET OF DR HOUR VINYL.

VERSE COLORS. MOVED FLAG LOCATION.

PANELS.

102 16 20) IF, CHANCED DOOR VINVE I AVOID

R6(09-08-20)JE: UPDATED SITE PLAN. REMOVED

REMOVED WATCH FOR VEHICLES' SIGN. ADDED

(09-24-20).IF: CORRECTED LEGEND AND SITE PLAN

8(09-30-20)JE: UPDATED SITE PLAN ON AERIAL IEW. CHANGED INSTALL LOCATION FOR WALL IGNS AND CHANNEL LETTERS. ADDED GUEST INVINICAL LOCATION TO BEAD BLISTATION

9(10/05/2020)HP: DELETED REAR ELEVATIO INYL, UPDATED DOT RADIUS, CORRECTED

R10(11-18-2020)HP: UPDATED SITE PLAN

chandlersigns.com



drawing is the property of Chandler Signs, LLC I rights to its use for the reproduction are reserve by Chandler Signs, LLC. ional 14201 Sovereign Road #10 dquarters (214902-2008 #247(41902-2008)

Antonio Ste 200
San Antonio, TX 78232
(210)349-3804 Fax (210)349-872
3220 Executive Ridge Dr
Ste 250

Coast Vista, CA 92081 (760) 734-1708 Fax (760) 734-3

heast US | Louisville, KY 40206 | (502) 897-9800 Cell (502) 554-25 | 2584 Sand Hill Point Circle

(883) 420-1100 Fax (863) 424-116

111 Woodstone Place

Georgia

Dawsonville, GA 30534

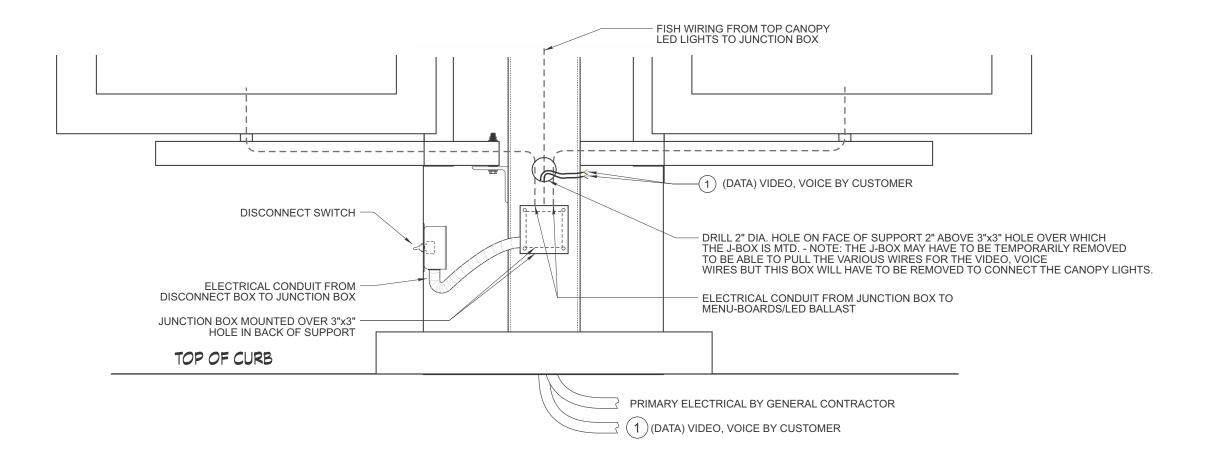
(529) 275 692 764 (210) 426 927

FOR BOX 125 266 Doral Driv Portland, TX 78374 (361) 563-5599 Fax (361) 643-653

IN ACCORDANCE WITH ARTICLE 600 OF THE NATIONAL ELECTRICAL CODE AND/OR OTHER APPLICABLE LOCAL CODES. THIS INCLUDES PROPER GROUNDING & BONDING OF THE SIG SIGN WILL BEAR UL LABEL(S).

FINAL ELECTRICAL CONNECTION BY CUSTOMER





C-7 w/ CANOPY

ELECTRICAL CONNECTION DETAILS (VIEW FROM REAR)

SCALE: 11/2" = 1'-0"

0624613AR10 Sheet 14 of 35 #4660 4100 GENERAL DE GAULLE DR, NEW ORLEANS, LA. Acct. Rep. KRISTEN HAMILTON JULIA ESTRADA Approval/Date Engineering Landlord -27-20)JE: UPDATED SITE PLAN, FLOOR PLAN ELEVATIONS. UPDATED AWNING ART PER (3(03-09-20)JE: ADDED OPT. 2 AND 3 FOR TENANT NANELS. R6(09-08-20)JE: UPDATED SITE PLAN. REMOVED LANES MERGE SIGN. R7(09-23-20)JE: ADDED WALL SIGN TO DT ELEV. REMOVED 'WATCH FOR VEHICLES' SIGN. ADDED 2ND PED-X SIGN. RE-LETTERED ACCORDINGLY R8(09-30-20)JE: UPDATED SITE PLAN ON AERIAL VIEW. CHANGED INSTALL LOCATION FOR WALL SIGNS AND CHANNEL LETTERS. ADDED GUEST VINYL INSTALL LOCATION TO REAR ELEVATION. R10(11-18-2020)HP: UPDATED SITE PLAN chandlersigns.com

BRIAN HEAD

12/20/19



17319 San Pedro Ave Ste 200 San Antonio, TX 78232 (210)349-3804 Fax (210)349-8724 3220 Executive Ridge Dr West Coast

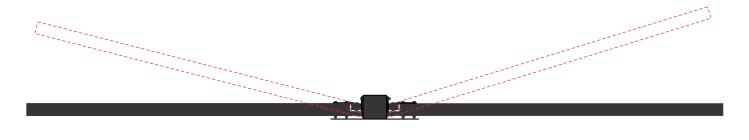
111 Woodstone Place Dawsonville, GA 30534 (678) 725-8852 Fax (210) 349-872

outh Texas PO BOX 125 206 Doral Drive Portland, TX 78374 (361) 563-5599 Fax (361) 643-6533

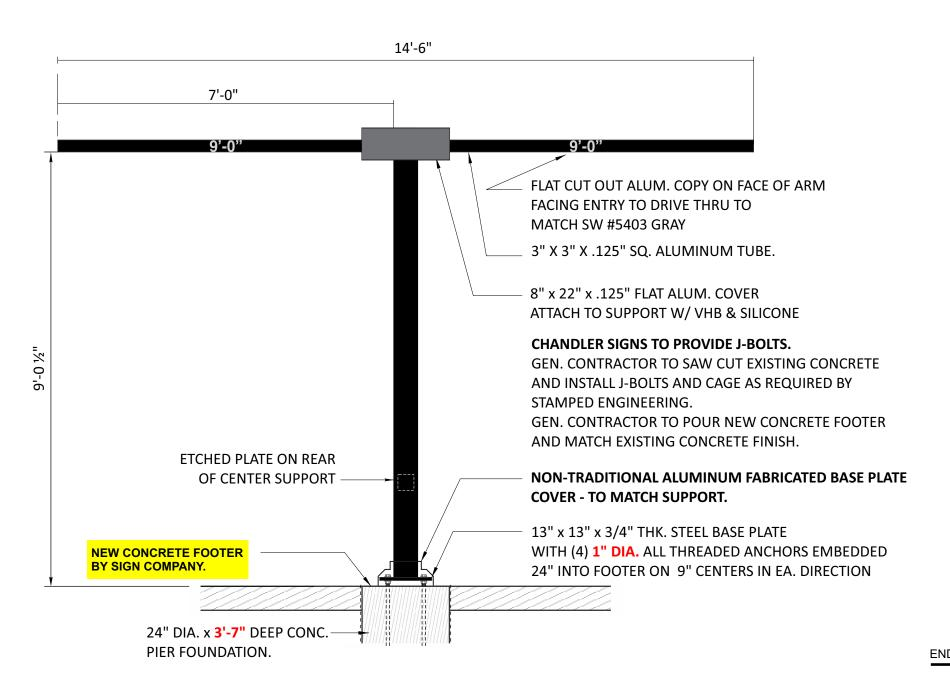


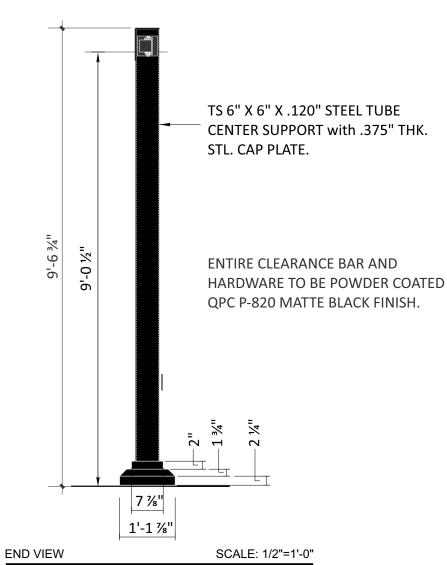
CONNECTION BY CUSTOMER





TOP VIEW







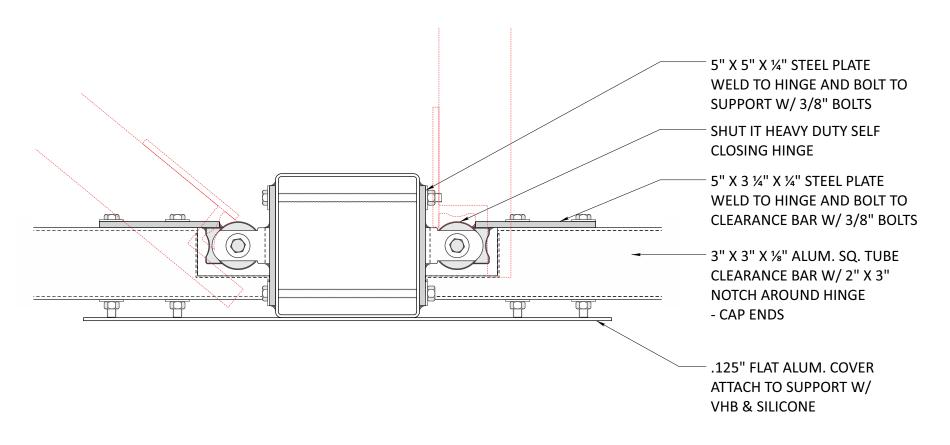


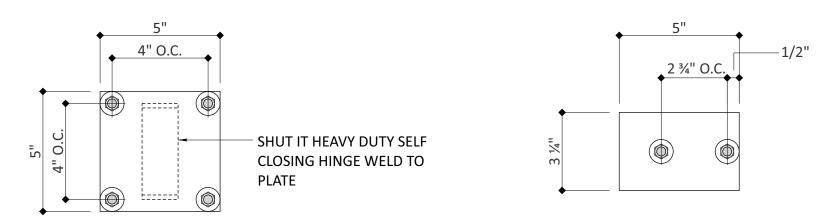
12/20/19

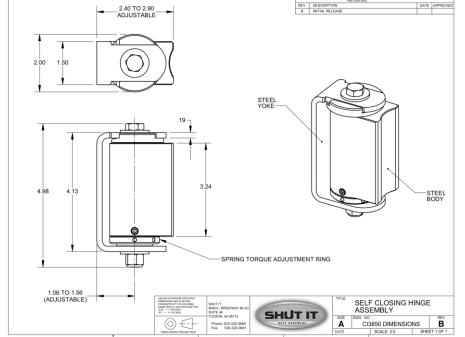












MOUNTING PLATE DETAIL SCALE 3"=1"

(2) REQUIRED 1/4" PLATE W/ 5/16" HOLES FOR 3/8" BOLTS

CLEARANCE BAR PLATE DETAIL SCALE 3"=1'

(2) REQUIRED 1/4" PLATE W/ 5/16" HOLES FOR 3/8" BOLTS Design # 0624613AR10

Sheet 16 of 35

Location

#4660

Address

4100 GENERAL DE GAULLE DR NEW ORLEANS, LA.

Acct. Rep. KRISTEN HAMILTON

Coordinator BRIAN HEAD

esigner JULIA ESTRADA

e 12/20/19

Approval/Date		
Date		
Sales		
Estimating		
Art		
Engineering		

Revision/Date

R1(02-27-20)JE: UPDATED SITE PLAN, FLOOR PLAN AND ELEVATIONS. UPDATED AWNING ART PER PROVIDED SCHEDULE. "BLDG CHANGE TO P13. REMOVED 1 SET OF PCL'S & ADDED 1 SET OF DOOR HOUR VINYL.

R2(03-05-20)JE: UPDATED TENANT PANELS TO REVERSE COLORS. MOVED FLAG LOCATION.

R3(03-09-20)JE: ADDED OPT. 2 AND 3 FOR TENA

R4(03-10-20)JE: REMOVED TENANT OPTIONS 2 & 3.

R5(03-16-20)JE: CHANGED DOOR VINYL LAYOU

R6(09-08-20)JE: UPDATED SITE PLAN. REMOVED LANES MERGE SIGN.

REMOVED WATCH FOR VEHICLES' SIGN. ADDED 2ND PED-X SIGN. RE-LETTERED ACCORDINGLY

ON PG 2. SHOW 2ND ICON SIGN.

(8)(U9-30-2U)JE: UPDATED SITE PLAN ON AERIAL I'IEW. CHANGED INSTALL LOCATION FOR WALL IIGNS AND CHANNEL LETTERS. ADDED GUEST I'NYL INSTALL LOCATION TO REAR ELEVATION.

VINYL, UPDATED DOT RADIUS, CORRECTI

R10(11-18-2020)HP: UPDATED SITE PLAN

chandlersigns.com



and all rights to its use for the reproduction are reserved by Chamider Signs, LLC.

National 14201 Sovereign Road #1 Headquarters (214)92-2006 Fax[214]902-200

17319 San Pedro Ave Ste 200
San Antonio San Antonio, TX 78232

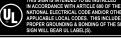
3220 Executive Ridge Do Ste 250
Vista, CA 92081
(760) 734-1708 Fax (760) 734

2301 River Road Ste 201 Louisville, KY 40206 (502) 897-9800 Cell (502) 554

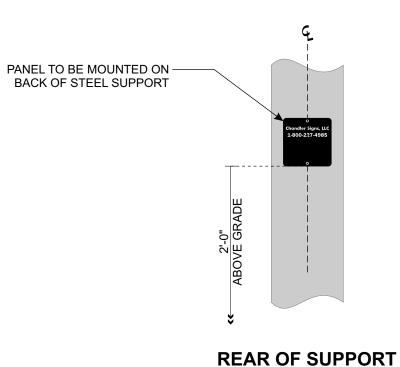
2584 Sand Hill Point Circle Davenport, FL 33837 (863) 420-1100 Fax (863) 424-11

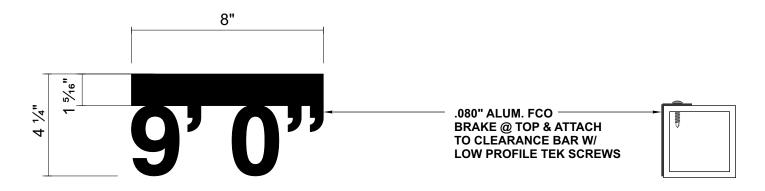
South Texas Portland, TX 78374
(361) 563-5599 Fax (361) 643-6

THIS SIGN IS INTENDED TO BE INSTALLED
IN ACCORDANCE WITH ARTICLE 600 OF THE







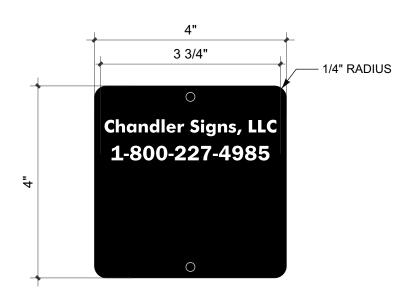


FCO DETAIL

SCALE: 3"=1'-0"

(1) REQUIRED PER BAR

FCOs TO BE SHIPPED LOOSE

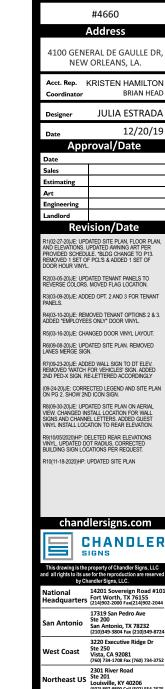


CHANDLER SIGNS ETCHED PLATE

SCALE: 6" = 1'-0"

ONE (1) PER CLEARANCE BAR

ETCHED ALUMINUM PLATES WITH BLACK BACKGROUND. ETCHED COPY.



CHANDLER SIGNS

0624613AR10 Sheet 17 of 35

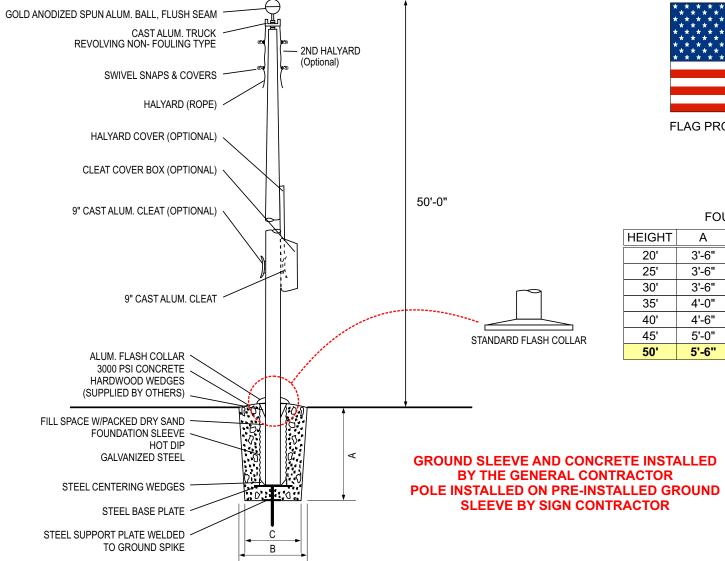
12/20/19

17319 San Pedro Ave Ste 200 San Antonio, TX 78232 (210)349-3804 Fax (210)349-872

PO BOX 125 206 Doral Drive Portland, TX 78374 (361) 563-5599 Fax (361) 643-6533









FLAG PROVIDED BY CSI

FOUNDATION SIZES

HEIGHT	Α	В	С	FLAG SIZE
20'	3'-6"	30"	24"	6'-10'
25'	3'-6"	30"	24"	6'-10'
30'	3'-6"	30"	24"	6'-10'
35'	4'-0"	36"	30"	6'-10'
40'	4'-6"	42"	36"	12'-18'
45'	5'-0"	48"	42"	12'-18'
50'	5'-6"	48"	42"	12'-18'



N.T.S.

ONE (1) REQUIRED - PROVIDE AND INSTALL

0624613AR10

Sheet 18 of 35

#4660

4100 GENERAL DE GAULLE DR, NEW ORLEANS, LA.

Acct. Rep. KRISTEN HAMILTON

JULIA ESTRADA

12/20/19

Approval/Date

R2(03-05-20)JE: UPDATED TENANT PANELS TO REVERSE COLORS. MOVED FLAG LOCATION.

3(03-09-20)JE: ADDED OPT. 2 AND 3 FOR TENANT

R6(09-08-20)JE: UPDATED SITE PLAN. REMOVED ANES MERGE SIGN.

R8(09-30-20)JE: UPDATED SITE PLAN ON AERIAL /IEW. CHANGED INSTALL LOCATION FOR WALL SIGNS AND CHANNEL LETTERS. ADDED GUEST /INYL INSTALL LOCATION TO REAR ELEVATION.

R10(11-18-2020)HP: UPDATED SITE PLAN

chandlersigns.com

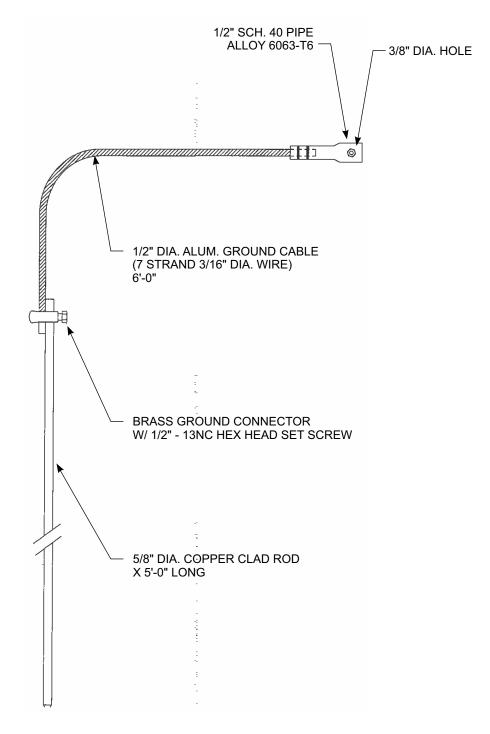


17319 San Pedro Ave

PO BOX 125 206 Doral Drive puth Texas Portland, TX 78374 (361) 563-5599 Fax (361) 643-6533



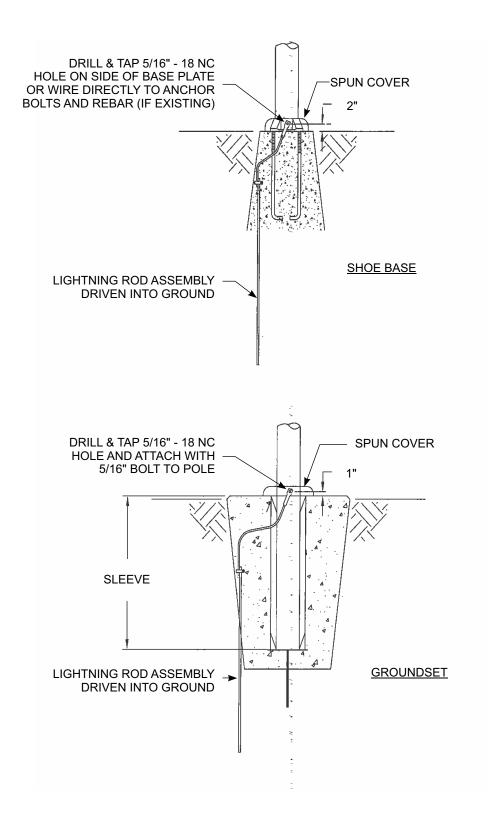




FLAG LIGHTENING KIT

N.T.S.

ONE (1) REQUIRED - PROVIDE AND INSTALL



0624613AR10

Sheet 19 of 35

#4660

4100 GENERAL DE GAULLE DR, NEW ORLEANS, LA.

Acct. Rep. KRISTEN HAMILTON

JULIA ESTRADA

12/20/19

Approval/Date

(03-09-20)JE: ADDED OPT. 2 AND 3 FOR TENAN

06(09-08-20)JE: UPDATED SITE PLAN. REMOVED ANES MERGE SIGN.

3(09-30-20)JE: UPDATED SITE PLAN ON AERIAL EW. CHANGED INSTALL LOCATION FOR WALL GNS AND CHANNEL LETTERS. ADDED GUEST NYL INSTALL LOCATION TO REAR ELEVATION.

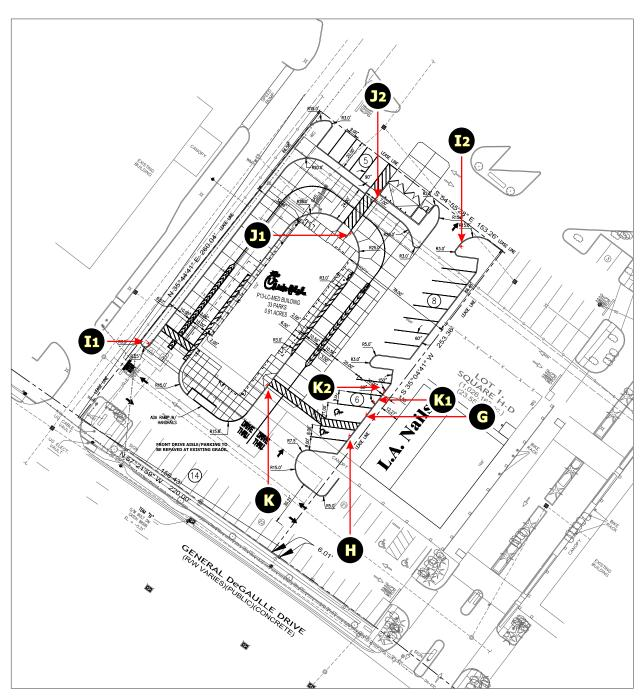
10(11-18-2020)HP: UPDATED SITE PLAN



and all rights to its us	property of Chandler Signs, LLC e for the reproduction are reserved andler Signs, LLC.
National Headquarters	14201 Sovereign Road #101 Fort Worth, TX 76155 (214)902-2000 Fax(214)902-2044
San Antonio	17319 San Pedro Ave Ste 200 San Antonio, TX 78232 (210)349-3804 Fax (210)349-8724
West Coast	3220 Executive Ridge Dr Ste 250 Vista, CA 92081 (760) 734-1708 Fax (760) 734-3752
Northeast US	2301 River Road Ste 201







SITE PLAN 2 SCALE: 1/64" = 1'-0"

NOTE:

FOR LOCATION OF BUILDING SIGNS AND DRIVE-THRU ITEMS; REFER TO SITE PLAN 1 ON PAGE 2. FOR LOCATIONS OF BUILDING AWNINGS; REFER TO SITE PLAN 3 ON PAGE 4 AND PAGE 26.

SIGN I-D LETTER	FACE A	FACE B
G	RESERVED PARKING COMMENT OF THE PARKING COMME	N/A
H	WITH BOLLARD	N/A
11 12	STOP	DO NOT ENTER
J1 J2	Pedestrian Crossing	N/A
K	Watch For Crossing Traffic	N/A
Li	Curbiide Orders	N/A
L ₂	Curbside Orders 2 WITH BOLLARD	N/A

0624613AR10

Sheet 20 of 35

#4660

4100 GENERAL DE GAULLE DR, NEW ORLEANS, LA.

Acct. Rep. KRISTEN HAMILTON

JULIA ESTRADA

12/20/19

Approval/Date

(3(03-09-20)JE: ADDED OPT. 2 AND 3 FOR TENANT

R6(09-08-20)JE: UPDATED SITE PLAN. REMOVED LANES MERGE SIGN.

R8(09-30-20)JE: UPDATED SITE PLAN ON AERIAL VIEW. CHANGED INSTALL LOCATION FOR WALL SIGNS AND CHANNEL LETTERS. ADDED GUEST VINYL INSTALL LOCATION TO REAR ELEVATION.

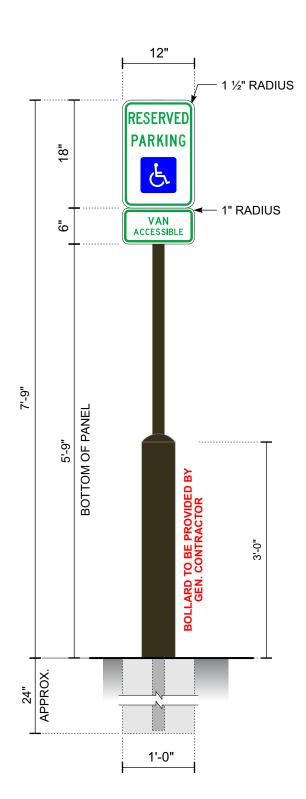
R10(11-18-2020)HP: UPDATED SITE PLAN

chandlersigns.com









BOLLARD MOUNTED HANDICAP SIGNS

SPECIFICATIONS

SIGN PANELS

.080 ALUMINUM WITH BACKS PAINTED MATTHEWS #74155 DARK BRONZE, SEMI-GLOSS AND MUTCD VINYL GRAPHICS APPLIED 1ST SURFACE.

SIGN PANELS ARE TO BE SECURED TO SIGN POST WITH NUTS AND BOLTS PAINTED TO MATCH VINYL BACKGROUND

SIGN POST

2" x 2" ALUMINUM SQ. TUBE, CAPPED ON TOP, PAINTED MATTHEWS #74155 DARK BRONZE, SEMI-GLOSS.

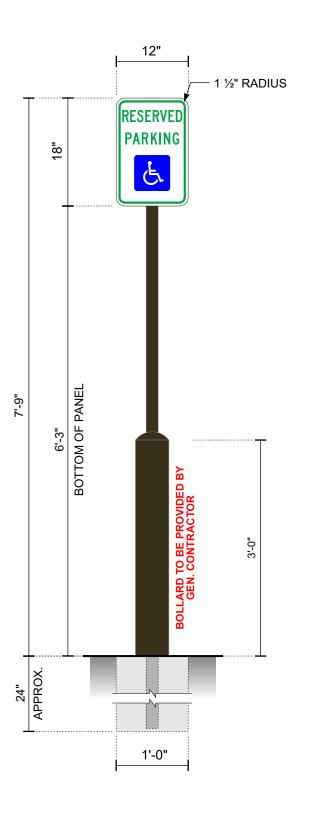
BOLLARD - TO BE PROVIDED BY GEN.CONTRACTOR

5 9/16" O.D. x .280 WALL THICKNESS STEEL PIPE.

BOLLARD AND CONCRETE TOP TO BE PAINTED MATTHEWS #74155 DARK BRONZE, SEMI-GLOSS. INSTALLER TO PROVIDE PAINT.

IF SIGN IS LOCATED ON SIDEWALK, THEN IT IS THE RESPONSIBILITY OF THE GENERAL CONTRACTOR TO INSTALL A PVC SLEEVE INTO THE CONCRETE WHEN THE SIDEWALK IS POURED PRIOR TO INSTALLATION OF THE SIGN.

DAL - MANUFACTURING **MUTCD PANEL - UPPERCASE**



2 SQ. FT.

CFA - S/F HC SIGN

ONE (1) REQUIRED - MANUFACTURE AND INSTALL

SCALE: 3/4" = 1'-0"

1.5 SQ. FT.



0624613AR10

#4660

4100 GENERAL DE GAULLE DR

NEW ORLEANS, LA.

Acct. Rep. KRISTEN HAMILTON

Approval/Date

(03-09-20)JE: ADDED OPT. 2 AND 3 FOR TENAN

6(09-08-20)JE: UPDATED SITE PLAN. REMOVED WES MERGE SIGN.

3(09-30-20)JE: UPDATED SITE PLAN ON AERIAL EW. CHANGED INSTALL LOCATION FOR WALL GNS AND CHANNEL LETTERS. ADDED GUEST NYL INSTALL LOCATION TO REAR ELEVATION.

10(11-18-2020)HP: UPDATED SITE PLAN

chandlersigns.com

SIGNS

CHANDLER

17319 San Pedro Ave

111 Woodstone Place Dawsonville, GA 30534 (678) 725-8852 Fax (210) 349-87

JULIA ESTRADA

12/20/19

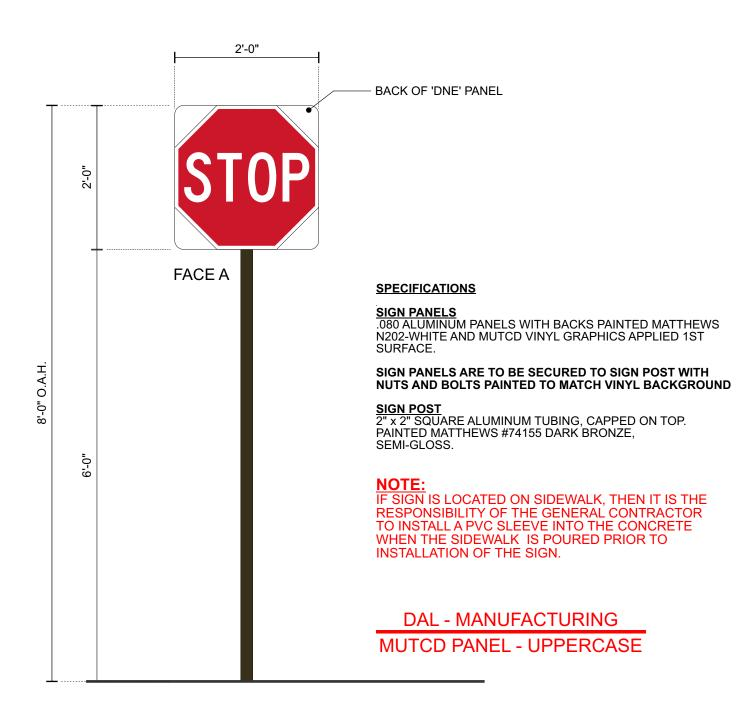
Sheet 21 of 35

FINAL ELECTRICAL **CONNECTION BY CUSTOMER**



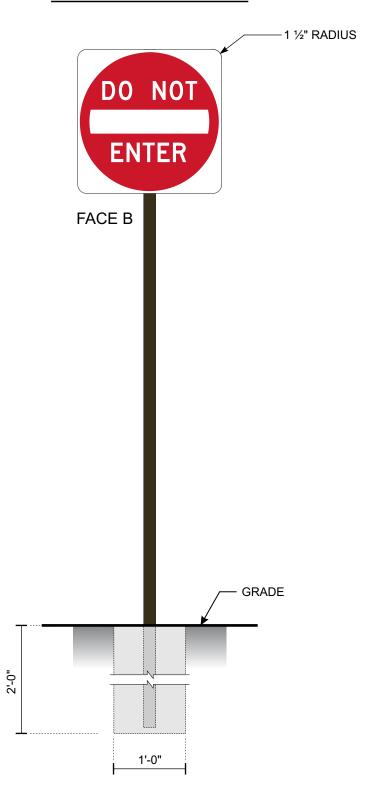
G, H

CFA - S/F HCVA SIGN SCALE: 3/4" = 1'-0" ONE (1) REQUIRED - MANUFACTURE AND INSTALL



TWO (2) REQUIRED - MANUFACTURE AND INSTALL SCALE: 3/4" = 1'-0" 4 SQ. FT.

TOP VIEW SCALE: 3/4" = 1'-0"



0624613AR10

Sheet 22 of 35 Location

#4660

Address

4100 GENERAL DE GAULLE DR, NEW ORLEANS, LA.

Acct. Rep. KRISTEN HAMILTON

JULIA ESTRADA

12/20/19

Approval/Date

3(03-09-20)JE: ADDED OPT. 2 AND 3 FOR TENANT

R6(09-08-20)JE: UPDATED SITE PLAN. REMOVED ANES MERGE SIGN.

R8(09-30-20)JE: UPDATED SITE PLAN ON AERIAL /IEW. CHANGED INSTALL LOCATION FOR WALL SIGNS AND CHANNEL LETTERS. ADDED GUEST /INYL INSTALL LOCATION TO REAR ELEVATION.

R10(11-18-2020)HP: UPDATED SITE PLAN

chandlersigns.com



17319 San Pedro Ave Ste 200 San Antonio, TX 78232 (210)349-3804 Fax (210)349-8724

3220 Executive Ridge Dr

111 Woodstone Place Dawsonville, GA 30534 (678) 725-8852 Fax (210) 349-872 PO BOX 125 206 Doral Drive outh Texas Portland, TX 78374 (361) 563-5599 Fax (361) 643-6533

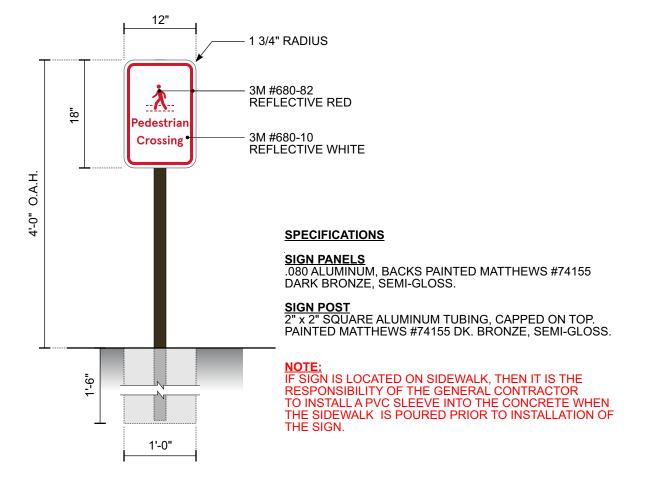


FINAL ELECTRICAL **CONNECTION BY** CUSTOMER



11-2

DAL - MANUFACTURING NEW CFA WAYFINDING PANELS





SCALE: 3/4" = 1'-0"

1.5 SQ. FT.

TEXT: APERCU TITLE CASE BOLD Location

0624613AR10

Sheet 23 of 35

#4660

Address

4100 GENERAL DE GAULLE DR, NEW ORLEANS, LA.

Acct. Rep. KRISTEN HAMILTON

JULIA ESTRADA

12/20/19

Approval/Date Engineering

Landlord

02-27-20)JE: UPDATED SITE PLAN, FLOOR PLAN DELEVATIONS. UPDATED AWNING ART PER

R3(03-09-20)JE: ADDED OPT. 2 AND 3 FOR TENANT PANELS.

R6(09-08-20)JE: UPDATED SITE PLAN. REMOVED LANES MERGE SIGN.

R7(09-23-20)JE: ADDED WALL SIGN TO DT ELEV. REMOVED 'WATCH FOR VEHICLES' SIGN. ADDED 2ND PED-X SIGN. RE-LETTERED ACCORDINGLY

R8(09-30-20)JE: UPDATED SITE PLAN ON AERIAL VIEW. CHANGED INSTALL LOCATION FOR WALL SIGNS AND CHANNEL LETTERS. ADDED GUEST VINYL INSTALL LOCATION TO REAR ELEVATION.

R10(11-18-2020)HP: UPDATED SITE PLAN

chandlersigns.com



17319 San Pedro Ave Ste 200 San Antonio, TX 78232 (210)349-3804 Fax (210)349-8724

3220 Executive Ridge Dr Ste 250 Vista, CA 92081 (760) 734-1708 Fax (760) 734-375 West Coast

2301 River Road Ste 201 Louisville, KY 40206 (502) 897-9800 Cell (502) 5

2584 Sand Hill Point Circle Davenport, FL 33837 (863) 420-1100 Fax (863) 424-116

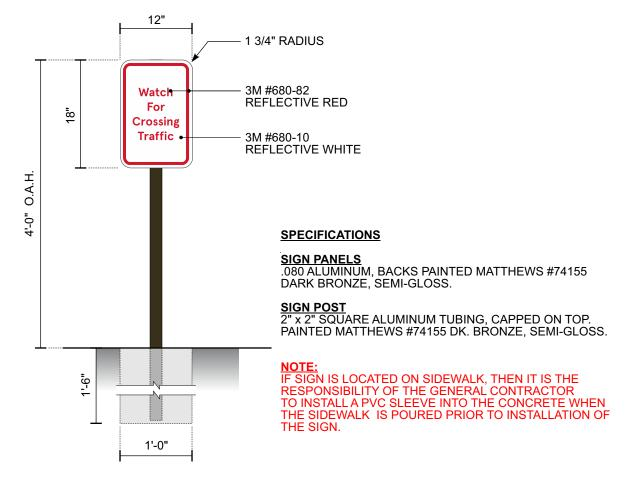
111 Woodstone Place Dawsonville, GA 30534 (678) 725-8852 Fax (210) 349-8724

outh Texas PO BOX 125 206 Doral Drive Portland, TX 78374 (361) 563-5599 Fax (361) 643-6533





DAL - MANUFACTURING NEW CFA WAYFINDING PANELS



CFA - S/F X-ING TRAFFIC

SCALE: 3/4" = 1'-0"

ONE (1) REQUIRED - MANUFACTURE AND INSTALL

1.5 SQ. FT.

0624613AR10

Sheet 24 of 35

Location #4660

Address

4100 GENERAL DE GAULLE DR, NEW ORLEANS, LA.

Acct. Rep. KRISTEN HAMILTON

JULIA ESTRADA

12/20/19

Approval/Date

Engineering

Landlord

2-27-20)JE: UPDATED SITE PLAN, FLOOR PLAN ELEVATIONS. UPDATED AWNING ART PER

R3(03-09-20)JE: ADDED OPT. 2 AND 3 FOR TENANT PANELS.

R6(09-08-20)JE: UPDATED SITE PLAN. REMOVED LANES MERGE SIGN.

R7(09-23-20)JE: ADDED WALL SIGN TO DT ELEV. REMOVED 'WATCH FOR VEHICLES' SIGN. ADDED 2ND PED-X SIGN. RE-LETTERED ACCORDINGLY

R8(09-30-20),JE: UPDATED SITE PLAN ON AERIAL VIEW. CHANGED INSTALL LOCATION FOR WALL SIGNS AND CHANNEL LETTERS. ADDED GUEST VINYL INSTALL LOCATION TO REAR ELEVATION.

R10(11-18-2020)HP: UPDATED SITE PLAN

chandlersigns.com



17319 San Pedro Ave Ste 200 San Antonio, TX 78232 (210)349-3804 Fax (210)349-8724

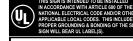
3220 Executive Ridge Dr West Coast

Ste 250 Vista, CA 92081 (760) 734-1708 Fax (760) 734-375

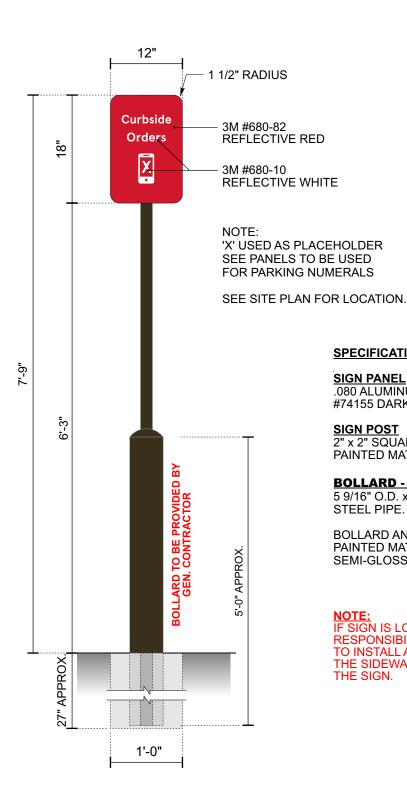
2301 River Road Ste 201 Louisville, KY 40206 (502) 897-9800 Cell (502) 5 2584 Sand Hill Point Circle Davenport, FL 33837 (863) 420-1100 Fax (863) 424-116

111 Woodstone Place Dawsonville, GA 30534 (678) 725-8852 Fax (210) 349-8724

outh Texas PO BOX 125 206 Doral Drive Portland, TX 78374 (361) 563-5599 Fax (361) 643-6533







SPECIFICATIONS

.080 ALUMINUM PANEL, BACK PAINTED MATTHEWS #74155 DARK BRONZE, SEMI-GLOSS.

2" x 2" SQUARE ALUMINUM TUBING, CAPPED ON TOP. PAINTED MATTHEWS #74155 DARK BRONZE, SEMI-GLOSS.

BOLLARD - TO BE PROVIDED BY GEN. CONTRACTOR

5 9/16" O.D. x .280 WALL THICKNESS STEEL PIPE.

BOLLARD AND CONCRETE TOP TO BE PAINTED MATTHEWS #74155 DARK BRONZE. SEMI-GLOSS. INSTALLER TO PROVIDE PAINT

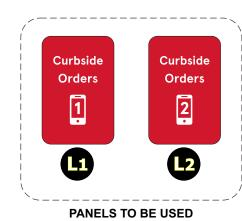
NOTE:
IF SIGN IS LOCATED ON SIDEWALK, THEN IT IS THE RESPONSIBILITY OF THE GENERAL CONTRACTOR TO INSTALL A PVC SLEEVE INTO THE CONCRETE WHEN THE SIDEWALK IS POURED PRIOR TO INSTALLATION OF

CFA - S/F CURBSIDE NUMBERED DELIVERY SIGN

SCALE: 3/4" = 1'-0"

TWO (2) REQUIRED - MANUFACTURE AND INSTALL

1.5 SQ. FT.



0624613AR10

Sheet 25 of 35

Location #4660

Address

4100 GENERAL DE GAULLE DR, NEW ORLEANS, LA.

Acct. Rep. KRISTEN HAMILTON

JULIA ESTRADA

12/20/19

Approval/Date

Engineering Landlord

27-20)JE: UPDATED SITE PLAN, FLOOR PLAN ELEVATIONS. UPDATED AWNING ART PER

3(03-09-20)JE: ADDED OPT. 2 AND 3 FOR TENANT

R6(09-08-20)JE: UPDATED SITE PLAN. REMOVED LANES MERGE SIGN.

R7(09-23-20)JE: ADDED WALL SIGN TO DT ELEV. REMOVED 'WATCH FOR VEHICLES' SIGN. ADDED PND PED-X SIGN. RE-LETTERED ACCORDINGLY

R8(09-30-20)JE: UPDATED SITE PLAN ON AERIAL VIEW. CHANGED INSTALL LOCATION FOR WALL SIGNS AND CHANNEL LETTERS. ADDED GUEST VINYL INSTALL LOCATION TO REAR ELEVATION.

R10(11-18-2020)HP: UPDATED SITE PLAN

chandlersigns.com



17319 San Pedro Ave Ste 200 San Antonio, TX 78232 (210)349-3804 Fax (210)349-8724

3220 Executive Ridge Dr West Coast

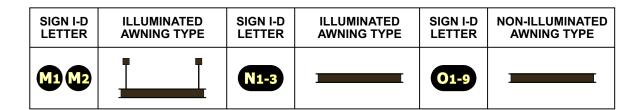
2584 Sand Hill Point Circle Davenport, FL 33837 (863) 420-1100 Fax (863) 424-1160

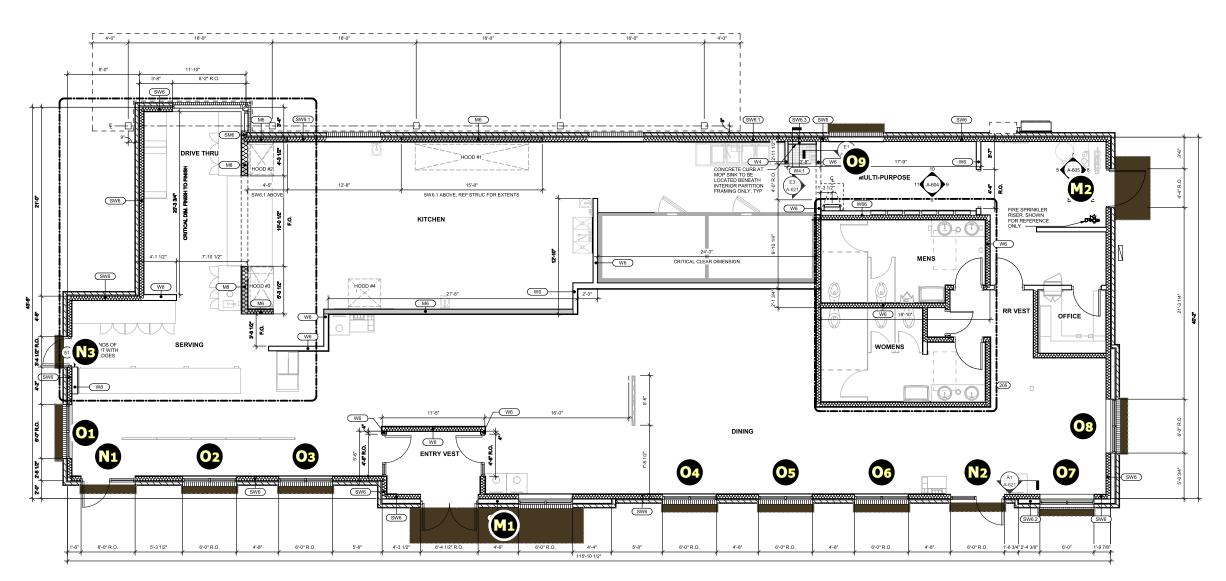
111 Woodstone Place Dawsonville, GA 30534 (678) 725-8852 Fax (210) 349-872

PO BOX 125 206 Doral Drive outh Texas Portland, TX 78374 (361) 563-5599 Fax (361) 643-6533









FLOOR PLAN - P13 LS MED.

SCALE: 3/32" = 1'-0"

NOTE:

FOR LOCATION OF BUILDING SIGNS AND DRIVE-THRU ITEMS; REFER TO SITE PLAN 1 ON PAGE 2. FOR LOCATIONS OF TRAFFIC D.O.T. SIGNS REFER TO SITE PLAN 2 ON PAGE 3 AND PAGE 20.

FOR REFERENCE ONLY

ATTACHED CANOPY SCHEDULE						
Mark	Description	Count		Overall Depth	Tie Back Mounting (Offset From Top)	Integral Lighting
C1-A	Exterior Canopy	1	3'-9"	1'-0"	0"	Yes
C1-C	Exterior Canopy	9	6'-4"	1'-0"	0"	No
C1-K	Exterior Canopy	2	6'-4"	1'-0"	0"	Yes
C4-G	Exterior Canopy	1	7'-1"	4'-0"	2'-4"	Yes
C4-N	Exterior Canopy	1	19'-4"	4'-0"	2'-4"	Yes
Grand total	•	14				

0624613AR10

Sheet 26 of 35

#4660

4100 GENERAL DE GAULLE DR NEW ORLEANS, LA.

Acct. Rep. KRISTEN HAMILTON

JULIA ESTRADA

12/20/19

Approval/Date

Date	
Sales	
Estimating	
Art	
Engineering	

03-09-20)JE: ADDED OPT. 2 AND 3 FOR TENAN

3(09-30-20)JE: UPDATED SITE PLAN ON AERIAL EW. CHANGED INSTALL LOCATION FOR WALL GNS AND CHANNEL LETTERS. ADDED GUEST NYL INSTALL LOCATION TO REAR ELEVATION.

10(11-18-2020)HP: UPDATED SITE PLAN

chandlersigns.com

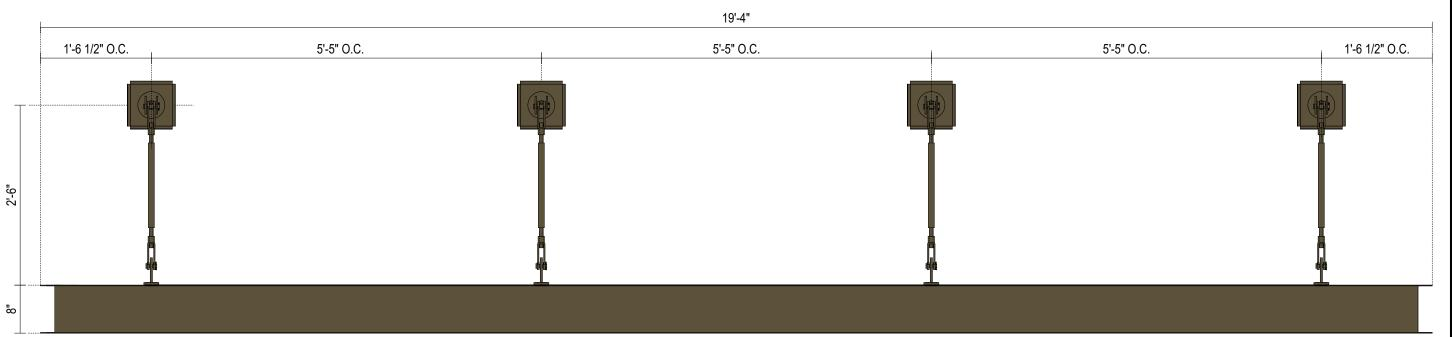


17319 San Pedro Ave Ste 200 San Antonio, TX 78232 (210)349-3804 Fax (210)349

PO BOX 125 206 Doral Drive Portland, TX 78374 (361) 563-5599 Fax (361) 643-6533







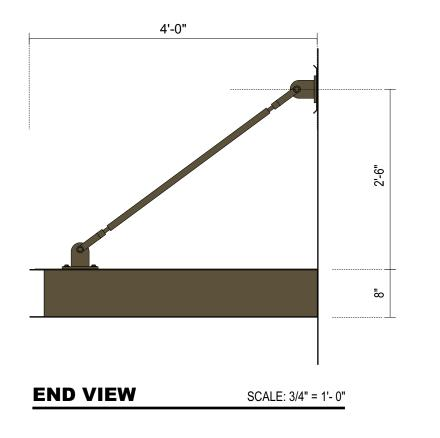
SCALE: 3/4" = 1'- 0"



AWNINGS TO BE PAINTED KYNAR 500 PVDF T6039 DARK BRONZE

NOTE:

BLOCKING FOR AWNING TO BE BY G.C.



0624613AR10

Sheet 27 of 35

#4660

4100 GENERAL DE GAULLE DR, NEW ORLEANS, LA.

Acct. Rep. KRISTEN HAMILTON

JULIA ESTRADA

12/20/19

Approval/Date

(03-09-20)JE: ADDED OPT. 2 AND 3 FOR TENANT

R6(09-08-20)JE: UPDATED SITE PLAN. REMOVED LANES MERGE SIGN.

R8(09-30-20)JE: UPDATED SITE PLAN ON AERIAL /IEW. CHANGED INSTALL LOCATION FOR WALL SIGNS AND CHANNEL LETTERS. ADDED GUEST /INYL INSTALL LOCATION TO REAR ELEVATION.

R10(11-18-2020)HP: UPDATED SITE PLAN

chandlersigns.com



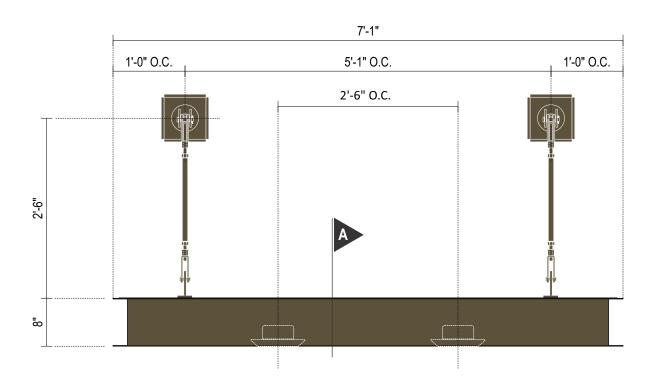
17319 San Pedro Ave Ste 200 San Antonio, TX 78232 (210)349-3804 Fax (210)349-8724

111 Woodstone Place Dawsonville, GA 30534 (678) 725-8852 Fax (210) 349-872

outh Texas PO BOX 125 206 Doral Drive Portland, TX 78374 (361) 563-5599 Fax (361) 643-6533







C-CHANNEL AWNING WITH DOWN LIGHTING

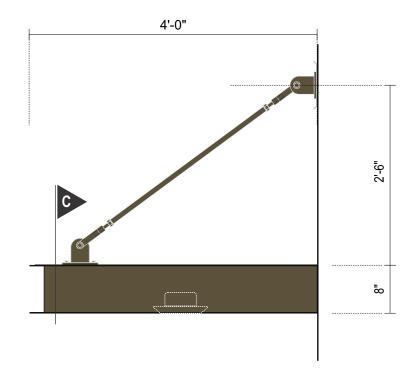
SCALE: 3/4" = 1'- 0"

ONE (1) REQUIRED - MANUFACTURE AND INSTALL

AWNINGS TO BE PAINTED KYNAR 500 PVDF T6039 DARK BRONZE

NOTE:

BLOCKING FOR AWNING TO BE BY G.C.



0624613AR10

Sheet 28 of 35

#4660

4100 GENERAL DE GAULLE DR, NEW ORLEANS, LA.

Acct. Rep. KRISTEN HAMILTON

JULIA ESTRADA

12/20/19

Approval/Date

3(03-09-20)JE: ADDED OPT. 2 AND 3 FOR TENANT

R6(09-08-20)JE: UPDATED SITE PLAN. REMOVED ANES MERGE SIGN.

R8(09-30-20)JE: UPDATED SITE PLAN ON AERIAL VIEW. CHANGED INSTALL LOCATION FOR WALL SIGNS AND CHANNEL LETTERS. ADDED GUEST VINYL INSTALL LOCATION TO REAR ELEVATION.

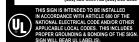
R10(11-18-2020)HP: UPDATED SITE PLAN

chandlersigns.com

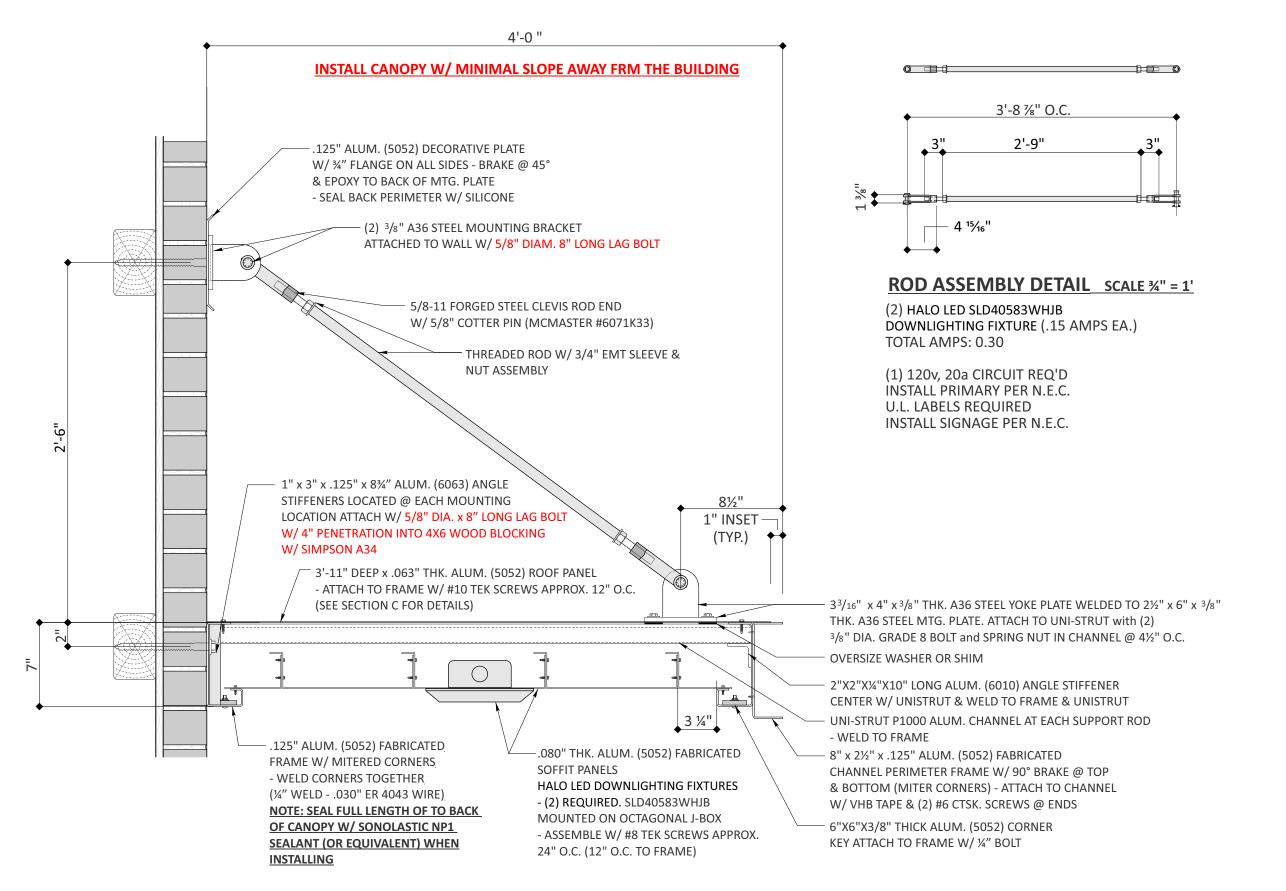


17319 San Pedro Ave Ste 200 San Antonio, TX 78232 (210)349-3804 Fax (210)349-8724

111 Woodstone Place Dawsonville, GA 30534 (678) 725-8852 Fax (210) 349-872 outh Texas PO BOX 125 206 Doral Drive Portland, TX 78374 (361) 563-5599 Fax (361) 643-6533







SECTION (A) DETAIL SCALE 1½" = 1'

0624613AR10

Sheet 29 of 35

#4660

4100 GENERAL DE GAULLE DR

NEW ORLEANS, LA. Acct. Rep. KRISTEN HAMILTON

JULIA ESTRADA

12/20/19

Approval/Date

2(03-05-20)JE: UPDATED TENANT PANELS TO EVERSE COLORS. MOVED FLAG LOCATION.

03-09-20)JE: ADDED OPT. 2 AND 3 FOR TENAN

(09-08-20)JE: UPDATED SITE PLAN. REMOVED NES MERGE SIGN.

09-30-20)JE: UPDATED SITE PLAN ON AERIA

10(11-18-2020)HP: UPDATED SITE PLAN

chandlersigns.com

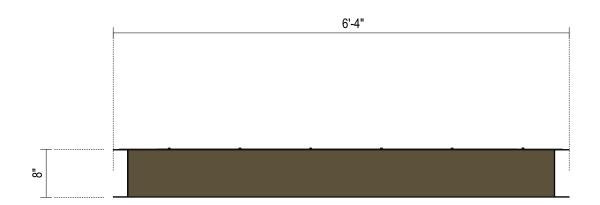


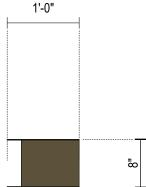
17319 San Pedro Ave

PO BOX 125 206 Doral Driv Portland, TX 78374 (361) 563-5599 Fax (361) 643-653









TWO (2) REQUIRED - MANUFACTURE AND INSTALL C-CHANNEL AWNING - WITH DOWNLIGHTING

AWNINGS TO BE PAINTED KYNAR 500 PVDF T6039 DARK BRONZE

NOTE:

BLOCKING FOR AWNING TO BE BY G.C.

END VIEW

SCALE: 3/4" = 1'- 0"

1'-0"

R8(09-30-20)JE: UPDATED SITE PLAN ON AERIAL VIEW. CHANGED INSTALL LOCATION FOR WALL SIGNS AND CHANNEL LETTERS. ADDED GUEST VINYL INSTALL LOCATION TO REAR ELEVATION. R10(11-18-2020)HP: UPDATED SITE PLAN

R3(03-09-20)JE: ADDED OPT. 2 AND 3 FOR TENANT PANELS.

R6(09-08-20)JE: UPDATED SITE PLAN. REMOVED LANES MERGE SIGN.

0624613AR10 Sheet 30 of 35 Location #4660

4100 GENERAL DE GAULLE DR, NEW ORLEANS, LA. Acct. Rep. KRISTEN HAMILTON

Approval/Date

Engineering Landlord

BRIAN HEAD JULIA ESTRADA 12/20/19

chandlersigns.com



17319 San Pedro Ave Ste 200 San Antonio, TX 78232 (210)349-3804 Fax (210)349-8724

3220 Executive Ridge Dr West Coast

111 Woodstone Place Dawsonville, GA 30534 (678) 725-8852 Fax (210) 349-8724

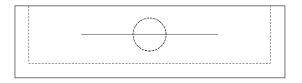
outh Texas PO BOX 125 206 Doral Drive Portland, TX 78374 (361) 563-5599 Fax (361) 643-6533

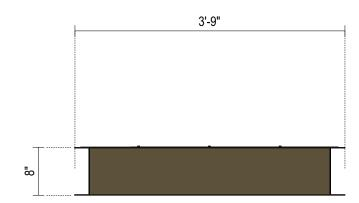


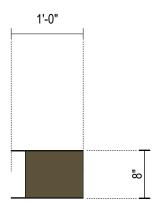
FINAL ELECTRICAL **CONNECTION BY** CUSTOMER



N1-2







C-CHANNEL AWNING - WITH DOWNLIGHTING

SCALE: 3/4" = 1'- 0"

SCALE: 3/4" = 1'- 0"

AWNINGS TO BE PAINTED KYNAR 500 PVDF T6039 DARK BRONZE

NOTE:

BLOCKING FOR AWNING TO BE BY G.C.

ONE (1) REQUIRED - MANUFACTURE AND INSTALL

END VIEW

4100 GENERAL DE GAULLE DR, NEW ORLEANS, LA. Acct. Rep. KRISTEN HAMILTON JULIA ESTRADA

0624613AR10 Sheet 31 of 35 Location #4660

12/20/19

Approval/Date

3(03-09-20)JE: ADDED OPT. 2 AND 3 FOR TENANT ANELS.

R6(09-08-20)JE: UPDATED SITE PLAN. REMOVED LANES MERGE SIGN.

R8(09-30-20)JE: UPDATED SITE PLAN ON AERIAL VIEW. CHANGED INSTALL LOCATION FOR WALL SIGNS AND CHANNEL LETTERS. ADDED GUEST VINYL INSTALL LOCATION TO REAR ELEVATION.

R10(11-18-2020)HP: UPDATED SITE PLAN

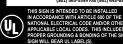
chandlersigns.com



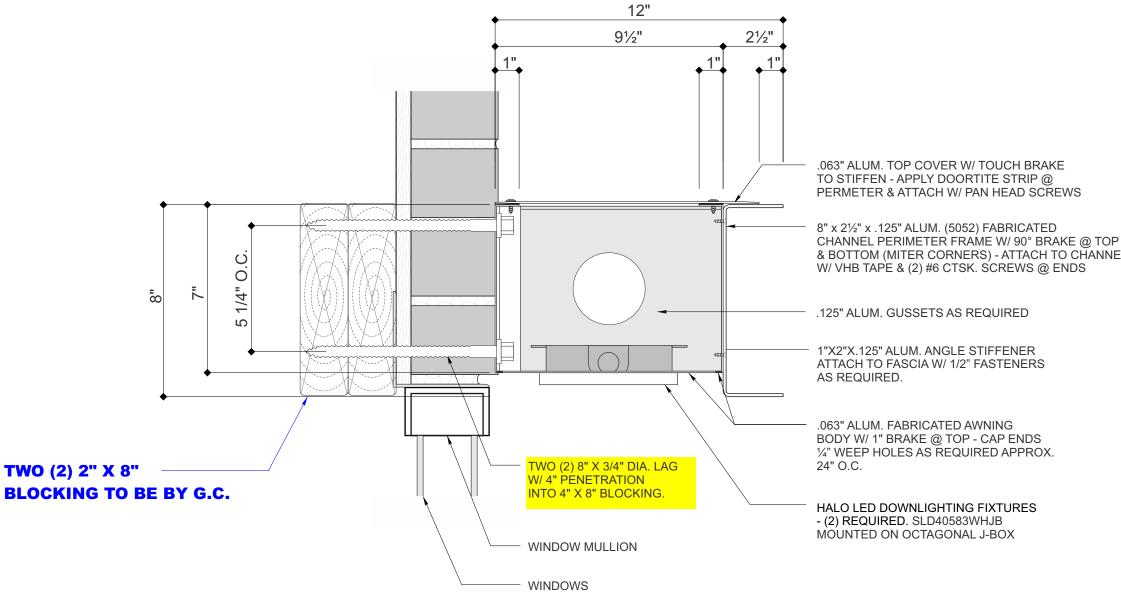
17319 San Pedro Ave Ste 200 San Antonio, TX 78232 (210)349-3804 Fax (210)349-8724

3220 Executive Ridge Dr

111 Woodstone Place Dawsonville, GA 30534 (678) 725-8852 Fax (210) 349-8724 Outh Texas PO BOX 125 206 Doral Drive Portland, TX 78374 (361) 563-5599 Fax (361) 643-6533







SECTION "B" 3" = 1'-0"

AWNINGS AND ALL NECESSARY EXPOSED HARDWARE TO BE **PAINTED KYNAR 500 PVDF T6039 DARK BRONZE**

& BOTTOM (MITER CORNERS) - ATTACH TO CHANNEL

chandlersigns.com

0624613AR10 Sheet 32 of 35 Location #4660

4100 GENERAL DE GAULLE DR, NEW ORLEANS, LA. Acct. Rep. KRISTEN HAMILTON

Approval/Date

-27-20)JE: UPDATED SITE PLAN, FLOOR PLA ELEVATIONS. UPDATED AWNING ART PER

R2(03-05-20)JE: UPDATED TENANT PANELS TO REVERSE COLORS. MOVED FLAG LOCATION.

3(03-09-20)JE: ADDED OPT. 2 AND 3 FOR TENANT ANELS.

R4(03-10-20)JE: REMOVED TENANT OPTIONS 2 & 3. ADDED "EMPLOYEES ONLY" DOOR VINYL.

R6(09-08-20)JE: UPDATED SITE PLAN. REMOVED ANES MERGE SIGN.

R8(09-30-20)JE: UPDATED SITE PLAN ON AERIAL /IEW. CHANGED INSTALL LOCATION FOR WALL SIGNS AND CHANNEL LETTERS. ADDED GUEST /INYL INSTALL LOCATION TO REAR ELEVATION.

R10(11-18-2020)HP: UPDATED SITE PLAN

Engineering Landlord

JULIA ESTRADA 12/20/19



17319 San Pedro Ave Ste 200 San Antonio, TX 78232 (210)349-3804 Fax (210)349-8724 3220 Executive Ridge Dr

Ste 250 Vista, CA 92081 (760) 734-1708 Fax (760) 734-375

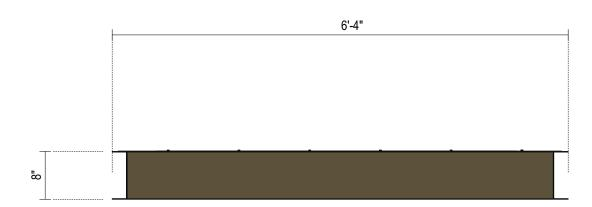
111 Woodstone Place Dawsonville, GA 30534 (678) 725-8852 Fax (210) 349-872 PO BOX 125 206 Doral Drive outh Texas Portland, TX 78374 (361) 563-5599 Fax (361) 643-6533

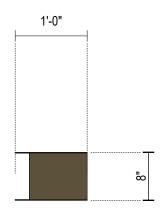


FINAL ELECTRICAL **CONNECTION BY** CUSTOMER



N1-3





C-CHANNEL AWNING - NON-LIT 01-9

NINE (9) REQUIRED - MANUFACTURE AND INSTALL

SCALE: 3/4" = 1'- 0"

SCALE: 3/4" = 1'- 0"

AWNINGS TO BE PAINTED KYNAR 500 PVDF

T6039 DARK BRONZE

NOTE:

BLOCKING FOR AWNING TO BE BY G.C.

END VIEW

Acct. Rep. KRISTEN HAMILTON JULIA ESTRADA Approval/Date Engineering Landlord R3(03-09-20)JE: ADDED OPT. 2 AND 3 FOR TENANT PANELS. R6(09-08-20)JE: UPDATED SITE PLAN. REMOVED LANES MERGE SIGN. R8(09-30-20)JE: UPDATED SITE PLAN ON AERIAL VIEW. CHANGED INSTALL LOCATION FOR WALL SIGNS AND CHANNEL LETTERS. ADDED GUEST VINYL INSTALL LOCATION TO REAR ELEVATION. R10(11-18-2020)HP: UPDATED SITE PLAN West Coast

chandlersigns.com

0624613AR10 Sheet 33 of 35 Location #4660

4100 GENERAL DE GAULLE DR, NEW ORLEANS, LA.

BRIAN HEAD

12/20/19



17319 San Pedro Ave Ste 200 San Antonio, TX 78232 (210)349-3804 Fax (210)349-8724 3220 Executive Ridge Dr

111 Woodstone Place Dawsonville, GA 30534 (678) 725-8852 Fax (210) 349-8724

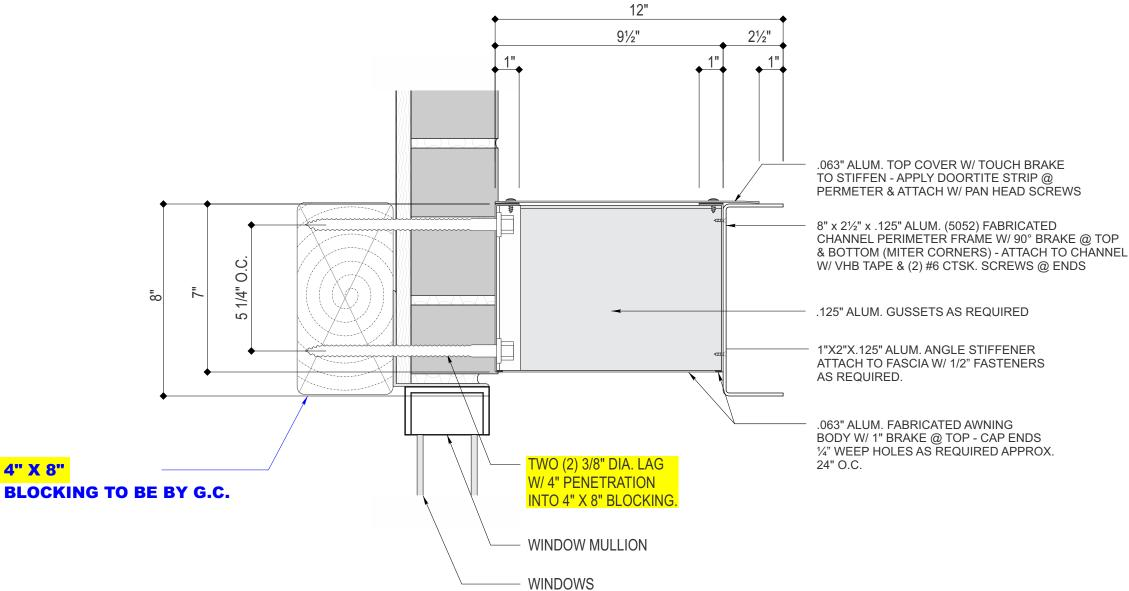
outh Texas PO BOX 125 206 Doral Drive Portland, TX 78374 (361) 563-5599 Fax (361) 643-6533



FINAL ELECTRICAL CONNECTION BY CUSTOMER



01-9



SECTION "C" 3" = 1'-0"

AWNINGS AND ALL NECESSARY EXPOSED HARDWARE TO BE PAINTED KYNAR 500 PVDF T6039 DARK BRONZE

NEW ORLEANS, LA. Acct. Rep. KRISTEN HAMILTON

4100 GENERAL DE GAULLE DR,

0624613AR10 Sheet 34 of 35 Location #4660

JULIA ESTRADA

12/20/19

Approval/Date

Engineering

Landlord

-27-20)JE: UPDATED SITE PLAN, FLOOR PLAN ELEVATIONS. UPDATED AWNING ART PER

3(03-09-20)JE: ADDED OPT. 2 AND 3 FOR TENANT ANELS.

R6(09-08-20)JE: UPDATED SITE PLAN. REMOVED ANES MERGE SIGN.

R8(09-30-20)JE: UPDATED SITE PLAN ON AERIAL VIEW. CHANGED INSTALL LOCATION FOR WALL SIGNS AND CHANNEL LETTERS. ADDED GUEST VINYL INSTALL LOCATION TO REAR ELEVATION.

R10(11-18-2020)HP: UPDATED SITE PLAN

chandlersigns.com



17319 San Pedro Ave Ste 200 San Antonio, TX 78232 (210)349-3804 Fax (210)349-8724

3220 Executive Ridge Dr

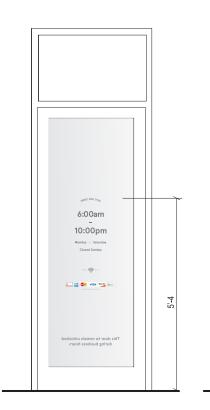
111 Woodstone Place Dawsonville, GA 30534 (678) 725-8852 Fax (210) 349-872 PO BOX 125 206 Doral Drive outh Texas Portland, TX 78374 (361) 563-5599 Fax (361) 643-6533



FINAL ELECTRICAL **CONNECTION BY** CUSTOMER



01-9





3

VINYL NOTE: EXTRA VINYL NUMBERS TO BE INCLUDED ON VINYL SHEET FOR LATER USE OF POSSIBLE HOUR CHANGE.

DOOR ELEVATIONS

SCALE: 3/8" = 1'-0"

VINYL COPY SHOWN IN GRAY FOR VISUAL PURPOSES ONLY

4100

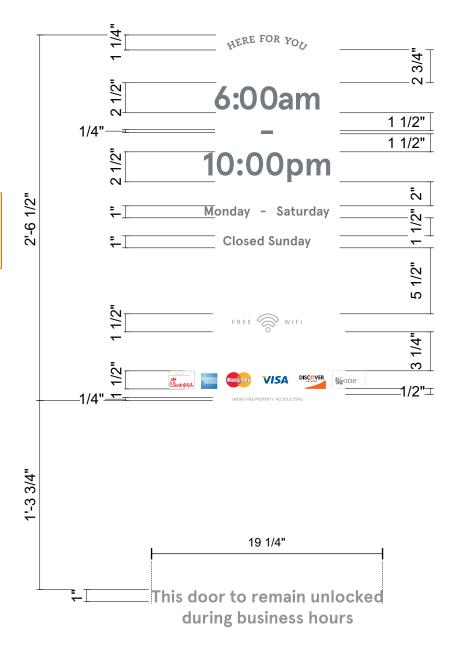
CFA - ADDRESS VYL

SCALE: 1 1/2" = 1'-0"

ONE (1) REQUIRED - MANUFACTURE & INSTALL

COPY TO BE OPAQUE WHITE VINYL, APPLIED 1ST SURFACE. (EXTERIOR OF DOOR)

EACH DIGITAL PRINT LOGO TO BE CUT INDIVIDUALLY





CFA - DOOR VYL

SCALE: 1 1/2" = 1'-0"

TWO (2) REQUIRED - MANUFACTURE & INSTALL

COPY TO BE OPAQUE WHITE VINYL, APPLIED 1ST SURFACE. (EXTERIOR OF DOOR)



EACH DIGITAL PRINT LOGO TO BE CUT INDIVIDUALLY

ADDRESS, COPY AND TWO GRAPHIC LINES TO BE OPAQUE WHITE VINYL, APPLIED 1ST SURFACE TO EXTERIOR OF DOOR.



FINAL ELECTRICAL **CONNECTION BY**

0624613AR10 Sheet 35 of 35

#4660

4100 GENERAL DE GAULLE DR

NEW ORLEANS, LA.

Acct. Rep. KRISTEN HAMILTON

0(11-18-2020)HP: UPDATED SITE PLAN

CHANDLER

PO BOX 125 206 Doral Driv Portland, TX 78374 (361) 563-5599 Fax (361) 643-653

JULIA ESTRADA

12/20/19