MCS. 1691 7/1/59 FRED DIGBY PLAYGROUND

NAMING - Parks & Playgrounds

from Gentilly Oaks

DINAMORE or DINSMORE

Dinamore St.

9411-C.S.-7/3/1894 - Changing name of Dryden St. to

DINKINS STREET CODE 2444

DINKINS STREET MCS 2947 10/16/64

Dedication from Burke and Curran Blvd.

14285-C.C.S.-7/30/1935 - From Burke Ave. to Citrus Canal-

CODE 2450

DIVISION STREET

Closing of, from Fourth t. for its entire length of 127

For Onl. St. voiding folder So. Roman & Fourth Sts.

to Pine St.

14726-C.C.S.-5/2/1938 - Opening & Widening of Dixon St. from Upper Rickerville Line to across Sq. 128 to the intersection of Lower Rickerville Line

14944-C.C.S.-9/12/1939 - Providing for sale of a portion of Dixon St. no longer required for public use.

DIXON STREET

CODE 2455

AN ORDINANCE authorizing the exchange, transfer and dedication of portions of DIXON STREET, etc.

AN ORDINANCE: authorizing the sale at public auction of that portion of DIXON St. adjacent to Square 623, bounded by South Gayoso St.(now closed), Howard Avenue, South Dupre Street and Square 623 in the First Municipal District no longer needed for public purposes.

An ordinance to authorize the transfer to the IC RR Co. certain portions of Dixon St., which are no longer required for street purposes.

DODDS PLACE CODE 2462

DODDS PLACE

1 - 18 --- Tract 96

DODT AVENUE (Ord. 16,538-CCS) 6-28-46

An ordinance to authorize the opening and dedication of Dodt Avenue. The said Dodt Ave. consist of a strip of ground measuring as follows: Beginning at a point on the north right-of-way line of the N.O. Gentilly Highway which point is 31.96ftalong the north right-of-way of N.O.-Gentilly Highway. See ordinance 61.538.

CODE 2467

DODT AVENUE

DOGWOOD DRIVE 5356 MCS 2/11/74 An Ordinance to amend the title and Section One of Ordinance No. 3275 M.C.S. entitled: "An Ordinance to authorize the dedication and acceptance

of DOGWOOD DRIVE.

DOGWOOD DRIVE CODE 2471

DOGWOOD DRIVE 3275 MCS 2/10/66 Dedication in Ardyn Park Sub.

DOGWOOD DRIVE MCS 3145 7/27/65 Dedication from Curran Rd in Meadow Grove Park

395-C.C.-11/20/1852 - Changing names of N. Dorgenois and Magistrate to Dolhonde St.

9411-C.S.-7/3/1894 - Changing name of Dolhonde St. to No. Dorgenois St.

2339 A.S. 10/1/1873 - North of Canal St. to be.
North Dolhonde St.

South Dolhonde St.

9411-C.S.-7/3/1894 - Changing name of So. Dolhonde St. So. Dorgenois St.

2339 A.S. 10/1/1873 - South of Canal St. be called

AN ORDINANCE authorize the dedication and

DOMINIC MAI DRIVE

acceptance of Dominic Mai Drive (Code 2479)

10,969 MCS

01/02/86

DOMINICAN STREET

CODE 2476

DOMINICAN STREET (Formerly Commercial St.)

7000 - 7300 --- Tract 120 7400 - 7900 --- " 125 7742-C.C.S.-2/19/1924 - Commercial St. from Leake Ave. to

Lowerline to Audubon Park Changed to Dominican

Lowerline to Audubon Park Changed to Dominican

AN ORDINANCE to authorize the dedication and acceptance of portions of DOMINIQUE PLACE (Code No.2477)

Street Renaming

from Peters - Fifth Ded

DONALD STREET CODE 2478

DON CARLOS

7742-C.C.S.-2/19/1924 - From Taylor Ave. to Lake Pontchartrain now - formerly Ursuline Ave.

DONNA DRIVE MCS 2464 7/19/62

An ordinance to rename Breazeale Dr. in Dona Villa Subd., 3rd. Dist. to Donna Dr.

DONNA DRIVE CODE 2481

DONNA VILLA ADDITION MCS. 1599 3/25/59

Street Dedication

Brezeale Drive
Rosalia Drive
Grant Street
Hammond Street
Crosswalks

Street Dedication

Chef Menteur Service Rd.
Hickerson Drive
Eunice Drive
Ctirus Drive
Grant St. (portion)
Springwood St. (portion)
Hammond St.

DONNER DRIVE DODE 2485

Dedication from the East line of Utah Street to the west property line of the intersection of the north-south portion of Victory Drive. in Elmwood Sub. section C

DONNER DRIVE 3214 MCS 12/16/65 Dedication from the East property line of

Dedication from the East property line of Cakdale Sub. to the West property line of Utah Street in Elmwood Sub.

Dorchester Street 3642 MCS 10-5-67

Dedication form Joffre Rd. to Sheffield St.

DORCHESTER STREET 3518 MCS 2/6/67 Dedication from New Castle Street to Joffre Rd. in La Kratt Tract

2317-N.C.S.-3/18/1904 - Changed the name of Dorge

2317-N.C.S.-3/18/1904 - Changed the name of Dorgenois St. to Dorgenois Ave. from St. bernard Ave. to Esplanade Ave.

DORGENOIS ST. (South)

9411-C.S.-7/3/1894 - Changing name or So. Dolhonde St. to So. Dorgenois St.

DORGENOIS, SOUTH STREET CODE 2495

7196 MCS

So. DORGENOIS STREET

6/14/80

ANCE authorizing the sale at public auction of a portion of So. Dorgenois Street Area b/b Eup-

hrosine Street, Union Passenger Terminal Property and Square 591, First Municipal District, no longer needed for public purposes.

395-C.C.-11/20/1852 - Changing name to Dolhonde St.

No. Dorgenois St.

Ave. to Marigny St.

Marigny.

9411-C.S.-7/3/1894 - Changing name of Dolhonde St. to

2317-N.C.S.-3/18/1904 - Changed the name to Dorgenois Ave

from St. Bernard Ave. to Esplanade Ave.

12433-C.C.S.-7/29/30 - Closing certain portions of N. Dorgenois St., between Elysian Fields Ave. and

12164-C.C.S.-5/14/1930 - Closing of from Elysian Fields

DORGENOIS, NORTH STREET CODE 2494

AN ORDINANCE authorizing the sale at public auction of a portion of N.DORGENOIS STREET from PRESS ST.to SOUTHERN RAILWAY SYSTEM RIGHT- of-WAY.

An ordinance accepting the extension of No. Dorgenois St. The said No. Dorgenois St. across the Holy Cross Tract, extending from its western, or upper boundary line to its eastern, or lower boundary line, including those portions of saids streets which will be incorporated into the widening of Reynes St. See ordinance 15.821.

DORIAN STREET

(ORD. 18,132)

An Ordinance to authorize the dedication of Dorian Street from Dorothea Street to Babylon Street in Pines Village Subdivision.

DORIAN STREET

CODE 2502

Dedication; LaKratt Subd.

3232 M.C.S. Repeals 3065 M.C.S.

DORIS LANE

Changed to Duke Street

This is a private Street in the La Kratt Trac

at a point on the east property line of Downman Road, a distance of 240.08 Bt. from the interSection of Downman Road and Morrison Road, thence in an easterly direction of 290.10 ft. to a point thence at an angle of 91 degrees, 30 minutes and 0 seconds in a southerly direction 50.02 ft. to to a point, thence at an angle of 88 degrees, 30 minutes and 0 seconds in a westerly direction

290.10 ft. to a point. See ordinance 17.985)

DOROTHEA STREET CODE 2510

(ORD. 18,132)

An Ordinance to authorize the dedication of Dorothea Street from Deanne Street to Foch Road in Pines Village Subdivision.

10/17/63 DORSETT DRIVE MCS 2707

Dedication and Acceptance in Dorsett Park Sub.

Curran Road & Unity Drive

DORSETT DRIVE CODE 2515

May 6, 1965 3083 MCS

and a one-foot strip of ground to be annexed to and

made part of Haney Drive

DORSIERE STREET CODE 2517

9411-C.S. *7/3/1894 - Changing name of Delaronde St. to Douglass St.

4351-C.C.S.-4/24/1917 - Closing of-between Jourdan (or

Remarche) and Charbonnet

8644-C.C.S.-8/12/1925 - Providing for the closing of portions of Douglass St. between Lemanche and Charbonnet in exchange of property







Leter de Public Derrice Dept 1-11

DOUGLASS STREET CODE 2527

DOVE STREET (Ord. 15,093-CCS) 6-21-40

See Lake Vista Subdivision Docket 1940 Dove Street

DOVE STREET CODE 2535

DOCKET # 1940

Authorizing the opening and dedication of from Woodland Highway to Westchester Street.

DOVER PLACE (Ord. 17,805-CCS) 4/21/50

An ordinance to authorize the opening and dedication of Dover Place, located in the Fifth Municipal District of the City of New Orlenas. That certain street designated as Dover Place, being a portion of ground lying between Squares G-8 and H-9 in the Fifth District of the City of N.Orleans, bounded by Aurora Drive. See ordinance 17.805

DOVER PLACE CODE 2540

DOVER STREET MCS. 1587 2/18/59

Street Dedication Huntlee Village, Sec. D

• D

DOWNEY STREET MCS 316 8/27/65 Dedication- From Rhodes Ave to Ma c Arthur Blv

DOWNMAN ROAD

15,263 C.C.S. 3/19/1941 Extension of DOWNMAN ROAD by means of an underpass across the right-of-way of the New Orleans and Northeastern Railroad Company

DOWNS (ORD. 5162-CCS)

(1121)200 000)

e a

Refer to Public Service map - 13-8

DOWNS STREET CODE 2552

DREUX AVE

7742-C.C.S.-2/19/1924 - From Elysian Fields Ave. to Peoples Ave. to be known as Dreux Ave. - formerly St. James Ave.

MAY 23, 1952

DEDICATION AND ACCEPTANCE OF DREUX AVE. FROM THE EAST PROPERTY LINE OF MELIA SUBDIVISION TO THE WEST PROPERTY LINE OF MELIA SUBDIVISION.

MELIA SUBDIVISION

Street Dedication Gentilly Oaks Subd.

DREUX AVENUE (ORD. 18,133) formerly SNOWMAIDEN LANE (ORD. 17,979-CCS)

Gentilly Woods Subdivision

An ordinance to authorize the opening & dedication of Dreux Street First Portion. Commencing

(ORD.17.796-CCS) 2-43

at a p cint on the west property, line of Ray Ave. which point is 2167.26' north of the inter-

section of the west property line of Ray Ave. with the New Orleans-Chef Menteur Highway: thong Thence in a westerly direction and along a line at right angles to Ray Ave. a distnace of 231. 66' to a point. See ordinance 17.796

<u>DREUX STREET</u> (Ord. 16,297-CCS) 8-17-45

An ordinace to authorize the opening and dedication of Dreux Street. The said Dreux street consist of a strip of ground measuring as follows. See ordinance 16,297

DREUX STREET (Ord. 17,478-CCS) 9-17-48

An ordinance to authorize the opening and dedication of Dreux St. That certain street designated as Dreux St. beginning at a point on the prolongation of the southern line of Dreux St. as dedicated in Majestic Oaks Subdivision to the souther line of Mithra St. See ordinance 17,478

SECOND PORTION

DREUX STREET

An ordinance to authorize the opening & dedication of Dreux St. Second Portion. Commencing at a point on the east property line of Ray Ave. which point is 2155.22' north of the inter-

(ORD.17.796-CCS) 2-43

section of the east property line of Ray Ave. with the New Orleans-Chef Menteur Highway; thence in an easterly direction and on a line at right angles to Ray Ave a distance of 110' to a point.

See ordinance 17. 796.

Ord. No. 18,015 CCS)

SECOND PORTION 2/2/51

From the intersection of the south property line of Dreux Street, as presently dedicated, and the east property line of Ray Avenue; thence in an easterly direction and along the south property line of Dreux Street a distance of 250' to the point of beginning: thence, continuing in the same direction a distance of 96.15! to a point; thence, to the left at an interior angle of eighty-nine degrees and forty-nine minutes and in a northerly direction a distance of 50' to a point; thence, to the left at an interior angle of ninety degrees and

Ord. No. 18,015 CCS) 2/2/51

From the intersection of the south property line of Drewx Street, as presently dedicated, and the east property line of Ray Avenue; thence, in an easterly direction and along the south property line of Dreux Street a distance of 110' to the point of beginning; thence, continuing in the same direction a distance of 90' to a point; thence, to the left at an angle of ninety degrees and in a northerly direction a distance of 50' to a point; thence. to the left at an angle of ninety degrees and in a westerly direction a distance of 90' to a point;

<u>DREUX STREET</u> (Ord. No. 18219 - C.C.S. - 11/23/51)

An ordinance to authorize the opening and dedication of certain portions of - to public use and convenience certain portions of - lying between the west line of Wilson Avenue and the west line of Orangedale Additions Subdivison.

.

11/30/51

Dedicating same to public use, in Darby & Rhodes Subd.

Street Dedication

Carver Lane Subdivision

Highway. See ordinance 16.333

An ordinance to authroize the opening and dediction of Dreux St. The said Dreux St. consists of a strip of ground measuring as follows: Beginning at a point on the east property line

of Majestic Oaks Drive. and 2196.92' north of the north right of way line of the N.O.-Gentill

Francis Subdivision

MCS. 1513 10/22/58 Shalimar Sub. Ext. St. Dedication

DREUX

DREUX STREET

15,271 C.C.S. 4/8/1941 Providing for the prolongation of DREUX STREET in the Darby Subdivision lying within the Third District.

division lying within the Third District.

See ordinance 17,108

An ordinance to authorize the opening and dedication of a continuation of Dreux St.

DREUX STREET (Ord. 15,940-CCS) 3-14-44

Opened and dedicated for public use

(Ord. 15.940-CCS)

Authorizing the opening and dedication of Dreux St. The said Dreux St. consists of a strip of ground measuring as follows: Beginning at a point located 2135.27ft. north of the intersection of the east line of the property now belonging to Antonino LaNasa.

DRIFTWOOD DRIVE 3614 MCS 8/7/67

Changing the name of Ruth Drive to DRIFTWOOD DRIVE

DRUM STREET CODE 2578

Reper to Rubble Service hp. A-16

14285-C.C.S.7/30/1935 - Closing street thru Groves 21-51-58 in the New Orleans Lake Shore Land Co. Tract in 9th Ward, 3rd Dist. (Sec.10)

395-C.C.-11/20/1852 - Changing name of Phillippa St. to Draydes St. 730-C.C.-3/26/1853 - Intention to widen & open -into Carroll 872-C.C.-5/30/1853 - To cause Dryades St. to be widened and opened into Carroll St.

1083-C.C.-7/28/1853 - Intention to open from Felicity Rd. to St. Andrew and widen same to 100' on East Side
1311-C.C.-2/1/1854 - Resolved that it is the intention to open to a width of 100' on the East Side of Dryades St. 1895-CC.-12/14/1854 - Formerly Carroll St.

DRYADES COURT - CCS 18,720 - 4/2/54

An ordinance to change the name of Alleys Nos. 1 and 2 opening into Dryades Street and Second Street, respectively, in Square 262, from Alley No. 1 and Alley No. 2 to Dryades Court.

Street Name Change

Howard to University Place - now O'Keefe Avenue

DRYADES STREET MCS 2220 6/22/61

An ordinance to change the name of Dryades St. extending from Howard Ave. to Common St. to O'KEEFE AVENUE.

DRYADES STREET

Between Howard Avenue to Philip St. Code 2585

Changed to Oretha Castle Haley Ord. 13,117 M.C.S. April 20, 1989

DRYADES STREET CODE 2585

THE RESERVE OF THE PROPERTY OF

9411-C.S.-7/3/1894 - Changing name of street, Dinamore St.

THE RESERVE TO THE PARTY OF THE A STATE OF THE STA

and the second of the second o The second secon

DRY DOCK & SHIP REPAIR PLANT

5246-C.C.S.-9/24/1918 - Closing of certain streets for the purpose of construction Dry Dock and Ship Repair Plant

DUBLIN STREET CODE 2591

8264-N.C.S.-11/29/1911 - From Duplessis to lower limits changed to Madrid
2629-C.C.S.-7/27/1915 - Closing from Mexico to Brutus St.
9652-C.C.S.-3/22/1927 - Exchange of certain sts. for

9652-C.C.S.-3/22/1927 - Exchange of certain sts. for others no longer needed for public use, within the Victor & Prevost Inc. Tract-such as-Dublin St. from middle of St. Anthony Ave. to Elysian Fields Ave. to be closed 11622-C.C.S.-8/22/1929 - An ord. amending ord. 9652 and confirming the provisions of ord. 11111-C.C.S.

Book of Carrollton - 12/26/1860 - Name of Streets

DUBLIN STREET

15,348 C.C.S. 7/23/1941 PRoviding for sale of portion of DUBLIN STREET between Olive and Forshey Streets in the Seventh District no longer needed for public use

DUBLIN STREET

15.028 C.C.S. 3/12/1940 Declaring never to have been dedicated DUBLIN STREET from Paris Avenue to St. Anthony Avenue.

AN ORDINANCE authorizing the sale at public auction of that portion of Dublin St. between Squares 536 and 537 and running from Olive Street to the former Illinois Central Gulf Railroad Right-of-Way in the Seventh Municipal District, no longer needed for public purposes.

DUBREULL ST

9411-C.S.-7/3/1894 - Changing name of Petre St. to Dubreull St.

BUBREUIL (PILIE) ST. MCS 2726 11/21/63

Closed from Agriculture to Humanity Streets for constructuin of Sewage Treatment Plant

DUBEUIL STREET CODE 2597

DUCHESS STREET (PRIVATE) FORMERLY HAROLD LANE IN LA KRATT TRACT FROM LEWIS RD TO MORRISON

<u>DUELS</u> (ORD. 16183-CCS)

Refer de Public Service Maps F-11

DUELS STREET CODE 2604

August 5, 1867

City of Jefferson - Resolved for the filling up, grading and ditches dug and width from Magazine St. to Green St.

8474 C.C.S. Code to govern the construction, alter-

ation, addition, repairs and equipment of buildings

on Dufossat St. between Magnolia & Clara Streets.

AN ORDINANCE authorizing the sale at public

DUFOSSAT STREET

10474 MCS

05/02/85

auction of Portions of DUFOSSAT STREET (Code No. 0697)

DUFOSSAT STREET CODE 2611

DUGUE STREET

CODE 2618

JGUE

Refer to Public Series my.

FORMERLY DORIS LANE. PRIVATE STREET IN THE

LA KRATT TRACT FROM LEWIS ROAD To Morrison

DUKE STREET (PRIVATE)

DUKE STREET (PRIVATE) CODE 2623

DUMAINE STREET CODE 2625

chartrain now Fortier

14.084-C.S.-3/10/1898 - Expropriate necessary property to open Dumaine St. from the Bayou St. John to City Park

in this city or To Metairie Ridge St. or (City Park Ave.)

7742-C.C.S.-2/19/1924 - From Taylor Ave. to Lake Pont-

3518 MCS DUNDEE STREET

Dedication from Bamberry St to Dorchester St. In La Kratt Tract

DUNDEE STREET CODE 2631

DUNLEITH COURT CODE 2632

Refer & Public Service Trop 1-6

DUPLANTIER ST.

14 A. . .

395-C.C.-11/20/1852 - Changing name of street to Calliope St.

DUPLESSIS STREET HOMES (Ord. No. 17,680 C.C.S. 8/31/49)

An ordinance authorizing the opening and dedication of-

Described as Duplesis Street Homes, New Orleans, Louisiana, Dedication Plat Owens Boulevard from west line of Duplessis Street to east line of L. B. Smith property, Cartier Manor Subdivision, prepared by Neo Engineering Company, Consulting Engineers, dated July 11, 1949.

DUPLESSIS STREET

(0rd. 17,163 - CCS)

Authorizing the opening and deidcation of from Mirabeau Ave. to Gibson St.

PARKCHESTER ADDITION (EAST)

DUPLESSIS STREET CODE 2641

DUPLESSIS STREET CODE 2641

7783-C.C.S.-3/1/1924 - Declaring street as never dedicated thru Milne Tract from Edinburg Ave. to Monroe Ave.

DUPLESSIS

Street Dedication

Vista Park Addition Sub.

MCS. 1718

· ,

Opening and dedication of Duplessis St. in the Third

Municipal Dist. in East Parkchester Subdivision

from a point on Mandolin St. to Paris Avenue to

Mirabeau to Paris Avenue. Distance 2167.86 feet.

and the contract of the contra

and the contract of the contra

11006-C.S.-7/11/1895 - Opening from Lepage to Grand Route St. John
12904-C.S.-11/27/1896 Appropriated money for the opening of

of Dupre?

12,973-C.S.-12/30/1896 - Ordinance for Appropriation of funds for the opening of N. Dupre St.

13,139-C.S.-2/25/1897 - Take necessary steps to expropriate property necessary for the opening of-from Washington Ave. to the baquet@line of Grand Route St. John 13,364-C.S.-5/28/1897 -Mayor authorized to accept propert necessary for the opening of-from Washington Ave. to Grand Route St. John.

necessary for the opening of-from Washington Ave. to Grand Route St. John.
13,907-C.S.-1/5/1898 - Sell exprepriated property and (over)

12,904-C.S.-11/27/1896 - Appropriation of money for the opening of Dupre 12,973-C.S.-12/30/1896 - Appropriation of funds for the

opening of S. Dupre.

13,907-C.S.-1/5/1898 - Sell expropriated property & money from same to be placed in a fund marked: Improvement & Grading Rendon & Dupre Sts.

13,911-C.S.-- Treasurer to pay the sum of \$2,200 for property purchased necessary for the opening of Dupre St.

13,977-C.S.-2/2/1898 - Ord. #13911 C.S. be amended and re-enacted
2339 A.S. 10/1/1873 - South of Canal st. to be
South Dupre.

DUPRE, SOUTH STREET CODE 2650

DURBRIDGE DRIVE MCS 2955 10/15/64 Dedication fro Dhelsea Dr. to Abbey Drive

DURBRIDGE DRIVE CODE 2652

DURHAM DRIVE MCS 2619 5/2/63

Street Dedication - Aurora Gardens Extension # 8 Subd.

DURHAM DRIVE

CODE 2654

Dedication From Eton St. to Sutton Place to Woodland Drive

1/4/68

Dedication of - From south line of Dwyer Blvd. to west line of Bayou Michoud, to Eastern line of Dwyer Blvd.

DWYER BLVD. 3216 MCS 12/16/65 Dedication of in Village De l'Est Section 5A

DWYER BLVD. MCS 2689 9/5/63 Coll 26/7

Street Dedication - Village De L'est Subd.

10,888 MCS

DWYER ROAD

11/20/85

and acceptance of DWYER ROAD (Code No.2658)

DWYER ROAD 3515 MCS 2/6/67 Widening in La Kratt Tract



DMKER ROAD

CODE 5658

MCS. 1565 1/21/59

Parcel for widening Dwyer Rd.

Francis Subdivison

Street Dedication

An ordinance to accept the dedication of certain parcels of land for Dwyer Road. See ordinance 16,364

DYDRANGEA LANE (Ord. 15,093-CCS) 6-21-40

See Lake Vista Subdivision Docket 1940 Dydrangea Lane

9411-C.S.-7/3/1894 - Changing name of Hunters St. to Eads St.

AGLE CARROLLTON "C" 5/15/1861

Refer to Public Service my, 15-7-15-6.

CAL# 14,462

12-23-87

12220 MCS

Eagle St.

An ordinance authorizing a lease by Children's House School of a portion of Eagle Street bounded by its intersection with Palmetto Street, Square

612, its intersection with the R.R. Row and Square 611 in the Seventh Municipal District.


EAGLE STREET

Closing from the river property line of South Claiborne Ave. to eh Lake Property line of of Spruce Street for use of S & W Bd.

EAMERS AVENUE CODE 2674

EARHART BOULEVARD (Ord. No. 18,392) CCS 8/29/52

An ordinance to change the name of Calliope Street between S. Salcedo Street and S. Rampart Street to Earhart Boulevard.



(EAST) ADAMS	COURT	9823	MCS	05/09/84
				the dedication (Code No.002

) etc:

Poitevent Ave.

14285-C.C.S.-7/30/1935 - Changing name of street to

EAST DEER PARK BLVD. 10.853 MCS

10/29/85

AN ORDINANCE changing the name of Deer Park Boulevard East to East Deer Park Blvd.

NAMED CHANGED FROM

EAST DEER PARK BOULEVARD (Code No.2218)

DEER PARK BOULEVARD EAST (Code No.2218)

OCTOBER 24, 1985

and acceptance of portions of EAST MARCHAND

EAST MARCHAND DRIVE 10437 MCS

04/17/85

DRIVE (Code No. 5522), all within the limits of a Subdivision in the Third Municipal District

of the City of New Orleans known as OAK ISLAND II, PHASE I - SECTION A,.etc.

5512-C.C.S.-8/26/1919 - Accepting the dedication of Audubon Boulevard formerly East Park Place and West Park Place.

EAST VIEW DRIVE

<u>EAST VIEW DRIVE</u> (Ord. 16,529-CCS) 6-28-46

An ordinance to authorize the opening and dedication of East View Drive. The said East View Drive consists of a strip of ground measuring as follows: See ordinance 16,529

AN ORDINANCE to authorize the dedication and acceptance of Eastover Boulevard (Code No

EASTOVER BLVD.

9790 MCS

04/26/84

and acceptance of Eastover Boulevard (Code No 2699), Section 26 of Lakratt Tract etc;

EASTER LANE

2804 MCS

EASTER LANE

2/27/64

Dedication South of Mdeiamolle Lane to Valentine Court East of Easter Lane to South of Fiesta St. Dedication from Gen. Meyer to point 134.09 ft south of Mediamolle Drive

14912-C.C.S.-6/15/1939 - Dedication of Eastern St. from Gentilly Blvd. to Dreaux Ave.

AN ORDINANCE to authorize the dedication and acceptance of Eastgate Avenue (Code No. 2698)

7060

EASTGATE AVENUE

M.C.S.

2/21/79

EASTHORE COAD 3887 MCS

Dedication of: Curran Rd. to Morrison Rd.

LaKratt Sub.

8270 MCS

08/28/81

EASTSHORE VILLAGE PART B

public auction of two (2) portions of ground in Square G, Eastshore Village Part B. Subdiv. in the Third Municipal District no longer need

in the Third Municipal District no longer needed for public purposes.

14285-C.C.S.-7/30/1935 - Closing street thru Groves 19-23-50-59 in the New Orleans Lake Shore Land Co. Tract in the 9th Ward, 3rd Dist. (Sec. 10)

EBBTIDE DRIVE 3614 MCS 8/7/67 Changing the name of Gallatas Drive

ECLIPSE ALLEY

761-N.C.S.-7/11/1901 - Sturcken's Alley be and the same is hereby changed to Eclypse Alley between Treme and Marais St.

9411-C.S.-7/3/1894 - Changing name of Euterpe St. between Broad and Hagan Ave. to Eden St.

EDEN STREET CODE 2719

5177 MCS

6/8/73

PROPOSED EDENBORO ROAD

EDGE STREET CODE 2725

Refer to Public Service map.

AN ORDINANCE to authorize the dedication and

EDGEFIELD DRIVE

7060 M.C.S.

2/21/79

acceptance of Edgefield Drive (Code No. 2727)

EDGELAKE COURT CODE 2730

EDGELAKE LAND INC.

9114-C.C.S.-6/2/1926 - Dedication of streets located by and between Hayne Blvd., Berg Ave., Morrison Blvd. & Farrar Ave.

EDGEWOOD PARK HEIGHTS (Ord. 15,275-CCS) 4-8-41

An ordinance for a portion of ground at Edgewood Park Heights, same being required for the prolongation of Rabbits St. between Peoples Ave.

& Deers St. See ordinance 15.275

Book of Carrollton-name of streets - 12/26/1860

EDINBURGH STREET

auction of that portion of EDINBURGH STREET between Squares 537 and 549 and running from S. Carrollton Avenue to Dublin Street, in the Seventh Municipal District, no longer needed for public purposes.

7485 MCS

02/11/80

EDINBURGH STREET CODE 2738

2629-C.C.S.-7/25/1915 - Close within radius of Mexico & Brutus St. 7742-C.C.S.-2/19/1924 - From Spanish Fort to Hayne Blvd. changed to Hibernia Ave. 8412-C.C.S.-4/29/1925 - Edinburgh Drive from Spanish Fort Shell Road to Paris Ave. shall hereafter be known as Hibernia Ave. 9652-C.C.S.-3/22/1927 - An Ord. exchanging certain Sts. for others no longer needed for public use, within the

for others no longer needed for public use, within the Victor and Prevost Inc. Tract-such as-Edinburgh Ave. from Middle of St. Anthony Ave. to Elysian Fields Ave. to be Closed.

11622-C.C.S.-8/22/1929 - An ord. changing, correcting (over)

EDINBURGH AVENUE

15,028 C.C.S. 3/12/1940 Redication of

Edinburgh Ave (now Hibernia Ave) from Paris Avenue to London Avenue Canal.

Edison St.

8412-C.C.S.-4/29/1925 - Third St. from Pontchartrain Blvd

to New Orleans Public Highway shall hereafter be known as

14944-C.C.S.-9/12/1939 - An ordinance providing for the sale of property being a portion of Edmund St. and being no longer required for public use

9079 MCS

EDNA STREET

03/18/83

8412-C.C.S.-4/29/1925 - Wells St. from St. Ferdinand to its end shall hereafter be known as Edna St.

An Ordinance to amend the title and Section One of Ordinance No. 3275 M.C.S. entitled: "An Ordinance to authorize the dedication and acceptance of EDWARD STREET.

EDWARD STREET CODE 2757

EDWARD STREET 3275 MCS 2/10/66 Dedication in Ardyn Park Sub.

14285-C.C.S.-7/30/1935 - Closing street thru Groves 23-50-59 in the New Orleans Lake Shore Land Co. Tract in the 9th Ward, 3rd Dist.

395-C.C.-11/20/1852 - Changing name of street to Melpo-

Dedication From Curran Road in Meadow Grove Park Sub.

10411-C.S.-3/12/1895 - Open of Egania St. from Dauphine St. to Claiborne Ave.

11,093-C.S.-8/5/1895 - Open of Egania St. from Marais St. to the woods

EGRET STREET (Ord. 15,093-CCS) 6-21-40

See Lake Vista Subdivision Docket 1940 Egret Street

The state of the s

EGRET STREET

CODE 2771

8412-C.C.S.-4/29/1925 - Eighteenth St. from the Parish Line to J. J. Mason Line shall hereafter be known as Wyoming St.

EIGHTH AVENUE 3214 MCS 12/16/65 Cancellation of Common law Dedication in Elmwood Sub. 4/23/2/Hackle $1/9/2\sqrt{}$

8412-C.C.S.-4/29/1925 - Eighth Ave. from Second St. to J. J. Manson Line shall hereafter be known as Rio Grande St. 9411-C.S.-7/3/1894 - Changing name of street between protection Levee and Lowerline St. to Spruce St.

EIGHTH STREET CODE 2783

8412-C.C.S.-4/29/1925 - Eighth St. From Pontchartrain

Blvd. to New Orleans Public Highway shall hereafter be known as Harney St.

EIGHTH STREET 12/16/65 3214 MCS Cancellation of common law dedication in Well surey 4/23/21 + 1/0/23
Haedie 1/9/25 Elmwood Sub.

8412-C.C.S.-4/25/1925 - Eighth St. from the Parish Line to Victory Drive shall hereafter be known as Indiana St.

way represent the comment of the first fir





Reporte Public Service Map. E=17- F-9


ELAINE PLACE CODE 2795

ELAINE STREET

CODE 2792

ELBA STREET CODE 2802

9411-C.S.-7/3/1894 - Changing name of Polymia between Broad and Hagan Ave. to Elba St.



ELDER ST.

9683-C.C.S.-3/29/1927 - Accept dedication of 12159-C.C.S.-8/8/1930 - Opening of Elder St. in

ELDON STREET MCS 2434 5/17/62

Street Dedication- West New Orleans Subd.

ELDON STREET 8584 MCS 04/28/82 SEE ORDINANCE FOR DEDICATION DETAILS:

9130-C.C.S.-6/9/1926 - approving and accepting between squares 330-A-330-B bounded by Rampart, St. Claude, Gordon and Tupelo St.

14613-C.C.S. -8/25/1937 - Closing of street thru Grove 24 in the New Orleans Lake Shore Land Co. Tract 11191-C.S.-8/29/1895 - Opening of - from Tchoupitoulas to River.

to River.

6418-N.C.S.-3/2/1910 - Proceed for the opening of -

from Benjamin St. to St. Charles Ave.

6488-N.C.S.-4/6/1910 - Purchase Property for the widening

and straightening of- from St. Charles to Benjamin.
6531-N.C.S.-5/4/1910 - Same as Ord. 6488-N.C.S.

6531-N.C.S.-5/4/1910 - Same as Ord. 6488-N.C.S.

5663-N.C.S.-3/3/1909 - Appropriate (3,500.00) for widening of Elenore St. from St. Charles Ave. to Benjamin St.

ELEANORE STREET CODE 2825

8412-C.C.S.-4/29/1925 - Eleventh Ave. from Wright St. to J. J. Manson Line, shall hereafter be known as Ouachita St.

8412-C.C.S.-4/29/1925 - Eleventh St. from the Parish Line to Victory Drive shall hereafter be known as Maine St. ELEVENTH STREET 3214 MCS 12/16/65 Cancellation of common Law dedication in Elmwood Sub. Web 4/23/21 + 5/1/23 Hardie 1/9/21

ELIZA ST.

1696-C.C.S.-8/5/1914 - Close between Atlantic and

CODE 2832

395-C.C.-11/20/1852 - Changing that portion lying between Gaiennie and Delachaise St. to Annunciation St.

7742-C.C.S.-2/19/1924 - From Audubon Park to Leake Ave. changed to Chestnut St.

ELIZARDI BLVE. MCS 3122 7/1/65

Dedication from Wall Blud in Prosper Plaza Sub.

ELIZARDI BLVD.

Refer to Rubbie Service mg.

13,921-C.S.-1/19/1898 - Formerly Court Place - From Canal St. to Tulane Ave.

9411-C.S.-7/3/1894 - Changing name of Urania St. between Broad and Hagan Ave. to Elk St.

between Broad and Hagan Ave. to Elk St.

7742-C.C.S.-2/19/1924 - From Broad St. to McDonogh

changed to General Taylor St.

CODE 2845

6626 MCS

C OF CROUND

1/3/78

SALE AT PUBLIC AUCTION OF FOUR PARCELS OF GROUND BEING A CROSSWALK IN SQUARE A, ROSELYN PARK SUBDIVISION, AND IN SQUARE 2, ELLEN PARK SUBDIVISION BOUNDED BY GENERAL MEYER AVE., ROSELYN PARK PLACE, PATTERSON DR. AND ROSELYN PARK PLACE, SITUATED IN THE FIFTH DISTRICT OF N.O. NO LONGER NEEDED FOR PUBLIC USE.

ELLEN PARK PLACE CODE 2852

ELLIS STREET CODE 2858

ELIZABETH ST.

6299-A.S.-1/21/1880 - Changing name of street to Coliseum

9411-C.S.-7/3/1894 - Changing name of Third St. to Elm St.

7557-C.C.S.-10/19/1923 - Widening of- from the upper Foucher Line to Broadway St.

7742-C.C.S.-2/19/1924 - From Broadway to Leake Ave. now Freret

ELMDALE ROAD

of La Kratt Tract from Castlewood Drive to Heritage Drive

ELMIRA AVENUE CODE 2863

ELMIRA ST.

7742-C.C.S.-2/19/1924 - Now changed to Gallier St. from Chartres To L & N R.R. Yards

14570-C.C.S.-5/19/1937 - Accept the subdivision of Mr. Chas. A. Hardie, C. E. Dated 4/27/1937 of the Verret Tract

Dedication from the East Property line of Oakdale Sub. to the West Property line of Utah Street

Cancellation of dedication ccording to the Webb survey of 4/7/27

Dedication from East of Utah Street to the intersection of Bender Blvd., then southerly t

to the north property line of the intersection of Donner Drive in Elmwood Sub. Section &

ELMWOOD PARK

CODE 2866

9411-C.S.-7/3/1894 - Changing name of Elysian Fields St. to Elysian Fields Ave. 9652-C.C.S.-3/22/1927 - An ordinance exchanging certain streets for others no longer needed for public use, within the Victor & Prevost Inc. Tract; such as, Elysian.

Fields Ave.-from River Property Line of St. James Ave. to Lake Property line to Edinburg-to be closed. Also accepting in exchange a new street, Elysian

Fields Ave-from River Property Line of Fillmore Ave. to

11622 * C.C.S. -8/22/1929 - An Ord. amending Ord. 9652-C.C. S. and confirming the provisions of Ord.11,111 C.C.S.

Lake Property Line of Hibernia Ave.

(over)

AN ORDINANCE to authorize the City of New Orleans to enter into a contract of lease of portions of ground located in Square 3, Third Municipal District, bounded by ELYSIAN FIELDS AVE., NORTH PETERS ST, ESPLANADE AVE., and DECATUR

ELYSIAN FIELDS AVENUE CODE 2872

EMERALD STREET (Ord. No. 19,352-CCS) 2/2/53 (LAKESHORE SUBDIVISION)

An ordinance to authorize the dedication of a certain portion of Emerald Street. See ordinance No. 19,352.

9411-C.S.-7/3/1894 - Changing name of Clay St. to

Emmett St.

PROPOSED EMORY ROAD 7078 M.C.S. 3/6/79 AN ORDINANCE to authorize the dedication and acceptance of Proposed Emory Road.

<u>EMPRESS</u>

Réfer te Public Junice map. 20-15

ENCAMPMENT STREET CODE 2898

ENCAMPMEN'

7742-C.C.S.-2/19/1924 - Now known as N. Lopez St. from Esplanade to Fair Grounds

AN ORDINANCE to authorize the dedication

ENDEAVORS COURT

8878 MCS

11/05/82

and acceptance of ENDEAVORS COURT (Code NO. 2897)

An Ordinance to authorize the dedication and

5388 MCS

3/25/74

ENDSTON COURT

acceptance of ENDSTON COURT - A Cul- De - Sac, Northwest off Connaught Drive. 263-C.C.-9/5/1852 - Resolved that the surveyor be and he is hereby requested to report the costs and advantage to be derived from opening Enghein St. to the Metairie Ridge and Lake Pontchartrain

395-C.C.-11/20/1952 - Changing name of street to

Lafavette Ave.

Englis Turn	Parkway	11975 MCS	8/20/87
CODE# 2903		CAL# 14211	
Commission (1996) (1997) is desirable the end of the record of the second of the secon	er was now to be the first of the first of the manual of the first of	CPR to be a Principal come A Section of the Common Common Common Section Secti	elektris eta 1 handezkoarriare (h. a. 1860a). Albandikako albandia (h. 1882).

An ordinance providing for the dedication and acceptance of English Turn Parkway.

An ordinance to authorize the City to enter into a lease with Jack Nickalus Development Corporation for a median in English Turn Parkway at La. Hwy. 406 for a sign and beautification purposes in the Fifth Municipal District.

14285-C.C.S.-7/30/1935 - Closing street thru Groves 48-61 in the New Orleans Lake Shore Land Co. Tract in the

9th Ward, 3rd. Dist. (Sec.10)

14613-C.C.S.-8/25/1937 - Closing of street thru Grove 25

14613-C.C.S.-8/25/1937 - Closing of street thru Grove 25 in the New Orleans Lake Shore Land Co. Tract in the 9th Ward, 3rd. Dist. (Sec. 10)

12164-C.C.S.- 5/14/1930 - Authorizing the exchange of par N. Dorgenois, Marigny, Law, Mandeville and Commerce Place with the Equitable Equipment Co. for certain portions of the Grillot Tract to be acquired by the City of New

Orleans for the extension of St. Bernard Ave.

12165-C.C.S.-5/14/1930 - Arrangement by the City of
New Orleans and the Equitmable Equipment Co. the latter
to buy certain property and the City of New Orleans to
receive by way of exchange the same.

and the second s

MCS

10/19/72

portion of ERATO ST. between S.LOPEZ ST. & WASHINGTON Avenue Canal Right-of Way.no longer needed for public use

4984

ERATO

STREET

ERATO STREET CODE 2905

395-C.C.- 11/20/1852 - Changing name of Suzette and Mellicerte to Erato St.

8727-C.C.S.-10/14/1925 - Acquire a certain part of property for the widening of Erato bounded by Magnolia, Erato. S. Robertson & Thalia

An ordinance excepting the dedication of a strip of ground bordering on Erato St. and extending from South Prieur to South Romans Streets. See ordinance 15,121

An ordinance authorizing the City to enter into exchange and revocation of Dedication of a portion with the Dock Board.

5386 MCS

3/25/74

Erie Street

of portions of ERIE St. Fifth municipal district no longer needed for street purposes

ERIE STREET (formerly Gallatin St.)-Ord.18,713 CCS-3/25/5.

3/25/54

An ordinance to accept as dedicated portions of Erie

Street within the area bounded by Shepherd St., Marr Ave.

Anson St. and Sumner Ave., in the OAKDALE SUBDIVISION,

all located in Fifth Mun. District of the City of N.O., the said portions being delineated on a plan by F.B. Grevemberg, C.E., dated Dec. 15, 1930.

8412-C.C.S.-4/29/1925 - Gallantin St. from Odeon St. to London St. shall hereafter be known as Erie St. and from Parish Line to Hero Blvd. shall be hereafter known as Erie St.

The same and the s

an ordinance to authorize the opening and dedication of Erikson Ave. The said Erikson Ave. according to the said survey by Atloe orr. Jr., and Associates, Consulting Engineers dated March 15, 1950, a copy whereof is annexed hereto and made part hereof, consists of a strip of ground, commencing at a point marked H. at the intersection of the easterly and southerly lines of Huntlee Drive.

ERICKSON AVENUE CODE 2918

ERICKSON STREET 3274 MCS 2/10/66

Dedication From Mac Arthur Blvd. in Cazelard Plantation

3351 MCS

ERIKSON STREET

10/27/81

ERIKSON STREET -(West of River Oaks Drive) #164 MCS 9/30/54 .

An ordinance to authorize the dedication and acceptance of, River Oaks Subdivision.

Dedication from the Westerly Line of Hyman Subdivision Extension to the Easterly Line of Hyman Subdivision Extension

ERIKSON STREET - East of River Oaks Drive) #164 MCS 9/30/54

An ordinance to authorize the dedication and acceptance of, River Oaks Subdivision.

03/19/84 ERIN DRIVE 9745 MCS SEE THE ORDINANCE:

ERNEST STREET (algiers) 1420 MCS 7/10/58

Church St. between the 40 Arpent Line and Patterson Rd. shall hereafter be known aw Ernest Street.

4545 MCS

Patterson Read to its southerly terminus in the Fifth municipal district to NOLAN STREET

ERNEST

STREET

An Ordinance to authorize the city of New Orleans to exchange and transfer certain portions of streets of Hhaly Park Section 2 as shown on a street Dedication Plan

14613-C.C.S.-8/25/1937 - Closing street thru Grove 26 in the New Orleans Lake Shore Land Co. Tract in the 9th

the New Orleans Lake Shore Land Co. Tract in the 9th Ward, 3rd Dist. (Sec.10)

John 1180-C.C.-11/23/1853m- Whereas notice has been given for the extening and opening of Esplanade Ave. from its present terminus to Bayou St. John and the same width of 1741-C.C.-7/27/1854 - Confirming 1044-C.C. 2840-C.C. -6/27/1856- Be it resolved that the common council of the City of New Orleans that the completion of Esplanade Ave. or St. be opened as far as Bayou St. John. 3115-C.C.-11/28/1856 - Resolved that the Street Commissioner be and he is hereby authorized to complete the opening and grading of Esplanade from Tonti St. to the Bayou St. John.

1044-C.C.-7/19/1853 - Opening from Galvez to Bayou St.

11706 MCS

ESPLANADE AVE.

3/20/87


a lease with Whole Food Company for a portion adjacent to Square 1154, Lots X & E, Third Municipal District for 5 years to be used for tables, chairs, benches, planters and bike racks only.

ESPIANADE AVENUE

Closing of Esplanade from Belleview subdivision line to Taylor Avenue - 4911 C.C.S. 2/26/1918

ESSEX COURT MCS 1386 6/11/58 Street Dedication Aurora Gardens East, Sec. 1

Street bedication Advora Gardens East, Sec. 1



ESSEX COURT CODE 2937

ESTHER

STREET

Palmer Avenue and the Foucher Line in the Sixth municipal District to Se.PRIEUR ST.

Book of Carrollton-7/19/1854 - Naming of Streets 12/26/18

7742-C.C.S.-2/19/1924 - From Audubon Park to Leake Ave. shall be known as Pitt.

11910-C.C.S.-1/7/1930 - From Palmer Ave. to Foucher Line

formerly S. Prieur St.

395-C.C.-11/20/1852 - Changing name of street to Thalia

Reger te Public Service map, E-7

ETHEL Lane,

CODE 2945

Street Dedication

Portion of Eton Street adjacent to
Harte School

Dedication of Eton Street, east side, from the South Property line of the Aurora Gardens extention #9

ETON STREET MCS 2849 5/8/64 Dedication from Mac Arthur

3392 MCS \$/\\\\\\ ETON STREET

Dedication Bocage Sub., Algiers

ETON STREET MCS 3167 8/27/65 (East \$ide) Dedication - from Mac Arthur Reine Blvd.

Dedication from Durham Drive to South of Mac Arthur Blvd.

Dedicated from Gen. Meyer Ave to Norland Ave.

MCS 3030

3/3/65

ETON STREET

ETON STREET

MCS 2984 11/3

Dedication from north of Mac Arthur Blvd. to North of Norland Avenue

ETON STREET MCS **2619** 5/2/63

Street Dedication - Aurora Gardens Extension #8 Subd.

ETON STREET (portion of - east side)

MCS 2040	11/9/60

Street Dedication

MCS 2000 R 9/27/60 Aurora Gardens, Ext. #7

EUNICE DRIVE MCS. 1294 2/26/58 Street Dedication Donna Filla, Sec. B.

EUNICE DRIVE CODE 2958

200-C.C.-7/16/1852- Resolved that the treasurer pay to Francois Saulet the sum of Four Thousand and Fifty-Three dollars (\$4,053.00) for his property necessary for the opening of Euphrosine St.
201-C.C.-7/16/1852 - Resolved to sell at auction to the highest bidder; after ten days' notice, all the buildings and improvements on the line of Euphrosine St.

EUPHROSINE STREET CODE 2963

EUTERPE ST. (persent)

2429-N.C.S.-5/7/1904 - Changing the name of Robin St. from the river to Camp St. to Euterpe St.

EUTERPE ST. (not present)

للاستان و الارتوانية و السام و

Hagan Ave. and Broad St. to Eden St.

9411-C.S.-7/3/1894 - Changing name of Euterpe St. between

re creer e p

EUTERPE STREET CODE 2969

EVA ALLEY CODE 2978

AN ORDINANCE authorizing the sale at public auction of two parcels of ground being a crosswalk in square 7, Evangeline Oaks subdivision, situated in the third Municipal districts of the city of New Orleans, no longer needed for public use.

EVANGELINE DRIVE CODE 2984

Street	Dedication	Evangeline	Oaks,	Sec.	В

5/1/58

EVANCELINE DRIVE (portion) MCS 1335

9411-C.S.-7/3/1894 - Changing name of Terpsichore St. between Broad and Hagan Ave. to Eve St.

THE SET LINE WILL BUILD A FOR THE SET LINE WAS A SE

EVE STREET CODE 2990

EVELINA STREET CODE 2998

EVELYN COURT CODE 3003

EVELYN COURT MCS 2185 5/9/61 Street Dedication Lakewood South, Sec. 1

VELINE S

1696-C.C.S.-8/5/1914 - Close between Atlantis and Werret Ave.

4277-N.C.S.-12/13/1906 - Opening of- through square bound

ed by Nashville Ave., Saratoga, S. Franklin Sts. and lower Bloomingdale for a portion on Nashville Ave.

EVERETT PLACE CODE 3008

EVERGREEN STATE. CODE 3013

(Ord. 17,623-CCS)

Authorizing the opening and dedication of the extension from Ricks Place to The Verret Tract. 13248 C.S. 4/21/1897 Changing name of Exchange Alley to Exchange Place.

MANGE PLACE

13248-C.S.-4/21/1897 - Formerly Exchange Alley

Exchange Place	11300 MCS	0/22/00	
	CAL #13476		
An ordinance to prohi	bit parking on a portio	n of, to provide	
certain exemptions, t	o set fines.		
		×	
management of the second secon	ويعوم ووار والمستقد والدارا والمراوي والمستقد والمستقدم والمراز والمستقدم والمستقدم	The state of the s	

Evolunco Diaco

11260 MCS

9/22/96

EXCHANGE PASSAGE

7742-C.C.S.-2/19/1924 - From St. Peter to Orleans Alley now Cabildo Alley.

EECHANGE ALLEY CODE 3025