Dedication from Curran Rd to S. & W Bd. Easement in La kratt Tract

EXETER STREET CODE 3028

8878 MCS

EXPEDITION DRIVE

3031)

11/05/83

AN ORDINANCE to authorize the dedication and acceptance of EXPLORERS AVENUE (Code No.

EXPLORERS AVENUE

3030)

8878 MCS

11/05/82

AN ORDINANCE to authorize the dedication

EXPLORERS AVENUE

10094 MCS

10/10/84

and acceptance of portions of EXPLORERS AVENUE (Code No. 3030)

AN ORDINANCE to authorize the dedication

EXPLORERS AVENUE

9822 MCS

05/09/84

and acceptance of portions of Explorers Avenue, etc:

BLVI

a games a managara a companya a c

10353-C.C.S.-2/27/1928 - Grant Property owners use of Exposition Blvd. for Vehicular purposes

EXPOSITION BLVD. CODE 3032

CODE 3037

FAIRFAX STREET

FAIRFAX PLACE CODE 3038


FAIRFAX PLACE (ALGIERS) ORD. 18,288 MARCH 14, 1952

DEDICATING SAME FROM WOODLAND HIGHWAY TO
AURORA DRIVE (PART OF AURORA GARDENS)

FAIRMONT DRIVE

9683-C.C.S.-3/29/1927 - Accept dedication of Fairmont Drive.

14285-C.C.S.-7/30/1935 - Closing street thru Groves 10-27-28-73 in the New Orleans Lake Shore Land Co. Tract in the 9th Ward, 3rd Dist. (Sec. 10)



14613-C.C.S.-8/25/1937 - Closing street thru Grove 26 in the New Orleans Lake Shore Land Co. Tract in the 9th Ward, 3rd Dist. (Sec.10)

12/12/68

Falmouth Drive 3967 MCS

FAMES AVENUE

CODE 3051

FARRAGUT STREET

3214 MCS

12/16/65

Cancellater of dedication according to James S. Webb Survey 4/7/27

14285-C.C.S.-7/30/1935 - Closing street thru Groves 9-

9th Ward, 3rd Dist. (Section 10)

28-45 in the New Orleans Lake Shore Land Co. Tract in the

An Ordinance to authorize an Act of Dedication of proposed Farwood Drive

Farwood Drive

5066 MCS

1/12/73

Farwood Road

proposed Farwood Road

5066 MCS

1/12/73

9034 C.C.S. 3/31/1926 Accepting the tender of part of property known as Faubourg Bayou St. John and adjoining property on Bayou St. John for a city street property being a width of 120'.

9209 C.C.S. 7/14/1926 Amend and re-enact Section (1) the first 60' nearest and paralleling Bayou St. John will be used first.

1383 C.S. 8/17/1885 Fixed at 40 feet wide.

now PRESS DRIVE (ORD. 18.133) An ordinance to authorize thededication of Faust St. The said Faust St. a certain St 104' in width located and described as follows: Commencing at a point on the north side of the New Orleans Chef Menteur Highway at a distance of 667.71' measured along the north side of said Highway in an easterly direction from the east line of the New Tleans Baptist Theological Seminary; thence in a northerly direction along the western side of said Faust St. at ninety degrees to said New Tleans-Chef Menteur Highway a distance of 955'. See ordinance 17,979)

FAUST STREET (ORD.17.979-CCS) 17-49

FELICIANA DRIVE formerly BOHEME STREET

(ORD. 18,133) (ORD. 17,979-CCS)

Gentilly Woods Subdivision

FELICIANA DRIVE CODE 3069

FELICIANA STREET

CODE 3065

FELICIANA

Refer to Rubbie Service map. 4-13

7742-C.C.S.-2/19/1924 - From Audubon Park to Lowerline St. changed to Benjamin St.

The second second

730-C.C.-3/26/1853 - Intention to open from Religious into Tchoupitoulas St. 872-C.C.-5/30/1853 - Notice of the intention to open Felicity Road from Religious into Tchoupitoulas St. 1547-C.C.-6/10/1854 - Selling old buildings to open Felicity Road between Religious & Tchoupitoulas 1773-C.C.-7/31/1854 - Felicity Road approved to be opened 2250 C.C. 6/23/1855 Payment of property for opening of Felicity Road.

CODE 3075

FELLMAN, LEO AND BERNARD CO.

8789-C.C.S.-12/5/1925 - Portions of Gen. Pershing, Woodruff & Breedlove to be exchanged for land between Fontainebleau Drive & Gordon St. bounded by Bloomingdale Line & Joseph St. for opening of new street.

9063-C.C.S.-5/6/1926 - Closing of Joseph St. and intersections with General Pershing, Woodruff & Breedlove.

11143-C.C.S.-2/14/1929 - Closing of parts of certain sts.
in area bounded by Fontainebleau Drive, Breedlove St.

Faubourg Rickerville & Octavia.

11367-C.C.S.-7/3/1929 - Amending #11143-C.C.S.

rer)

FERDINAND ST. (Uptown)

7742-C.C.S.-2/19/1924 - From Audubon Park to Lowerline St

changed to Coliseum St.

FERN COURT (ORD. 14371 , 14440,9411, 15093,15106.)

defer to Public screenspr F-8

FERN COURT CODE 3087

FERN STREET CODE 3083

FERN ST.

9411-C.S.-7/3/1894 - Changing name of Washington St. to Fern St. 14371-C.C.S.-4/13/1936 - Closing of - portion of Lower-

line & Fern Sts. for widening of Palmetto St.

14440-C.C.S.-8/14/1936 - Closing of Lowerline, Fern and Dixon Sts. for the widening of Palmetto St. & N. Claibome

Ave.

FERNLEY DRIVE 10041 MCS 09/14/84

AN ORDINANCE to authorize the dedication and acceptance of Fernley Drive. (Code No. 3089)

Refer to Puthic Service Map. H-6

7	7	7	7	1
ĺ	٠	1	1	
_	_			_

Fields Street 3849 MCS 6/20/68 Dedication of: Beginning at intersection of


Woodland Highway and Simpson Place proceed north along Simpson Place to Point of Beginning

FIESTA

St. Dedication

Plantation Estates Sub.

MCS. 1546 12/23/58



FIESTA DRIVE MCS 2295 9/28/61

Street Dedication - Holiday Park Subd.

.

Street Dedication Plantation Estates , Par 4

```
FIESTA STREET (portions of) MCS1825 1/6060
Street Dedication
```

Dilect pearcattor

Holiday Park, SEc. A, 200-59)

St. Dedication Holiday Park Sub.

FIESTA DRIVE

MCS. 1560 12/23/58

8412-C.C.S.-4/29/1925 - Fifteenth St. from the Parish Line to Hero Blvd. shall hereafter be known as Texas St.

9411-C.S.-7/3/1894 - Changing name of street to Olive St

FIFTEENTH STREET 3214 MCS 12/16/65 Cancellation of common Law Dedication in Elmwood Sub. Weller 4/23/21+ 1/4/23 Hærdie 1/9/25

FIFTH AVENUE 3214 MCS 12/16/65 Cancellation of Common law Dedication in

FIFTH AVE.

8412-C.C.S-4/29/1925 - Fifth Ave., from Hero Blvd. to S.S. Manson Line, shall be hereafter known as Niger St.

t metana e tamatan mijera a

9411-C.S.-7/3/1894 - Changing name of street between protection Levee and Lowerline St. to Poplar St.

395-C.C.-11/20/1852 - Changing name to North & South Dupre St.

Dupre St.

8412-C.C.S.-4/29/1925 - Fifth St. from Pontchartrain

8412-C.C.S.-4/29/1925 - Fifth St. from Pontchartrain Blvd. to New Orleans Public Highway shall hereafter be known as Kenilworth St.

Well somies 4/23/217 5/1/23 Harelie seeney 1/9/25

ALGTERS

8412-C.C.S.-4/29/1925 - Fifth St., from Wright St. to Victory Drive, shall hereafter be known as Georgia St.

9411-C.S.-7/3/1894 - Changing name of Thirteenth St. to Fig St.

2989-N.C.S.-4/5/1905 - Opening of-From Carrollton Ave. to

CODE 3112

MCS

5529

An Ordinance authorizing the sale at public

9/23/74

auction of lot D-2, Square 128 bounded by FILMORE AVE ORLEANS AVENUE, CHAPELLE STREET and GEN, HAIC STREET, Second Municipal District no longer needed for public purposes.

FILAMORE AVENUE CODE 3128

FILMORE AVENUE (Ord. 16,486-CCS) 5-3-46

Ave. See ordinance 16.486

An ordinance authorizing and directing the closing of all public streets, portions of avenues and parks in the property of Pontchartrain Realty Company, Inc in the Third District of this city, in the place known as Mirabeau Gardens in Sections "F" and "G" bounded by Fillmon

FILLMORE AVENUE

15,028 C.C.S. 3/12/1940 Providing for the re-opening or opening and dedication of FILLMORE AVENUE.

FILLMORE AVENUE

15.028 C.C.S. 3/12/1940 Dedication of St. James Ave (now FILLMORE AVENUE) from Paris Avenue to London Avenue Canal.

15.028 C.C.S. 3/12/1940 Naming of FILLMORE AVENUE from Paris Avenue to St. Anthony Avenue.

FILLMORE AVENUE

15,028 C.C.S. 3/12/1940 FILLMORE AVENUE from Paris Avenue to St. Anthony Avenue no longer needed for public use and exchanged for portion of ground needed for street purposes.

7742-C.C.S.-2/19/1924 - From Loussat St. to Elysian
Fields formerly St. James Ave.
8412-C.C.S.-4/29/1925 - St. James Ave. from Downman Road
to F. Denny Tract shall hereafter be known as Filmore Ave.
St. James Drive, from Moss St. to Faris Ave. shall here-

St. James Drive, from Moss St. to Paris Ave. shall hereafter be known as Filmore Ave.
9652-C.C.S. 3/22/1927 - Accepting in exchange from Victor Prevost Inc. Tract certain new streets-Filmore Ave. from Middle line of St. Anthony Ave. to the line of Elysian Fields Ave. projected.
11622-C.C.S.-8/22/1929 - An ordinance amending ord. 9652-

C.C.S. and confirming the provisions of Ord. 11,111-C.C.S.

FILMORE STREET (ALGIERS) MCS 2443 6/7/62

Re-named to Brodtmann St.

FINCH STREET (Ord. 15,093-CCS) 6-21-40

See Lake Vista Subdivision Docket 1940 Finch Street

CODE 3128

5388 MCS

3/25/74

FINCHLEY ROAD

acceptance of FINCHLEY ROAD - South off Proposed Morrison Road Right-of-Way to Connaught Drive.

FINLAND PLACE
(Ord. 17,705 - CCS)

DOCKET # 1940

Authorizing the opening and dedication of from Woodland Highway to Newton Highway.



FINLAND (Plan) Refer to Public Service Ty. L116

FIREFLY STREET (ORD.17,979-CCS) 17-49 now STEPHEN GIRARD AVENUUE (ORD. 18,133)

An ordinance to authorize the dedication of Firefly St. in Gentilly Woods or Gentilly Village. See ordinance 17,979)

First St. (Algiers) between Cutoff Rd. and the Staunton Plantation West Property Line shall hereafter be known as Zion Street.

FIRST STREET CODE 3140

8412 C.C.S. 4/29/1925 First Avenue, from Wright St.

AMAZON STREET.

to J.J. Manson Line, shall hereafter be known as

9411-C.S.-7/3/1894 - Changing name of the continuation of St. Charles St. from the River to Carrollton Ave. from First St. to Charles Ave.

FIRST STREET 12/16/65 3214 MCS Dancellation fo common law dedication in Elmwood Sub. lanes well servey dated 4/23/21 Ches. a. Hardie Seeney dated 1/9/25-Janes Well Seeney dated 5/5/23 8412-C.C.S.-4/29/1925 - First St. from Hero Blvd. to Vic-

tory Drive shall hereafter be known as Alaska St.

FIRST STREET (Ord. No. 15,680 dated 12/1/42)

An ordinance to abandon, commencing at a point 700's from the south side of Grand Avenue and ending at its intersection with the London Avenue Canal.

See Gentilly Park Subdivision.

FISHER COURT

[Ord. 17.728 - CCS]

Authorizing the opening and dedication of from Huntlee Drive to Huntlee Drive.

5577 MCS

11/25/74

FIVE OAKS DRIVE

Oaks Drive within the subdivision of original Lot B-1 of the John M. Bonner Memorial Home Property in the 5th Fifth Municipal District of the City of New Orleans.

(Ord: 16,539-CCS) 6/28/46 FLAKE AVENUE

of Dwyer Road. See ordinance 16.539

An ordinance to authorize the opening and dedication of Flake Avenue. The said Flake Ave. consists of a strip of ground measuring as follows: Beginning at a point where the west side of Arpent 45 intersects the north right-of-way

line of the N.O. Gentilly Highway and measuring thence in a northerly direction a distance of 3447.52 ft. to a point on the south property line

FLAKE AVENUE CODE 3159

FLAMINGO STREET (Ord. 15,093-CCS)6/21/40

See Lake Vista Subdivision Docket 1940 Flamingo Street

FLAMINGO STREET CODE 3165

5381 MCS

3/13/74

Flanders Street

MCS entitled "An Ordinance authorizing the exchange and transfer of portions of FLANDERS ST. Fifth munic ipal district no longer needed for public use

recommendation and a second second

8411-C.C.S.-4/29/1925 - London St. from the River to

Victory Ave. shall hereafter be known as Flanders St.

1/3/73

AN ORDINANCE authorizing the exchange and transfer of that portion of ground running from the north side of GENERAL DE GAULLE DRIVE to apoint 333 north of the south right-of-way of AMERICUS St. which is the south right of way of proposed WALL Boulevard.

FLANDERS STREET CODE 3171

Street renaming

Street renaming from London

FLEMING ST.

14285-C.C.S.-7/30/1935 - Closing street thru Groves 8-29-44 in the New Orleans Lake Shore Land Co. Tract in the 9th Ward, 3rd Dit. (Sec. 10)

entral formation and the second of the secon

e sem "x x m m m

CAL# 14229 An ordinance authorizing the Mayor to accept

8/20/87

Fleur De Lis Place 11982 MCS

a servitude from Gerald Builders of a portion of Square 42, Fleur De Lis Place for Utility and Sidewalk Purposes in the Seventh Municipal District.

CAL# 14225 An ordinance authorizing the Mayor to accept

11983 MCS

Fleur DeLis Place

8/20/87

a servitude from General Builders of a portion of Square 42, Fleur DeLis Place for Street roadway purpose in Seventh Municipal District.

14285-C.C.S.-7/30/1935 - Closing street thru Groves 30-43-66 in the New Orleans Lake Shore Land Co. Tract in the 9th Ward, 3rd Dist. (Section 10)

FLORAL PARK (Ord. 15,093-CCS) 6-21-40

See Lake Vista Subdivision Docket 1940 Floral Park

FLORENCE PARK CODE 3194

FLITE STREET 7750 MCS 08/29/80 AN ORDINANCE to authorize the dedication and acceptance of FLITE STREET (Code No. 3181)

888-C.C.S.-11/5/1913 - Changing name of Flood St. to Vernon St. from the River to Florida Walk

10,625-C.C.S.-8/8/1928 - That Vernon St., its entire length (Formerly known as Flood St., its entire length) be and the same shall be known as Flood St,

FLOOD STREET CODE 3182

the opening of Florence Ave.

14403-C.C.S.-7/9/1936 - Exchange property on Coliseum St. from Broadway to Leake Ave. - Pine from Perrier to Leake Ave. - Chestnut from Broadway to Leake Ave. for

FLORENCE AVENUE CODE 3191

3214 MCS

12/16/65

Cancellation fo dedication according to the Webb survey dated 4/7/27/

FLORENCE AVERUE

14403-C.C.S.-7/9/1936 - Exchange of certain portions of Coliseum & Chestnut Sts. from Broadway to Leake & Pine from Perrier to Leake Ave. for portions of ground in the 5th Dist. known as Florence Park Sub-Division for the prolongation of Deborah Ave. & Florence Ave.

FLOR IDA LANDING

395-C.C.-11/20/1852 - Changing name of street to Julia St

7742-C.C.S.-2/19/1924 - Changed from Taylor Ave. between West End Blvd. and Beauregard Ave. & from Marigny between Bayou St. John and Elysian Fields

8412-C.C.S.-4/29/1925 - Second St. from Pontchartrain Blvd to New Orleans Public Highway shall hereafter be known as Florida Ave.

14656-C.C.S.-11/30/1937 - An ord. whereby the City of New Orleana acquired the whole of original Lot No. 5, in Square No. 881 (now 396) and used same in widening and opening Canal Blvd.

FLORIDA AVENUE CODE 3200

An Ordinance authorizing the exchange and transfer of a a servitude on a portion of Flordia Ave. Right - of - Way near France Road, designated as Tracts C & D in the Third Municipal District.

FLORIDA LANE (NORTH)

(Ord. 15,922-CCS)

2-17-44

OPENED OR WIDENED

An ordinance authorizing the opening or widening of a new street (to be designated as North Florida St.)

FLORIDA ST.


7742-C.C.S.-2/19/1924 - From Gentilly Ave. to Vignaud changed to Ponce de Leon

811 C. C. S. Oct. 13, 1913

between St. Roch Ave. and Lafayette Avenue.

Providing for removal of obstructions by the N. O. Terminal Co. on the north side of Florida walk,

to re enact An Ordinance to authorize the dedication and acceptance of (Florita Court) One Foot Strip and a cul de sac area all within the limits of the subdivision in the third municipal district known as FLORITA INDUSTRIAL PARK



Read Road in the Lakratt Tract

A certain portion of ground West off Restgate Road to

10/21/71

Repealed by M.C. 5. 4725 11/19/71 SEE: M.C. S. 4726 11/19/71

4710 MCS

FLOUNDER STREET CODE 3219

15105-C.S.-3/10/1899 - That strip of land 40' in width extending from the river to St. Charles Ave. to be known as Flower Ave. (near Audubon Park)

FLOWERDALE COURT

Park Row

7742-C.C.S.- 2/19/1924 - From Carrollton Ave. to end shall be known as Flowerdale Court

8412-C.C.S.-4/29/1925 - Foch Road, from Dwyer Road to Morrison Road, shall hereafter be known as Athens Road.

FOCH ROAD CODE 3240

FOCH STREET 4343 M C S 7/2/70 Sale of Portion of Foch Street

FOLIAGE PARK CODE 3248

FOLIAGE PARK (Ord. 15,093-CCS) 6-21-40

See Lake Vista Subdivision Docket 1940 Foliage Park.

FONTAINEBLEAU DRIVE

tion with Baldwin, and Baldwin from its juncture with James to Audubon Blvd., to be called Fontainebleau Drive 9033-C.C.S.-3/31/1926 - Removal of a drugstore & apartment house for the purpose of wideming James (Fontainebleau Drive.) 9623-C.C.S.-2/25/1927 - Amending Ord. 9033-C.C.S. 9976-C.C.S.-9/7/1927 - Amending Ord. 9033 & 9623 C.C.S. 11865-C.C.S.-12/3/1929 - Purchase of a lot of ground for the purpose of opening James and Baldwin Sts. (Fontainebleau drive) from So. Broad to Audubon Blvd. 12771-C.C.S.-12/24/1930 - Exchange of property not required for public purposes at Fontainebleau Drive & Audubon Blvd. for certain property on State St. Drive Ext.

7742-C.C.S.-2/19/1924 - James St., from Broad to its junc

FONTAINBLEAU DRIVE CODE 3254

AN ORDINANCE authorizing the sale at public auction of two parcels of ground being two 6 foot crosswalks in Square 130, Bocage Subdivision, situated in the Fifth Municipal District of the City of New Orleans no longer needed for public use.

"AN ORDINANCE AUTHORIZING THE SALE AT PUBLIC AUCTION OF TWELVE PARCELS OF GROUND BEING 3/4 FOOT CROSSWALKS IN Square 20, 26 and 27 Holiday Park Subdivision, and in Squares 21 and 20, Plantation Estates Subdivision, situated in the Fifth Municipal District of the City of New Orleans, no longer needed for public use."

FORD PLACE

8412-6.C.S.-4/29/1925 - Ford Place from Tupelo St. to St. Maurice Ave. shall hereafter be known as Todd St.

FORD STREET CODE 3260

Fordham Court 3886 MCS 8/1/68

Bedication of: West off Huntington Park Drive.

FOREIGNERS SQUARE

15,028 C.C.S. 3/12/1940 Declaring never to have dedicated that portion of ground designated as part of Foreigners Square in the area bounded by Edinburgh, Dublin and Bruxelles Streets and Paris Avenue.

FOREST DRIVE	9050 MCS	02/21/83
AN ORDINANO	CE to authorize the d	edication
and acceptance of 3267_)	of (1) FOREST DRIVE (Code No.

ASSESS MANY IN THE RESIDENCE OF THE RESI

FOREST PARK LANE	9050 MCS	02/21/83
AN ORDINANCE t	to authorize th	e dedication
and acceptance of	(2) FOREST PARK	LANE (Code No
3270)	ATTENDED OF COMMENT OF STREET	
		.,

FOREST GLEN ROAD 4396 MCS 10/9/70 Dedication of FOREST GLEN Road in the Community Unit Plan of La Kratt Tract from Morrison Road

FOREST LAWN DRIVE CODE 3265

FOREST PARK LANE 9138 MCS 05/03/83 See Ordinance

AN ORDINANCE to authorize the dedication

9839 MCS

05/25/84

and acceptance of Forest Park Lane (Code No.3270

FOREST PARK LANE

RSHEY ST

Book of Carrollton 7/19/1854 - 12/26/1860 Naming of Streets

FORSHEY STREET

CODE 3271

LL ST

10411-C.S.-3/12/1895 - Opening of-from St. Claude to Claiborne

rmm og regerenger so to terrese

e market and a second a second and a second

FORSTALL STREET 8670 MCS 07/06/82 SEE ORDINANCE

FORSTALL STREET CODE 3279

7742-C.C.S.-2/19/1924 - From Taylor Ave. to Lake Pontchartrain Now Pere Roquette St.

FORTIER ST.

7742-C.C.S.-2/19/1924 - From Taylor Ave. to Lake Pontchartrain formerly Dumaine St.

Refer & Refére Service Torp

St. still called Fortin St.

Shall be known as (Davey St.) from Marigny Canal to Pelopidas. From Gentilly Blvd. to Mystery

8246 N.C.S. 11/29/1911

FORTIN ST.

FORTIN STREET CODE 3291

FORT PIKE CODE 3295

7237 MCS

FORTRESS

ROAD

07/23/79

AN ORDINANCE to authorize the dedication and acceptance of Fortress Road

4858 M.C.S.

PROPOSED FORUM Boulevard

6/5/72

An Ordinance to authoriz the dedication and acceptance of (1)PROPOSED FORUM Blvd. from MORRISON ROAD to Curran Road.

1383 C.S. 8/17/1885 - Foubourg St/ to be fixed at a width of 40° and surplus ground to be distributed per sq. and lot in the sqs. between Perrier, Prytania, Amelia & Constantinople and Pitt. Prytania. Amelia & Constantinople.

9034 C.C.S. Accepting land for use in makeing a city st.

9209 U.C.S. (Amends # 9034 U.C.S. 9204 C.S. Public Belt Hailroad to run along Bayou St. John from nospital St. to

crossing at Pleasant St.

9034 C.C.S. 3/31/26 On the East Bank of Bayou St. John 9204 C.C.S. 7/14/26 On the East Bank of Bayou St. John

- 395 C.C. 11/20/1852 Changing name to Constance St.
- 9411 C.S. 7/3/1894 Changing name of Foucher St. commencing a Poydras St. to Constance St.

2621 N.C.S. 9/8/1904 - Closing between Tchoupitoulas & Water

AN ORDINANCE to designate an area fronting on Foucher Street, alongside of Lot A and part of Lot 7, Square 220, 6th Municipal District where angle parking shall be permitted.

Street & Square 462 Sixth Municipal District is no longer needed for public use as orginial destined.

FOUCHER STREET CODE 3297

(ORD. 1868 183**8**) FOURCHER

Refer to Public Service my, 18-8

AN ORDINANCE to authorize the dedication and acceptance of FOUNDERS COURT (Code No.

8878 MCS

FOUNDERS COURT

3301)

11/05/82

(Carrollton St.)

9411 C.S. 7/3/1894 - Changing name of St.

to Oleander St.

FOURTEENTH STREET CODE 3305

C.C.S. 4/29/1925 - Fourteenth St. from the Parish Line to Fourth Ave. shall hereafter be known as Oregon St.

FOURTEENTH STREET 12/16/65 3214 MCS Cancellation of common law dedication iin Elmwood Sub. Webb 4/23/2145/23 Headil 1/9/2 V

8412 C.C.S. 4/29/1925 - Fourth Ave. from Fifth St. to J. J. Manson Line shall hereafter be known as Hudson St.

FOURTH AVENUE OR MOUNT OLIVET

(Ord. No. 15,680 dated 12/1/42)

An ordinance to abandon, commencing at its western intersection with Grand Avenue and ending at tis juncture with the London Avenue Canal.

See Gentilly Park Subdivision.

FOURTH

Street renaming

MCS 1794 7/22/59

to Sunflower

FOURTH STREET (ALGIERS)

8412 C.C.S. 4/29/1925 Fourth St. from Wright St. to Victory Drive shall hereafter be known as Dakota Street.

FOURTH AVENUE 3214 MCS Cancellation of common Law Dedication in

12/16/65

Elmwood Sub.

FOURTH STREET CODE 3310

ORD. 18,264 1/25/52

Closing of, from S. Prieur to S. Roman

For ordinance see "St. voiding folder "So. Roman and Fourth Sts." Docket 6-51

395 C.C. 11/20/1852 - Changing name to North and South Gayoso St.

8412 C.C.S. 4/29/1915 - Fourth St. from Pontchartrain Blvd. to N. O. Public Highway shall hereafter be k nown as Bakewell St. Herdie 1/9/21

9411 C.S. 7/3/1894 - Changing name of St. between Lowerline and Protection Levee to Oak St.

Book of Carrollton 7/6/1853
Enquire for the opening of rourth St.

FOY ST.

Street Voiding

From the East line of the Industrial Canal Reservation as constituted in Ord. # 5098 CCS, 5/21/18, To west line of the Ursulines Tract, or the center of Lot 17.

07/06/82 8670 MCS FOY STREET SEE ORDINANCE

Refer to Public Service my 12-11 - E-12

An Ordi	inance to	authorize	the	dedica	tion &	acceptance	e of
PROPOSED	FOXCROFT	DRIVE not	h off	LAKE	FOREST	BOULEVARD	to
proposed	WINCHEST	ER PARK DR	IVE;				

5123 MCS

3/23/73

PROPOSED FOXCROFT DRIVE

CE (CRD. 12912, 12617)

Refer to Parthe Service mojo 19-14

7847 MCS

FRANCE ROAD PKWY

11/06/80

and acceptance of FRANCE ROAD PARKWAY required for public purposes, to be dedicated for street purposes, in the Third Municipal District.

FRANCE ROAD CODE 3332

FRANCESCO ROAD CODE 3335

FRANCESCO ROAD MCS 3038 3/5/65 Dedication of in Venetian Isles

FRANCIS DRIVE

STREET DEDICATION

Francis Subdivision

MCS. 1565 1/21/59

FRANCIS STREET CODE 3339

SEE ORDINANCE FOR EXPLANATION

10588 MCS

06/27/85

FRANCISCO VERRETT DRIVE

FRANKFORT STREET MCS 2156 3/16/61

Street Voiding:
Bounded By: Elysian Fields Ave., Marigny St.,
Mandeville St., Spain St., St.
Roch Ave.,

FRANKFORT

Refer de Public Service mgo B-13

FRANKLIN ARCADE CODE 3352

7742-C.C.S. 2/19/1924 - From Canal to Loyola Univ.

5706 O.S. 7/20/1861 Open to a width of 128 from
Foubourg Line to St. Andrew.
537 A.S. 11/17/1870 - Opening of From Jackson to
Philip.
395 C.C. 11/20/1852 - Changing of name of St. Peter

and menton to S. Franklin St.
9411 C.S. 7/3/1894 - Changing name of Franklin and
St. David St. to S. Franklin St. between
Felicity moad and Lower Foucher Line.

to Conti to be known as CROWN ST. From Cana

- 14481 c.S. 8/3/1898 pe it enacted by the Council that the City Attorney be and he is hereby instructed to take the necessary proceeding to have expropriated all property necessary to widen granklin St. between Philip &
- Jackson St.

 14585 C.S. 9/7/1898 That the comptraller be and he is hereby authorized to warrent and the treasurer to pay to the swners of property in the square bounded by Franklin, Saratoga Jackson & Phillip St. for the widening of Franklin St. from Jackson to Phillip.
 - 14771 c.S. 11/4/1898 That ordinance No. 14625 C.S. be amended as follows the word ren thereof be Thirty

- 2301 C.C.S. 4/7/1915 Prepare plans for opening of from Florida Walk to numenity St.
- 6201 U.C.S. 5/5/1921 Amending ordinance opening of from Florda walk to Humanity St.

 8352 N.C.S. 1/31/1912 Opening of From Florida
- Walk to Gentilly Ave.

 5812 N.C.S 4/28/1909 Width of st. and neutral ground from Roman St. to the Continuation of said Ave. Street width 31' Neutral Ground 65' 10" 7'"

 149/5,-88 -6-15-1939

FRANKLIN AVENUE (Ord. No. 18,185 C.C.S. 9/14/51)

Dedication of - from Southline Drive to Lakeshore Drive.

FRANKLIN AVENUE (Ord. No. 18,415 C.C.S. 9/26/52) (Wideming of)

Dedicate to public use as streets certain portions of found in Square 1916 of the Third Municipal District of the City of New Orleans, said square being bounded by Franklin Avenue, Abundance, Painters and Greasure streets.

An ordinance granting permission to Dupuy Storage and forwarding Coroporation to construct, maintain and operate loading platform on lower sidewalk area, between Decatur and Chartres.

FRANKLIN AVENUE 1215 MCS 10/31/57

An ordinance to rename as FRANKLIN AVEUNE that portion of Almonaster Ave. extending from N. Roman St. To the Mississippi River.

FRANKLIN AVENUE

(Ord. No. 17695 dated 4/29/49)

In order to fulfill its obligation under Ord. No. 17,557, ordinance No. 17605 was passed 4/29/49 to authorize the dedication of certain portions of Franklin Avenue so that the American Radiator & Standard Sanitary Corporation desires to formally dedicate for street and/or highway purposes certain portions of Franklin Avenue.

FRANKLIN COURT

CODE 3360

Changed to Hickman Avenue between Hayne Blvd and Morrison Road

FREDERICK DRIVE CODE 3371

9411 C.S. 7/3/1894 - Changing name of Genois to Freeman St.

FREMONT (ORD. 5162)

Référ to Rubble Server Tryp. C-8.

FRENCH STREET CODE 3387

FRENCH MARKET PLACE CODE 3393

PRENCH MARKET PLACE.

14427 CCS Aug. 7, 1936 Gallatin Street for its

Street.

entire length shall hereafter be known as French Market

- 7290 C.S. 3/9/1893 Prepare specifications for the opening of From Gentilly Road to the Lake End.
- 7911 C.S. 8/1/1893 Accept bid from F. H. McGuinn for the opening of-from Gentilly Road to the Lake. 7551 C.S. 5/11/1893 - Advertise for 10 days sealed
- proposals for the opening of from Gentilly Road to the Lake Eng.
- 9652 C.C.S. 3/22/1927 An. Ord. exchanging certain sts. for others which are no longer needed for public use, within the victor & Prevost Inc. Tract-such as Frenchman from the real line

RENCHMEN STREET CODE 3399

- 973 N.C.S. 12/6/1901 Widened between Joseph & lower Bloomingdale.
- of Audubon Place.
 7556 C.C.S. 10/19/1923 Widening from Napoleon
- to the upper Foucher Line.

 7742 C.C.S. 2/19/1924 From Broadway to Leake Ave.
- formerly Elm St.
 1935 N.C.S. Authorizing borrowing of money to
 pay for exappropriated property.
- 395 C.C. 11/20/1852 Changing name of Pine and Jacobs Sts. to Freret St.

Street Closing:

An ordinance authorizing the sale at public auction of Freret St. Area bounded by Cyruss St., Sq. 361, Julia St. and Sq. 378, 1st Dist. no longer needed for public purposes.

2419 0 0 8 4/05/2005 7 1 1 2

8412 C.C.S. 4/25/1925 Freret Place from Joseph St. to Octavia St. shall hereafter be known as Hurst St. FREY PLACE - #62 - 6/24/54

Authorizing the dedication for street purposes. N. O. R. R. Terminal Board-Grillot Tract. Third Municipal District.

FRY PLACE (Ord. 16,565-CCS) 7-26-46

An ordinance to authorize the opening and dedication of Frey Place. The subdivision known as the Florida Gardens. See ordinance 16.365

5481 M. C. S

7/29/74

An Ordinance to authorize the dedication and acceptance, for the proposed widening of South Front Street of Parcel NORC-6 as shown in a plan of re-subd. of Coleman E. Kuhn, C. E. dated April 30, 1974

2339 A.S. 10/1/1873 - Front St. from Canal St.

north to be North Front St., and south of
Canal St. to be called South Front St.

6193 A.S. 11/18/1879 - Extension of Front St.

15,080 C.S. 3/1/1899 - Widening of Front St. between Upperline and Valmont to 110°.

1354 O.S. 3/10/1846 - Form 100° street in Front of Fulton. 75° in width being Front St.

FRONT NORTH STREET CODE 3435

FRONT, SOUTH STREET CODE 3437

FULLER STREET (ALCIERS)

C.S. 9411 7/3/1894 Changing name of Penn to

Fuller Street.

1354 O.S. 3/10/1846 Laying out St. commencing at Canal St., 100 feet from New Levee St.,

and extending to Triangle St. width 45 ft.

C.C. 395 11/20/1852 Changing name of that portion

Thomas Street.

City of Lafayette 12/4/1845 Bellegarde St. shall be called Fulton St.

lying between Felicity and Toledano Streets to St.

District no longer needed for public purposes

FULTON STREET

and/or private purposes.

10,153 MCS

11/13/84

AN ORDINANCE authorizing the sale at public auction of that portion of Fulton St. (Code No.3448 between square 11 and 23, bounded by South Front Street, Howard Avenue, South Peters Street and

South Diamond Street, in the First Municipal Disa

trict. no longer needed for public purposes.

FULTON STREET

8070 MCS

04/07/81

FULTON STREET CODE 3448 Vicinity of No, O. Business Distric t

FULTON STREET CODE 3449 Ficinity of N. O. East

FULTON WALK (Now Howard Ave.)

C.C. 395 11/20/1852 Changing name of street to

Delord St.

FUSCHIA LANE (Ord. 15,093-CCS) 6-21-40 See Lake Vista Subdivision Docket 1940

See Lake Vista Subdivision Docket 1940
Fuschia Lane

1508 N.S. 7/28/1869 Resolved that the property of Mr. T. Smith Sell for (\$1200) for the purpose of widening of Franklin Street.

2339 A.S. 10/1/1873 Franklin St. South of Canal St. shall be South Franklin Street.

Michily

9411 C.S. 7/3/1894 - Changing name of St. to Nunez St.

7742 C.C.S. 2/19/1924 From Canal to Conti shall be known as Crozat Street.

9411 C.S. 7/3/1894 That the 15th St. West of the River extending from Canal to Carondelet Walk shall be known as N. Franklin St.

1615 N.C.S. 2/10/1903 Closing of Franklin St. between Squares 119-132.

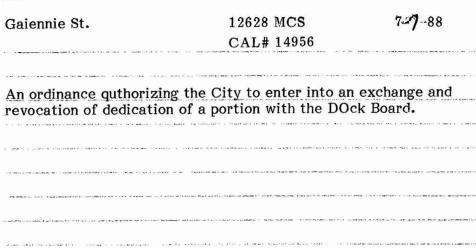
2339 A.S. 10/1/1873 Franklin St. north of Canal St. shall be North Franklin Street.

CODE 3456

GABRIEL STREET

GABRIEL STREET DRIVE

GABRIEL DRIVE (portion) MCS 1335 5/1/58 Street Dedication Evangeline Oaks, Sec. B.



to Gaiennie St.

C.C. 395 11/20/1852 Changing name of Bartholomew St.

GAIENNIE STREET CODE 3465

GAINES STREET CODE 3471

GALAHAD DRIVE CODE 3479

Wedication of in Castle Manor Sub.

GALATAS DRIVE MCS 3162 8/23/65 Dedication of-From the Eastern Property line

Dedication of-From the Eastern Property line of Grove 26

GALLATIN STREET (Ord. 17,600-CCS) 4-14-49

An ordinance to authorize the opening and dedication of Gallatin St. The said Gallatin St consists of a strip of ground commencing at a point where the north property line of Gallatin St. intersects the west property line of the Behrman Heights Subdivision. See ordinance 17.600

AN ORDINANCE to authorize an Act of Dedication of Portions of Gallatin Street (Code

GALLATIN STREET

3487)

8351 MCS

10/27/81

An Ordinance to amend Section 3 of Ordinance 5054

5381 MCS

3/13/74

Gallatin St.

MCS entitled "An Ordinance" authorizing the exchange and transfer of portions of GALLATIN ST. Fifth municipal district no longer needed for public Use

GALLATIN STREET CODE 3487

Street Medication - Rkver Oaks Subd.

GALLATIN STREET

14,427 C.C.S. 8/7/1936 Gallatin St. for its en-

tire length changed to French Market Place.

8412 C.C.S. 4/29/1925 Gallatin St. from Ode on St.

to London St. shall hereafter be known as Erie St.; from parish line to Hero Blvd. shall hereafter be known as Erie Street.

(ALGIERS)

(Ord. 17,728 #CCS)

Authorizing the opening and dedication of from Parker Tract to Huntlee Drive.

An ordinance to authorize the dedication of Gallatin Street from Kabel Drive in an easterly direction for a distance of 141.22'.

DAK RIDGE PARK

GALLATIN STREET - Ord. #18,661 - 12/18/53

An ordinance to dedicate Gallatin from Kabel Drive to the

An ordinance to dedicate Gallatin from Kabel Drive to the dividing line between Lots Nos. 20 and 21 in Oak Ridge Park Subdivision.

11/12/58 MCS. 1521 St. Dedication Hyman Place Sub.

GALLATIN

GALLATIN STREET (East of River Oaks Drive) - #164 MCS 9/30/54

An ordinance to authorize the dedication and acceptance of. River Oaks Subdivision.

GALLATIN STREET (west of River Oaks Drive) #164 MCS 9/30/54

An ordinance to authorize the dedication and acceptance of, River Oaks Subdivision.

GAINES STREET

C.S.9411 7/3/1894 Changing name of street to Germain Street.

GALLIER DRIVE formerly LUCIA STREET

(ORD. 18,133) (ORD. 17,979-CCS)

Gentilly Woods Subdivision

GALLIER STREET

7742 C.C.S. 2/19/1924 from Chartres to Louisville and Nashville yards to be known as Gallier St., formerly Elmira Street.

GALLIER STREET CODE 3494

GALLIER STREET - MCS #64, 6/24/54

An ordinance revoking the dedication of all that portion measuring 49.02 in width from the North side of Florida Ave. to the South line of the St. Geme Plantation.

GALLINGHOUSE

MCS. 1546 12/23/58

Street Dedication

Plantation Estates Sub.

13706 C.C.S. 5/20/1932 authorizing the purchase of property for the widening of Galvez St. from St. Bernard Avenue to Aubry Street.

1153 C.C. Closing of ? 7/29/1853

N.C.S. 8264 11/29/1911 Changing to Galvez St. from Genius or Grant St.

14673 C.C.S. 12/16/1937 (See Sq. 1049)

(Over)

An ordinance accepting the extension of No. Galvez St. The said No. Galvez St. across the Holy Cross Tract, extending from its western, or upper boundary line to its eastern, or upper boundary line, including those portions of said streets which will be incorportated into the widening of Reynes St. See ordinance 15,821.

NORTH GALVEZ STREET (Ord. No. 18,259 1/18/52 CCS)

An ordinance to authorize the acceptance and dedication of that portion of North Galvez Street east of Japonica Street in the Third Municipal District of the City of New Orleans.

GALVEZ, NORTH STREET CODE 3512

GALVEZ. SOUTH

- 809 N.C.S. 8/9/1901 Be it ordained by the council that the strip of ground situated between the two existing roadways on Galvez shall be known as Galvez Ave. Park from Julia St. to Toulouse St.
- 14428 C.S. 7/6/1898 Directing the Comptroller to advertise for bids for ten days for the opening of Galvez St. from the Galvez Bridge over New Basin Canal to Washington Ave.
- 7742 C.C.S. 2/19/1924 S. Galvez to State St. Drive to be Galvez South, formerly Hodge Street. (Over)

GALVEZ, SOUTH STREET CODE 3514

8412 C.C.S. 4/29/1925 Twelfth Avenue from Tenth St

to J.J. Manson Line shall hereafter be known as Ganges

CAL# 13,939 An ordinance to Authorize certain Servitudes

Gannon Canal

11752 MCS 4/27/87

and Bridge Agreements Between City, STB and Lake Forest Inc.

CODE 3522

GANNON ROAD

Avenue to Gannon Road.

C.C.S. 14285 7/30/1935 Changing name of Quitman A

Refer to Public Sinice mys. F-7

GARDEN LANE

CODE 3527

GARDEN LANE

GARDEN OAKS DRIVE CODE 3529 ALGIERS-Base 31

ALGIERS-Base 31

GARDENA DRIVE CODE 3530

An ordinance to authorize the opening and dedication of Gardena Drive. That certain steet designated as Gardena Drive commencing at a distance of 1134' from and north of Mirabeau Ave. amd measuring 50' in width and being parallel thereto and extending in a Easterly direction from Cartier Ave. to Paris Ave. a distance of 1417.92' See ordinance 17504

GARDENA DRIVE (ORD.18,144-CCS) 7/20/51 Docket No. 102-50

An ordinance to authorize the dedication & open -ing of portions of Gardena Dr. The said Gardena Dr. from the intersection of the south property line of Fillmore Ave. & the west property line of Cartier Ave. thence. in a southerly direction and along the west property line of Cartier Ave a distance of 247' to the point of beginning: See ordinance 18.144)

GARDENIA LANE (Ord. 15,093-CCS) 6-21-40

See Lake Vista Subdivision Docket 1940 Gardenia Lane

The state of the s

7742 C.C.S. 2/19/1924 From Audubon Park to Leake Avenue changed from Ann St.

C.S. 9411 7/3/1894 Changing name of Boudousquie and Jeannette St. to Garfield St.

An Ordinance authorizing the sale at public auction of a portion of ground designated as part of GARFIELD STREET bounded by Square 50, Audubon Park, Square 49 and WALNUT St.

Sixth Municipal Dist. no longer needed for public use.

GARFIELD STREET CODE 3537

Garfield MCS 1794 7/22/59 Street Renaming to Amanda

GARNET STREET

CODE 3545

1781 C.S. 5/21/1886 From Claiborne St., back to cemeteries, be hereafter known as Cleveland St.

D.C. 395 11/20/1852 Changing name of Jackson St. to Gasquet St.

8264 N.C.S. 11/29/1911 Changing name to Cleveland. 706 C.C. 3/18/1853) relative to digging ditches. 936 C.C. 6/18/1853)

C.S. 9411 7/3/1894 Changing name of Gasquet St.

to Vincent St.

GASTAUER DRIVE MCS 1557 12/30/58

Street Dedication - Castle Manor Extension Subd

Tastauer Drive mc 8.2309 Sub. 10/26/6/ name Change Castle Manor East - Gastower Dr. to.

GAYARRE ST.

7742 6.C.S. 2/19/1924 - From Taylor ave. to Lake Pontchartrain, now, formerly Murat St.

GAWAIN DRIVE CODE 3554

GAWAIN DRIVE MCS. 1198 10/15/57 Street Dedication Panzeca Sub.

- 9410 C.C.S. 11/26/1926 Widening of Gayoso st St. Philip St.
- 7742 C.C.S. 2/19/1924 From Dugue Tract to Henry St. (Castiglione St.) changed to Romalus.
- 395 C.C. 11/20/1852 Changing name from Fourth St.
- 2339 A.S. 10/1/1873 North of Canal St. shall be North Gayoso Street.

GAYOSO, NORTH STREET CODE 3563

395 C.C. 11/20/1852 - Changing name from Fourth St. 9411 C.S. 7/3/1894 - Changing name of Gayoso St. between Walnut and Lowerline To Gen. Lee.

2339 A.S. 10/1/1873 South of Canal St. shall be South Gayoso Street.

An ordinance to authorize the transfer to the IC RR co. certain portions of So. Gayoso, which are no longer required for street purposes.

CAL# 14,389 An ordinance repealing 9440 MCS and cancelling

S. Gayoso/Palmetto 12212 MCS 12-23-87

swith track priviledge at intersection on S.

Gayoso and Palmetto Streets. Granted to St.

Bernard Lumber Co. Inc.

GEM STREET CODE 3577

GENERAL DE GAULLE DRIVE MCS 1907

Street Renaming

Victory Drive to Gen. DeGaulle Drive.
)previously considered by C.P.C.)

a triangular portion of ground bounded by General DeGaulle Drive, Heliday Drive, and Algiers Parkway fifth (5) Municipal District no longer needed for public use

District no longer needed for public use

GEN DE GAULLE DRIVE CODE 3584

GEN. DeGAULLE DRIVE MCS 2397 3/29/62

STREET DEDICATION- River Oaks Estates Extension

£

Subd.

DeGAULLE DRIVE SERVICE ROAD MCS 2390

3/15/62

Street Dedication - Aurora Gardens West Section 2A

GENERAL EARLY DRIVE formerly LOUISE STREET

(ORD. 18,133) (ORD. 17,979-CCS)

Gentilly Woods Subdivision

GEN. EARLY DRIVE CODE 3596

GENERAL DIAZ

7742 C.C.S. 2/19/1924 - From Taylor Ave. to Lake Pontchartrain now. - formerly St. Louis St.

GEN. DIAZ STREET 15,444 CCS 11/12/41
Changed from St. Louis St. from Rosedale Drive

to La Moyne St. and Sames Place from La Moyne to Florida Ave.

GENERAL DRIVE

Refer to Pathie Service Trop. 20-14

GENERAL HAIG

7742 C.C.S. 2/19/1924 - From Taylor Ave. to Lake pontchartrain was St. Peter.

- 7742 C.C.S. 2/19/1924 Change to Perrier from Audubon Park to Leake Ave.
- 9411 C.S. 7/3/1894 Changing name of Oliver to General Hood.

GENERAL LEE

9411 C.S. 7/3/1894 Changing name of Gayoso St. Between walnut and Lowerline to Gen. Lee.

N.C.S. 8264 11/29/1911 From Lowerline to Audubon Blvd. to be known as General Lee.

C.C.S. 7742 Changing name to Panola St. 2/19/1924

- 2664 N.C.S. 9/30/1904 Changing the name of Patterson.
- St. in Algiers to Gen. Neyers ave.
- 5831 N.C.S. 5/5/1909 Repealing ordinance No. 2664 NCS
- 9/30/1904.
- 14,821 c.C.S. 12/10/1938 Widening of Gen. Meyer St. through Aurora Gardens.

1

9688 MCS

02/09/84

GENERAL MEYER AVE

Costa Tract . etc.,

cel of ground in Square 1, Lot 2, LaCoste Tract acquired by the City of New Orleans for the widening of Gen. Meyer Avenue and no longer needed for public use to the Succession of Cecelia Ber-

for public use to the Succession of Cecelia Berry, wife of John C. Riley in exchange for one triangular parcel of ground in Sq. 1Pt.Lot 2, La-

MEYER AVENUE

GENERAL

4576 MCS

est of public necessity and convenience and whichpieces and portions of ground shall be dedicated to the public use as public streets or portions of streets

C.S. 9411 7/3/1894 Changing name of Jackson St. between kiver and New Canal (Pontchartrain blvd) to General Ogden.

1333 N.C.S. 7/30/1902 - Opening of portion needed by S. & W.B. for construction work.

GENERAL OGDEN STREET MCS 2188 5/4/61

Street Voiding

An ordinance authorizing the sale at public auction of a portion of Gen. Ogden St., bounded by Airline Hwy., Sq. 610, Dixon St., and Sq. 611, 7th Dist. no longer needed for public purposes.

opening of a new street.

5070 C.C.S. 5/8/1918 From the river to the rear of

ingdale lower line, formerly noffman St.

used in the opening of a new street.

the city. Formerly perlin St.

7742 C.C.S. 2/19/1924 From Gen. Pershing St. to Bloom

8789 C.C.S. 12/5/1925 Closing parts of for the

9063 C.C.S. Closing of intersection with Joseph St.

11143 C.C.S. Closing portions of Gen. Pershing to be

GEN PERSHING STREET CODE 3625

GENERAL SCOTT STREET

Book of Carrollton (Name of Streets) 12/26/1860

C.C.S. 7742 2/19/1924 Changing name to Alvin Callender between Esther and Leake Avenue.

- 1454 N.C.S. 11/13/1902 Providing for the opening of street from Magnolia to S. Claiborne.
- 1665 N.C.S. 3/13/1903 Amending Ordinance 1454 N.C.S.
- 1740 N.C.S. 4/11/1903 an ordinance providing for the opening of Gen. raylor St. and providing for the payment of \$500.00.
- C.C.S. 7742 2/19/1924 From Broad to Mc. Donogh changed from Elk St.; from Elk to lower Bloomingdale Line, formerly McDonogh

ORDINANCE 16083-CCS Oct. 10, 1944

GENERAL TAYLOR (opening) AN ORDINANCE authorizing the purchase by the City of New Orleans from Arthur Samuels

of certain property in Square 150 bounded by McDonogh-Panama-Hoffman-and Calhoun Streets and Bloomingdale Line for public use for opening GENERAL TAYLOR STREET into APRICOT

GEN. TAYLOR ST.

ORD. 17.578

Changing the name of portions of Apricot and Gen. Taylor Sts., between So. Carrollton Ave. and So. Broad Ave. to Walmsley Ave.

GENERAL TAYLOR (Ord. 16,083-CCS)

OPENING 10-10-44

An ordinance authorizing the purchase by the City of New Orleans from Arthur Samuels of certain property in Square 150, in the 6th Municipal District of the city bounded by McDonogh, Panama, Hoffman and Calhoun Streets and Bloomingdale Line for public use for OPENING General Taylor Street into Apricot Street

GEN. TAYLOR STREET CODE 3633

C.C.S. 14285 7/30/1935 Closing street thru Groves 31 and 42 (Sec.10) in the N.O. Lake Shore Land Co. Tract in the 9th Ward, 3rd Dist.

2827 A.S. 11/4/1874 - An ordinance providing for Genius to be opened thru certain lots in

Suburb Gueno.

9411 C.S. 7/3/1894 - Changing name of street

9411 C.S. 7/3/1894 - Changing name of street to Grant St. 1153 C.C. 7/29/1853 - Opening of. 8264 N.C.S. 11/29/1911 - Shall be known as N. Galvez.

GENOA STREET MCS 3038 3/5/65 Dedication of in Venetian Isles

14285 C.C.S. 7/30/1935 Closing street thru Groves 32, 41, 68 (Sec. 10) in the N.O. Lake Shore Land Co. Tract in the 9th Ward. 3rd Dist.

7274 MCS

8/31/79

GENOA

STREET

AN ORDINANCE to authorize the dedication and acceptance of Genoa Street

GENOA STREET

CODE 3638

858 C.C. 5/21/1853 Opened from Bienville to Bayou to Bayou St. John.

1615 N.C.S. 2/10/1903 Closing of Genois St. from St. Louis to Bienville St.

2339 A.S. 10/1/1873 - North of Canal st. to be called North Genois St.

GENOIS STREET (LAKEVIEW)

C.S. 9411 7/3/1894 Changing name of street to Freeman Street.

GENOIS, NORTH STREET CODE 3644

C.C. 395 11/20/1852 Changing of name of Lemon St. t to S. Genois.

2339 A.S. 11/1/1873 - South of Canal St. to be

called South Genois St.

GENOIS, SOUTH STREET CODE 3646

- 6559 N.C.S. 6/1/1910 From Grand Route St. John to the first crossing of the L & N. RR change to Gentilly Road.
- 7742 C.C.S. 2/19/1924 From N. White to Grand Route St. John now Bayou Road St.
- 14940 C.C.S. An ordinance accepting form Pontchartrain Realty Co. the dedication of certain streets Ave. Parks and drives bounded by nivernia, Paris, Centilly Aves. and Mirabeau Avenue to 2t. Anthony Avenue.

14529 C.C.S. 1/7/1937 Abundance and Treasure from Gentilly Boulevard to St. Bernard Ave. shall be hereafter known as Gentilly Boulevard.

14912 C.C.S. 6/15/1939

GENTILLY BLVD. CODE 3654

GENTILLY CIRCLE CODE 3655

GENTILLY DRIVEWAY CODE 3656

4029 C.C.S. 12/19/1916 Re-establishing a new road or street at Gentilly Highway and the L N RR crossing.

14702 C.C.S. Proposed right-of-way through Gentilly Route 6 Co. Tract between Michond and Guenon Realty Co. and from L N RR to N.O. Chef Menteur Highway.

14642 C.C.S. 10/29/1937 An. ordinance providing for the sale of property being a portion of lot No.9 Sq. No. 2 Rosedale Sub. said sq. being bounded by Gentilly Lane, Monroe, Columbus and America Streets.

CENTILLY OAKS PLAYGROUND MCS. 1691 7/1/59

Naming - Parks and Playgrounds

Gentily Oaks to Fred Digby Playground

MT. OLIVET CEMETERY

(Ord. No. 15,680 dated 12/1/42)

Abandonment and resubdivision of Mt. Olivet Cemetery located in said original Lots 5 and 6 between Grand Avenue and line 700' north of the south side of Grand Avenue and having a width of 382' 3" l''' measured from the east boundary of said original lot 6.

GENTILLY PARKWAY CODE 3657

GENTILLY PARKWAY SUBDIVISION

9683 C.C.S. 3/29/1927 Accept dedication of law pertaining to the streets, etc. in the Genitlly Pardway Sub-division and health and safety of inhabitants of the city of N.O.

GENTILLY ROAD CODE 3659

6559 N.C.S. 6/1/1910 Gentilly Avenue from Grand Route St. John to first crossing of the L N RR changed to Gentilly Road.

14828 C.C.S. 12/21/1938 An. ordinance authorizing the Mayor to accept a donation from the St. Vincent's Infant Asylum for purpose of widening certain streets one of which is Gentilly Road.

(Algiers)

Fifth St. from Wright St.

8412 C.C.S. 4/29/1925 to Victory Drive shall hereafter be known as Georgia

Street.

Cancellation fo dedication accordint to the Webb Survey dated 4/7/27

GEORGIA STREET CODE 3660